OWNER'S STATEMENT

WENER'S STATEMENT WE HEREBY STATE THAT WE ARE THE OWNERS OF THE LAND INCLUDED WITHIN THE SUBDIVISION SHOWN HEREON; THAT WE ARE THE ONLY PERSONS WHOSE CONSENT IS NECESSARY TO PASS A CLEAR TITLE TO SAID LAND; THAT WE CONSENT TO THE MAKING AND RECORDING OF THIS SUBDIVISION MAP AS SHOWN WITHIN THE DISTINCTIVE BORDERLINE. WE HEREBY DEDICATE TO PUBLIC USE FOR STREET AND PUBLIC UTILITY PURPOSES, LOTS "A", "B", "C" AND "D". AS A CONDITION OF DEDICATION OF LOT "A" (LAKEPOINTE DRIVE), THE OWNERS OF LOTS 1, 27, 34 AND 35 ABUTTING THIS HIGHWAY AND DURING SUCH TIME WILL HAVE NO RIGHTS OF ACCESS EXCEPT THE GENERAL EASEMENT OF TRAVEL; ALSO EXCEPTING ONE TWENTY FOOT ACCESS OPENING FOR LOT 34 AS SHOWN HEREON. ANY CHANGE OF ALIGNMENT OR WIDTH THAT RESULTS IN THE VACATION THEREOF SHALL TERMINATE THIS CONDITION OF ACCESS RIGHTS AS TO THE PART VACATED. WE ALSO DEDICATE TO THE COUNTY OF RIVERSIDE AN EASEMENT FOR FIRE MITIGATION PURPOSES OVER OPEN SPACE LOTS 34 AND 35 AS SHOWN HEREON AND LOT "E", (1) ONE FOOT OPEN SPACE LOTS 34 AND 35 AS SHOWN HEREON AND LOT "E", (1) ONE FOOT BARRIER STRIP, FOR ROAD AND ACCESS CONTROL. WE ALGO HEREOY DEDICATE TO PUBLIC USE THE BEDINAGE EASEMENT, AS SHOWN HEREON, FOR CONSTRUCTION AND MAINTENANCE OF DEAINAGE FACILITIES.

CAL 4189 JOINT VENTURE, A CALIFORNIA GENERAL PARTNERSHIP BY: RIELLY HOMES, A CALIFORNIA LIMITED PARTNERSHIP, A GENERAL PARTNER BY: BRHC CO., INC., A CALIFOBNIA CORPORATION, A GENERAL PARTNER

Lo. Herring JOSEPH L. PERRING WILLIAM L. SERR SECRETARY & CHIEF FINANCIAL OFFICER VICE-PRESIDENT

BY: K/W REALTY GROUP LIMITED, A DELAWARE LIMITED PARTNERSHIP, A GENERAL PARTNER BY: KLINGBEIL DEVELOPMENT COMPANY, A DELAWARE GENERAL PARTNERSHIP A GENERAL PARTNER BY: KLINGBEIL DEVELOPMENT CORPORATION, A DELAWARE CORPORATION

S. Howse, Vice President

BENEFICIARY:

A.W. ASSOCIATES, NO. 2, A CALIFORNIA GENERAL PARTNERSHIP AS BENEFICIARY UNDER THAT CERTAIN DEED OF TRUST RECORDED MAY 26, 1989 AS INSTRUMENT NO. 173621 OF OFFICIAL RECORDS OF RIVERSIDE COUNTY.

THE PACIFIC COMPANY, A CALIFORNIA CORPORATION, MANAGING PARTNER

anor 1 AMADOR GONZALEZ, JR VICE PRESIDENT

NOTE: SEE SHEET 2 FOR ADDITIONAL BENEFICIARY SIGNATURES NOTARY ACKNOWLEDGEMENT

STATE OF CALIFORNIA) SS

COUNTY OF

ON THIS <u>3RD</u> DAY OF <u>OCTOBER</u> , 1989 BEFORE ME, KATHY FALONEY A NOTARY PUBLIC IN AND FOR SAID STATE, PERSONALLY APPEARED WILLIAM L SERR AND JOSEPH L. PERRING, PERSONALLY KNOWN TO ME (OR PROVED TO ME ON THE BASIS OF SATISFACTORY EVIDENCE) TO BE THE PERSONS WHO EXECUTED THE WITHIN INSTRUMENT AS SECRETARY & CHIEF FINANCIAL OFFICER AND VICE-PRESIDENT, RESPECTIVELY OF BRHC CO., INC., A CALIFORNIA CORPORATION. THE CORPORATION THAT EXECUTED THE WITHIN INSTRUMENT, AND KNOWN TO ME TO BE THE PERSONS WHO EXECUTED THE WITHIN INSTRUMENT ON BEHALF OF SAID CORPORATION, SAID CORPORATION BEING A GENERAL PARTNER OF REILLY HOMES, A CALIFORNIA LIMITED PARTNERSHIP, SAID LIMITED PARTNERSHIP BEING A GENERAL PARTNER OF CAL 4189 JOINT VENTURE, A CALIFORNIA GENERAL PARTNERSHIP, THE GENERAL PARTNERSHIP THAT EXECUTED THE WITHIN INSTRU-MENT AND ACKNOWLEDGED TO ME THAT SAID CORPORATION EXECUTED THE SAME AS SAID GENERAL PARTNER AND THAT SAID LIMITED PARTNERSHIP EXECUTED THE SAME AS SAID GENERAL PARTNER AND THAT SAID GENERAL PARTNERSHIP EXECUTED THE SAME.

MY COMMISSION EXPIRES: WITNESS MY HAND AND OFFICIAL SEAL:

"+ aloner PUBLIC IN AND FOR SAID STATE



NOTE: SEE SHEET 2 FOR NOTARY ACKNOWLEDGEMENTS OF TRUSTEE AND BENEFICIARY AND SIGNATURE OMISSIONS.

TRA

BEING A SUBDIVISION OF A PORTION OF PARCEL 3 AND A PORTION OF PARCEL 4 OF PARCEL MAP 17160 AS FILED IN P.M. 103/1 - 5, AND LOT 1 OF TRACT NO. 17215-4 AS FILED IN M.B. 193/1 - 4, RECORDS OF RIVERSIDE COUNTY. ALSO BEING LOCATED IN THE RANCHO EL SOBRANTE DE SAN JANCINTO.

HUNSAKER & ASSOCIATES RIVERSIDE/SAN BERNARDINO, INC. NOVEMBER, 1987

NOTARY ACKNOWLEDGEMENT STATE OF CALIFORNIA)

COUNTY OF Orange SS

ON THIS 10th DAY OF October . 1989, BEFORE ME, Camelia Halstion A NOTARY PUBLIC IN AND FOR SAID STATE PERSONALLY APPEARED Daniel & House AND OF SATISFACTORY EVIDENCE) TO BE THE PERSONS WHO EXECUTED THE WITHIN INSTRUMENT AS <u>VICE President</u> and <u>of</u> OF KLINGBEIL DEVELOPMENT A DELAWARE CORPORATION, THE CORPORATION THAT EXECUTED THE WITHIN INSTRUMENT AND KNOWN TO ME TO BE THE PERSONS WHO EXECUTED THE WITHIN INSTRUMENT ON BEHALF OF SAID CORPORATION, SAID CORPORATION BEING A GENERAL PARTNER OF KLINGBEIL DEVELOPMENT COMPANY, A DELAWARE GENERAL PARTNERSHIP, SAID GENERAL PARTNERSHIP, BEING A GENERAL PARTNER OF K/W REALTY GROUP, A DELAWARE LIMITED PARTNERSHIP, SAID LIMITED PARTNERSHIP BEING A GENERAL PARTNER OF CAL 4189 JOINT VENTURE, A CALIFORNIA GENERAL PARTNERSHIP, THE GENERAL PARTNERSHIP THAT EXECUTED THE WITHIN INSTRUMENT AND ACKNOWLEDGED TO ME THAT SAID CORPORATION EXECUTED THE SAME AS SAID GENERAL PARTNER AND THAT SAID LIMITED PARTNERSHIP FXFCUTED THE PERSONALLY KNOWN TO ME (OR PROVED TO ME ON AND-SAME AS SAID GENERAL PARTNER AND THAT SAID LIMITED PARTNERSHIP EXECUTED THE SAME AS SAID GENERAL PARTNER AND THAT SAID GENERAL PARTNERSHIP EXECUTED THE

SAME .

MY COMMISSION EXPIRES: June 10, 1991 WITNESS MY HAND AND OFFICIAL SEAL: Canelis Habition

NOTARY PUBLIC IN AND FOR SAID STATE

NOTICE OF ELECTION BY LAND DIVIDER TO DEFER PAYMENT OF DRAINAGE FEES

NOTICE IS HEREBY GIVEN THAT THIS PROPERTY IS LOCATED IN THE SOUTHWEST RIVERSIDE AREA DRAINAGE PLAN WHICH WAS ADOPTED BY THE BOARD OF SUPER-VISORS OF THE COUNTY OF RIVERSIDE PURSUANT TO SECTION 10.25 OF ORDIN-ANCE 460 AND SECTION 66483, ET. SEQ. OF THE GOVERNMENT CODE AND SAID PROPERTY IS SUBJECT TO FEES FOR SAID DRAINAGE AREA.

NOTICE IS FURTHER GIVEN THAT, PURSUANT TO SECTION 10.25 OF ORDINANCE 460, THE LAND DIVIDER HAS ELECTED TO DEFER PAYMENT OF THE DRAINAGE FEE TO THE TIME OF ISSUANCE OF A GRADING OR BUILDING PERMIT FOR SAID PARCELS AND THAT THE OWNER OF EACH PARCEL, AT THE TIME OF ISSUANCE OF EITHER A GRADING OR BUILDING PERMIT, SHALL BE REQUIRED TO PAY THE FEE REQUIRED AT THE RATE IN EFFECT AT THE TIME OF ISSUANCE OF THE ACTUAL PERMIT.

TAX COLLECTOR'S CERTIFICATE

I HEREBY CERTIFY THAT ACCORDING TO THE RECORDS OF THIS OFFICE. AS OF THIS DATE, THERE ARE NO LIENS AGAINST THE PROPERTY SHOWN ON THE WITHIN MAP FOR UNPAID STATE, COUNTY, MUNICIPAL, OR LOCAL TAXES OR SPECIAL ASSESSMENTS COLLECTED AS TAXES, EXCEPT TAXES OR SPECIAL ASSESSMENTS COLLECTED AS TAXES NOW A LIEN BUT NOT YET PAYABLE, WHICH ARE ESTIMATED TO BE \$ 110,90000 . This certification excludes any supplemental Tax assessment not yet extended. DATED: <u>April 3</u>

TAX BOND CERTIFICATE

DATED: 1990

COPY

SHEET 1 OF 5 SHEETS

DEPUTY

IN THE UNINCORPORATED TERRITORY OF THE COUNTY OF RIVERSIDE, STATE OF CALIFORNIA NO. 226



R. WAYNE WATTS, COUNTY TAX COLLECTOR

DEPUTY

I HEREBY CERTIFY THAT A BOND IN THE SUM OF \$ <u>400.00</u> HAS BEEN EXECUTED AND FILED WITH THE BOARD OF SUPERVISORS OF THE COUNTY OF RIVERSIDE, CALIFORNIA, CONDITIONED UPON THE PAYMENT OF ALL TAXES STATE, COUNTY, MUNICIPAL, OR LOCAL, AND ALL SPECIAL ASSESSMENTS COLLECTED AS TAXES, WHICH AT THE TIME OF FILING OF THIS MAP WITH THE COUNTY RECORDER ARE A LIEN AGAINST SAID PROPERTY BUT NOT YET PAYABLE AND SAID BOND HAS BEEN DULY APPROVED BY SAID BOARD OF SUPERVISORS.

> GERALD A. MALONEY CLERK OF THE BOARD OF SUPERVISORS

DEPUTY

ВҮ: _____

CASH TAX BOND R. WAYNE WATTS, COUNTY TAX COLLECTOR

DEPUTY

RECORDER'S STATEMENT FILED THIS 23 Rd DAY OF <u>APRIL</u> AT <u>4:00</u> <u>P.M.</u> IN BOOK <u>2/6</u> OF MAPS, AT PAGES <u>72-76</u> AT THE REQUEST OF THE CLERK OF THE BOARD.

NO. 147324 FEE: # 1400


WILLIAM E. CONERLY, COUNTY RECORDER

prita Lagan

SUBDIVISION GUARNATEE: FIRST AMERICAN TITLE INSURANCE CO

SURVEYOR'S STATEMENT

BRUCE F. HUNSAKER, HEREBY STATE THAT I AM A LICENSED LAND SURVEYOR OF THE STATE OF CALIFORNIA AND THAT THIS MAP CONSISTING OF 5 SHEETS CORRECTLY REPRESENTS A SURVEY MADE UNDER MY SUPERVISION DURING NOVEM-BER, 1987; THAT ALL MONUMENTS SHOWN HEREON ACTUALLY EXIST AND THEIR POSITIONS ARE CORRECTLY SHOWN, OR WILL BE IN ACCORDANCE WITH THE TERMS OF THE MONUMENT AGREEMENT FOR THE MAP. THE MONUMENTS WILL BE SUFFI-CIENT TO ENABLE THE SURVEY TO BE RETRACED. THE SURVEY IS TRUE AND COMPLETE AS SHOWN.



COUNTY SURVEYOR'S STATEMENT

THIS MAP CONFORMS WITH THE REQUIREMENTS OF THE SUBDIVISION MAP ACT AND LOCAL ORDINANCES. I HEREBY STATE THAT THIS MAP HAS BEEN EX-AMINED BY ME OR UNDER MY SUPERVISION AND FOUND TO BE SUBSTANTIALLY THE SAME AS IT APPEARED ON THE TENTATIVE MAP OF TRACT NO. 22673 AS FILED, AMENDED, AND APPROVED BY THE BOARD OF SUPERVISORS ON APRIL 26, 1988, THE EXPIRATION DATE BEING ON APRIL 26, 1990, AND THAT I AM SATISFIED THIS MAP IS TECHNICALLY CORRECT.

DATED: April 9. 1990 ma IVAN F. TENNANT LICENSE EXPIRES: No. CE 12103 acting county surveyed Exp. 3-31-93 CIVIE

BOARD OF SUPERVISOR'S STATEMENT

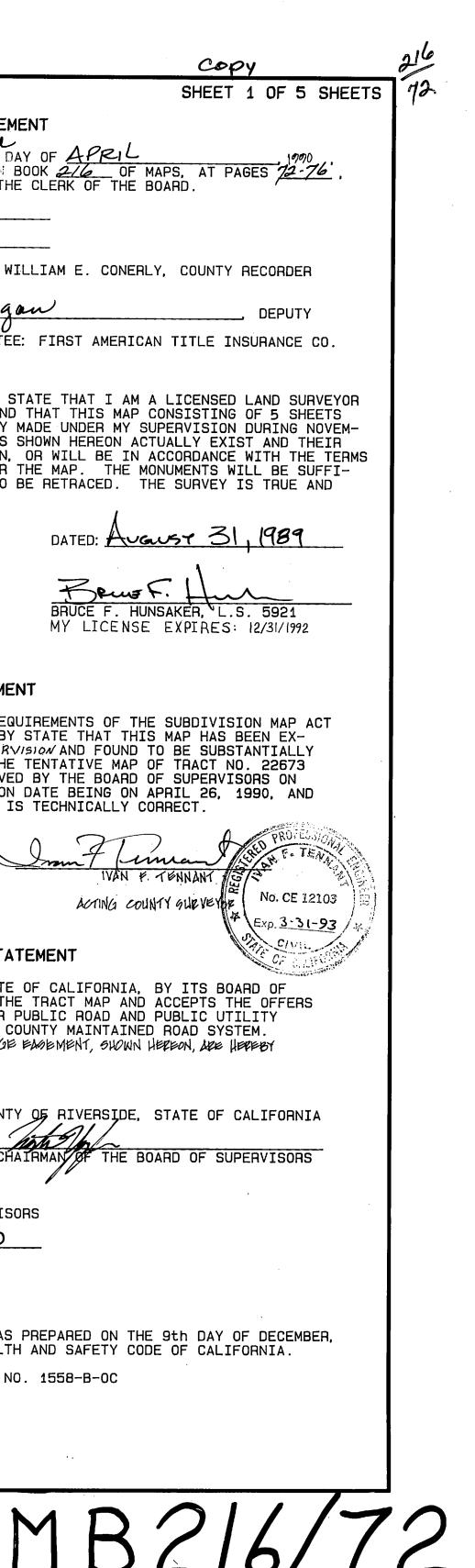
THE COUNTY OF RIVERSIDE, STATE OF CALIFORNIA, BY ITS BOARD OF SUPERVISORS HEREBY APPROVES THE TRACT MAP AND ACCEPTS THE OFFERS OF DEDICATION MADE HEREON FOR PUBLIC ROAD AND PUBLIC UTILITY PURPOSES, AND AS PART OF THE COUNTY MAINTAINED ROAD SYSTEM. THE BLANKET EASEMENT AND BEANAGE EAGEMENT, SHOWN HEREON, ARE HEREBY NOT ACCEPTED.

:1 m Λ DATED: (1990), 1990 COUNTY OF RIVERSIDE, STATE OF CALIFORNIA THE BOARD OF SUPERVISORS ATTEST: GERALD A. MALONEY CLERK OF THE BOARD OF SUPERVISORS

SOILS REPORT

A PRELIMINARY SOILS REPORT WAS PREPARED ON THE 9th DAY OF DECEMBER. 1987, AS REQUIRED BY THE HEALTH AND SAFETY CODE OF CALIFORNIA.

BY: GEOSOILS, INC. REPORT NO. 1558-B-OC



IN THE UNINCORPORATED TERRITORY OF THE COUNTY OF RIVERSIDE. STATE OF CALIFORNIA

BEING A SUBDIVISION OF A PORTION OF PARCEL 3 AND A PORTION OF PARCEL 4 OF PARCEL MAP 17160 AS FILED IN P.M. 103 / 1 - 5, AND LOT 1 OF TRACT NO. 17215-4 AS FILED IN M.B. 193/1-4, RECORDS OF RIVERSIDE COUNTY. ALSO BEING LOCATED IN THE RANCHO EL SOBRANTE DE SAN JANCINTO.

HUNSAKER & ASSOCIATES. INC.

BENEFICIARY:

CITICORP REAL ESTATE, INC., A DELAWARE SUBSIDIARY OF A NATIONAL BANKING ASSOCIATION, BENEFICIARY UNDER THAT CERTAIN DEED OF TRUST RECORDED JULY 14, 1989 AS INSTRUMENT NO. 234952 OF OFFICIAL RECORDS OF RIVERSIDE COUNTY.

BY: 11. BY: 66 6 6 4.0.

NOTARY ACKNOWLEDGEMENT

STATE OF CALIFORNIA)) SS

COUNTY OF ORANGE

ON THIS <u>11+1</u> DAY OF <u>OCTOBER</u>, 1989, BEFORE ME, <u>GIA M.</u> <u>GELEAND</u>, A NOTARY PUBLIC IN AND FOR SAID STATE, PERSONALLY APPEARED, <u>MICHAEL E. BOLAND</u> PERSONALLY KNOWN TO ME, OR PROVED TO ME ON THE BASIS OF SATISFACTORY <u>EVIDENCE</u> TO BE THE <u>VICE PRESIDENT</u> RESPECTIVELY, OF <u>CITICORP</u> <u>EAL ESTATE</u>, <u>NC.</u>, THE NATIONAL BANKING ASSOCIATION THAT EXECUTED THE WITHIN INSTRUMENT AND KNOWN TO ME (OR-PROVED TO ME ON THE BASIS OF SATISFACTORY EVIDENCE) TO BE THE PERSONS WHO EXECUTED THE WITHIN INSTRUMENT ON BEHALF OF SAID NATIONAL BANKING ASSOCIATION AND ACKNOWLEDGED TO ME THAT SUCH NATIONAL BANKING ASSOCIATION EXECUTED THE SAME AS BENEFICIARY.

المتشاجع والمراجع والمتعالية والمتقار والمتقار والمتقار

العرابة العديرية الدارية

WITNESS MY HAND: PUBLIC IN AND FOR SAID STATE NU (\mathfrak{P}) (JELFAND TIA (PRINT NAME HERE)

MY PRINCIPAL PLACE OF BUSINESS IS IN _ORANGE____ COUNTY.

MY COMMISSION EXPIRES: July 23, 1993

NOTARY ACKNOWLEDGEMENT

STATE OF CALIFORNIA SS

COUNTY OF ORANGE

ON THIS 13TH. DAY OF OCTOBER 1989, BEFORE ME, KATHY FALONEY A NOTARY PUBLIC IN AND FOR SAID STATE, PERSONALLY APPEARED AMADOR GONZALEZ, JR., PERSONALLY KNOWN TO ME (OR PROVED TO ME ON THE BASIS OF SATISFACTORY EVIDENCE) TO BE THE PERSON WHO EXECUTED THE WITHIN INSTRUMENT AS THE PRESIDENT OF THE PACIFIC COMPANY, A CALIFORNIA CORPORATION, THE CORPORATION THAT EXECUTED THE WITHIN INSTRUMENT, AND KNOWN TO ME TO BE THE PERSON WHO EXECUTED THE WITHIN INSTRUMENT ON BEHALF OF SAID CORPORATION, SAID CORPORATION BEING A MANAGING GENERAL PARTNER OF A.W. ASSOCIATES, NO. 2, THE CALIFORNIA GENERAL PARTNERSHIP THAT EXECUTED THE WITHIN INSTRUMENT AND ACKNOWLEDGED TO ME THAT SAID GENERAL PARTNERSHIP EXECUTED THE SAME AS BENEFICIARY.

WITNESS MY HAND:

NOTARY PUBLIC IN AND FOR SAID STATE

MY COMMISSION EXPIRES: Nov. 15, 1991

OFFI JAL SEAL

CHA M GELLING i de portos e decorerease

My criss express 21 21 Br

OFANGE COUNT:

MY PRINCIPAL PLACE OF BUSINESS IS IN <u>ORANGE</u> COUNTY

البلية الاستنقار المنابي المحاصين المعولة المحي

TRACT NO. 22673-1

NOVEMBER. 1987

SIGNATURE OMISSIONS:

PURSUANT TO SECTION 66436 OF THE SUBDIVISION MAP ACT. THE SIGNATURES OF THE FOLLOWING OWNERS OF EASEMENTS AND/OR OTHER INTEREST HAVE BEEN OMITTED:

HERBERT BULKLEY PRAED. ET AL. OWNER OF AN EASEMENT FOR POLE LINES. ROADS, AND PIPELINES PER INSTRUMENT RECORDED 2/7/1911 IN BOOK 324, PAGE 389 OF DEEDS, RECORDS OF RIVERSIDE COUNTY.

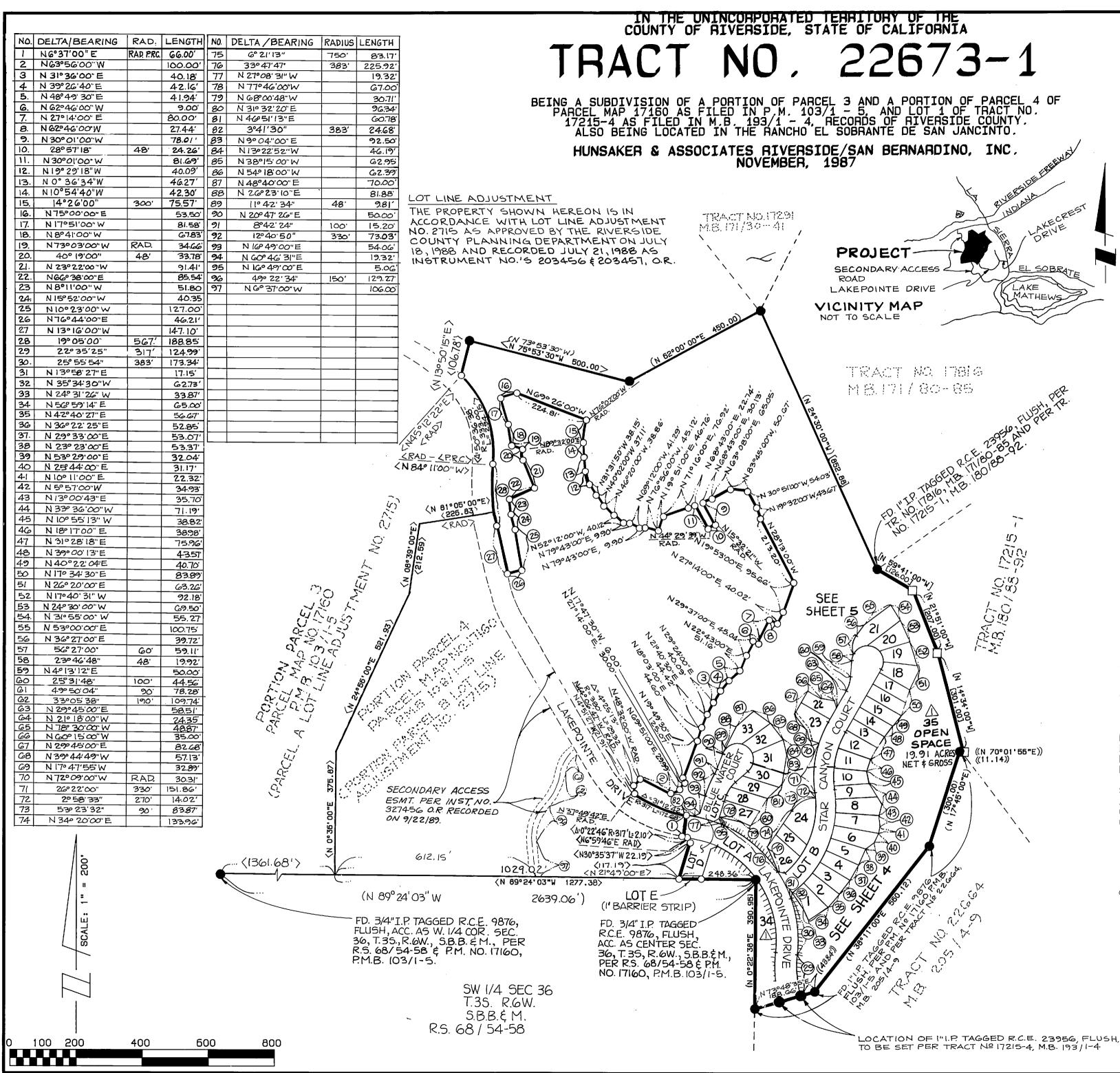
SAN JACINTO LAND CO. LTD., OWNER OF AN EASEMENT FOR ROADS, PIPELINES AND POLE LINES PER INSTRUMENT RECORDED 4/1/1929 IN BOOK 803, PAGE 542 OF DEED, RECORDS OF RIVERSIDE COUNTY.

A.W. ASSOCIATES, NO. 2, A CALIFORNIA GENERAL PARTNERSHIP HOLDER OF AN EASEMENT FOR VEHICULAR AND PEDESTRIAN INGRESS AND EGRESS PURPOSES PER INSTRUMENT RECORDED MARCH 31, 1989 AS INSTRUMENT NO. 101048 AND RECORDED MAY 26, 1989 AS INSTRUMENT NO. 173620 BOTH OF OFFICIAL RECORDS OF RIVERSIDE COUNTY. (LAKEPOINTE DRIVE)



.

MB216/73



- SURVEYOR'S NOTES: INDICATES FOUND 1" I.P. TAGGED R.C.E. 9876, FLUSH, PER P.M. NO. 17160, P.M.B. 103/1-5, UNLESS OTHERWISE NOTED.
- INDICATES LOCATION OF 1" I.P. TAGGED R.C.E. 11842, FLUSH, TO BE SET PER TRACT NO. 17215-1, M.B. 180/88-92.
- INDICATES LOCATION OF 1" I.P. TAGGED R.C.E. 23956, FLUSH, TO BE SET PER TRACT NO. 17215-4, M.B. 193/1 - 4.
- INDICATES SET 5/8" X 18" COPPER-COATED STEEL PIN WITH 1-1/2" BRASS CAP STAMPED L.S. 5921, FLUSH, PER STANDARD "B".
- () INDICATES SET 1" I.P. TAGGED L.S. 5921, FLUSH, PER STD. "A"
- SET 1" I.P. TAGGED L.S. 5921, FLUSH, AT ALL REAR LOT CORNERS. PER STANDARD "A"
- SET LEAD AND TAG L.S. 5921 IN TOP OF CURB AT ALL SIDE LOT INES PROJECTED, EXCEPT AT STREET INTERSECTION CORNER CUTBACKS PER STANDARD "E".
- ALL MONUMENTS TO BE SET ARE PLACED IN ACCORDANCE WITH ORDINANCE NO. 461.6 OF RIVERSIDE COUNTY.
-) INDICATES MEASURED AND RECORD PER P.M. 17160, P.M.B. 103/1-5.
- [] INDICATES MEASURED AND RECORD PER TRACT NO. 17215-1. M.B. 180/88-92.
- ()) INDICATES MEASURED AND RECORD PER TRACT NO. 17215-4, M.B. 193/1-4 € TRACT № 22664 M.B. 205/4-9
- > INDICATES ESTABLISHED AT RECORD ANGLES AND DISTANCES PER LOT LINE ADJUSTMENT NO. 2715. RECORDED JULY 21, 1988 AS INSTRUMENT NO.'S 203456 \$ 203457, O.R **IIII** INDICATES RESTRICTED ACCESS DEDICATED HEREON.

TOTAL ACREAGE WITHIN THE DISTINCTIVE BORDER IS 27.54 ACRES GROSS

BUILDING SETBACK LINES SHALL CONFORM TO EXISTING ZONING.

ALL PUBLIC SERVICES AND PUBLIC UTILITIES INSTALLED WITHIN THIS TRACT SHALL BE PLACED UNDERGROUND.

DRAINAGE EASEMENTS SHALL BE KEPT FREE OF ALL BUILDINGS, OBSTRUCTIONS AND ENCROACHMENTS BY LANDFILLS.

ALL MONUMENTS SHOWN AS SET, SHALL BE SET IN ACCORDANCE WITH THE MONUMENTATION AGREEMENT FOR THIS TRACT MAP, UNLESS OTHERWISE NOTED.

ENVIRONMENTAL CONSTRAINT NOTE:

ENVIRONMENTAL CONSTRAINT SHEET AFFECTING THIS MAP IS ON FILE IN THE OFFICE OF THE COUNTY SURVEYOR, IN E.C.S. BOOK 17 PAGE 40 .

THIS AFFECTS LOTS 1 THROUGH 35, INCLUSIVE.

EASEMENT NOTES:

INDICATES A BLANKET EASEMENT FOR FIRE MITIGATION \triangle PURPOSES OVER LOTS 34 AND 35 DEDICATED HEREON.

HERBERT BULKLEY PRAED, ET. AL., OWNER OF AN EASEMENT FOR POLE LINES, ROADS, AND PIPELINES PER INSTRUMENT RECORDED 2/7/1911 IN BOOK 324, PAGE 389 OF DEEDS, RECORDS OF RIVERSIDE COUNTY. SAID EASEMENT CANNOT BE LOCATED OF RECORD.

SAN JACINTO LAND CO. LTD., OWNER OF AN EASEMENT FOR ROADS, PIPE LINES AND POLE LINES PER INSTRUMENT RECORDED 4/1/1929 IN BOOK 803, PAGE 542 OF DEEDS, RECORDS OF RIVERSIDE COUNTY. SAID EASEMENT CANNOT BE LOCATED OF RECORD.

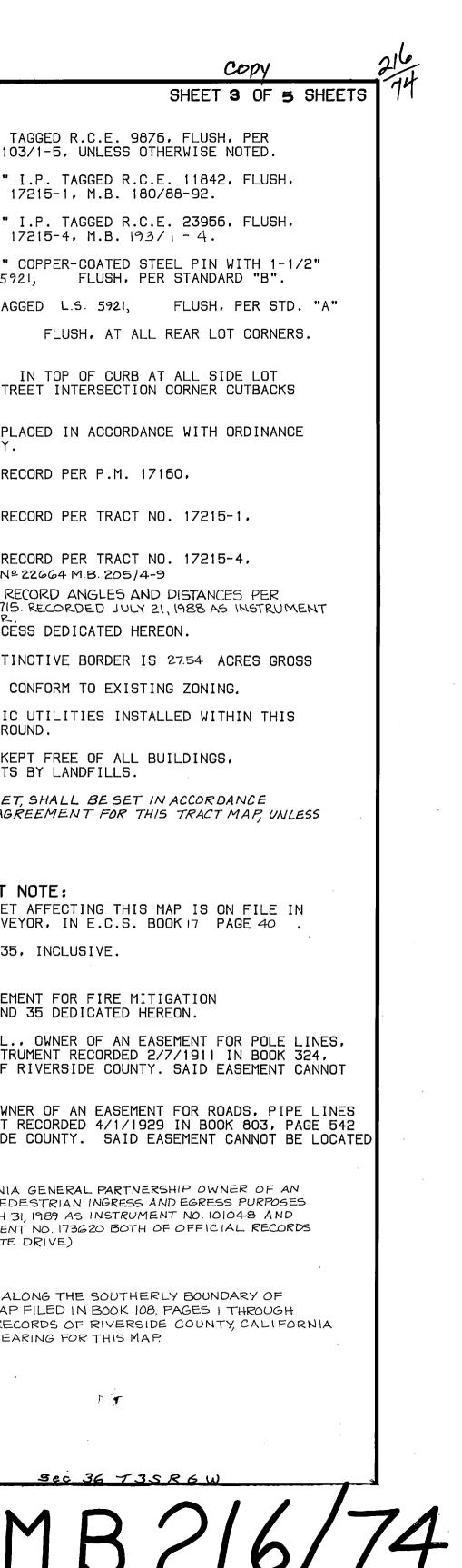
AW.ASSOCIATES, NO. 2., A CALIFORNIA GENERAL PARTNERSHIP OWNER OF AN EASEMENT FOR VEHICULAR AND PEDESTRIAN INGRESS AND EGRESS PURPOSES PER INSTRUMENT RECORDED MARCH 31, 1989 AS INSTRUMENT NO. 10104-8 AND RECORDED MAY 26, 1989 AS INSTRUMENT NO. 173620 BOTH OF OFFICIAL RECORDS OF RIVERSIDE COUNTY. (LAKEPOINTE DRIVE)

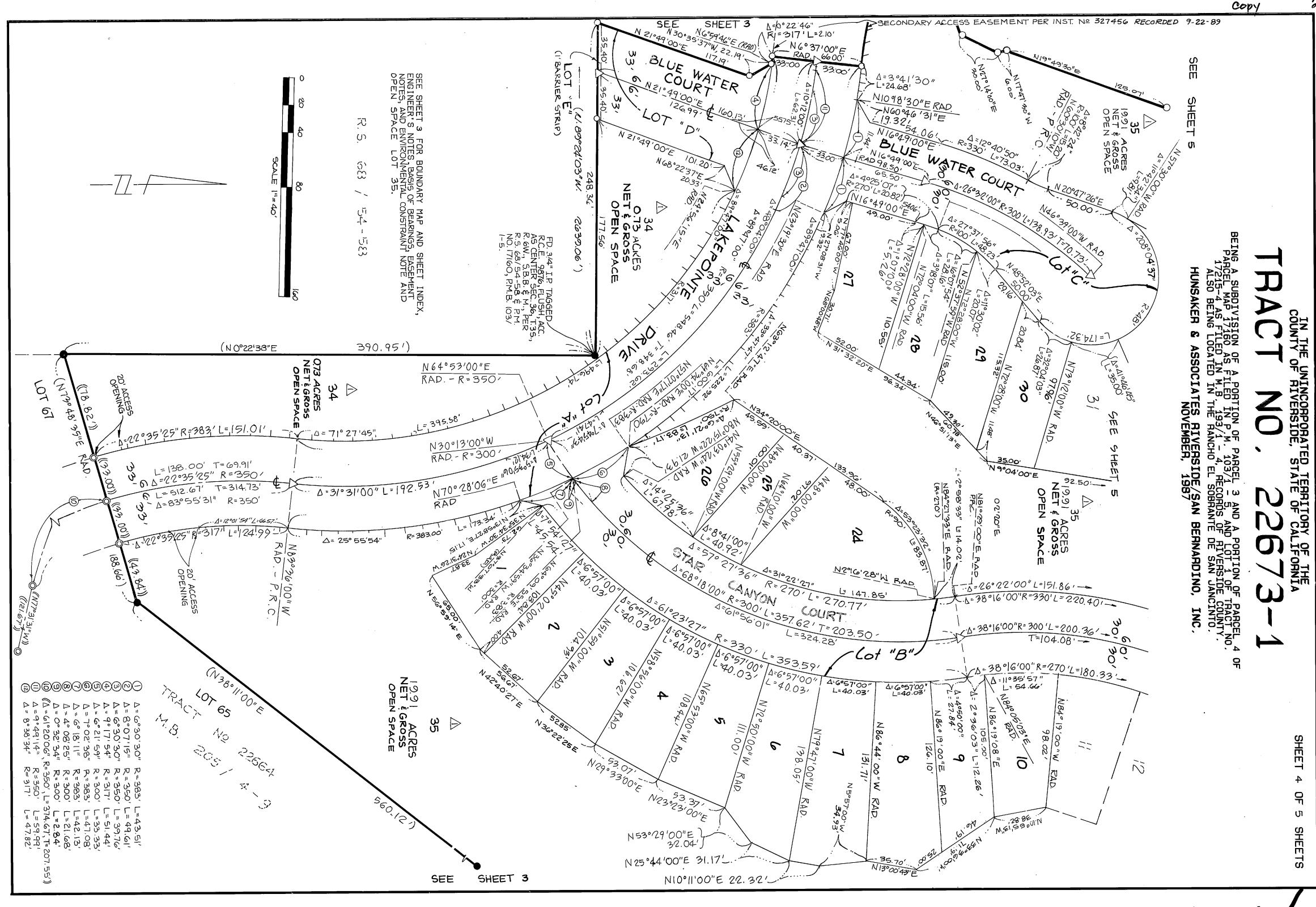
BASIS OF BEARING:

THE BEARING OF N89º 24'03"W ALONG THE SOUTHERLY BOUNDARY OF PARCEL MAP Nº 17160 AS PER MAP FILED IN BOOK 108, PAGES I THROUGH 5 INCLUSIVE OF PARCEL MAPS, RECORDS OF RIVERSIDE COUNTY, CALIFORNIA WAS USED FOR THE BASIS OF BEARING FOR THIS MAP.

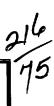
Sec 36 TJSR6W

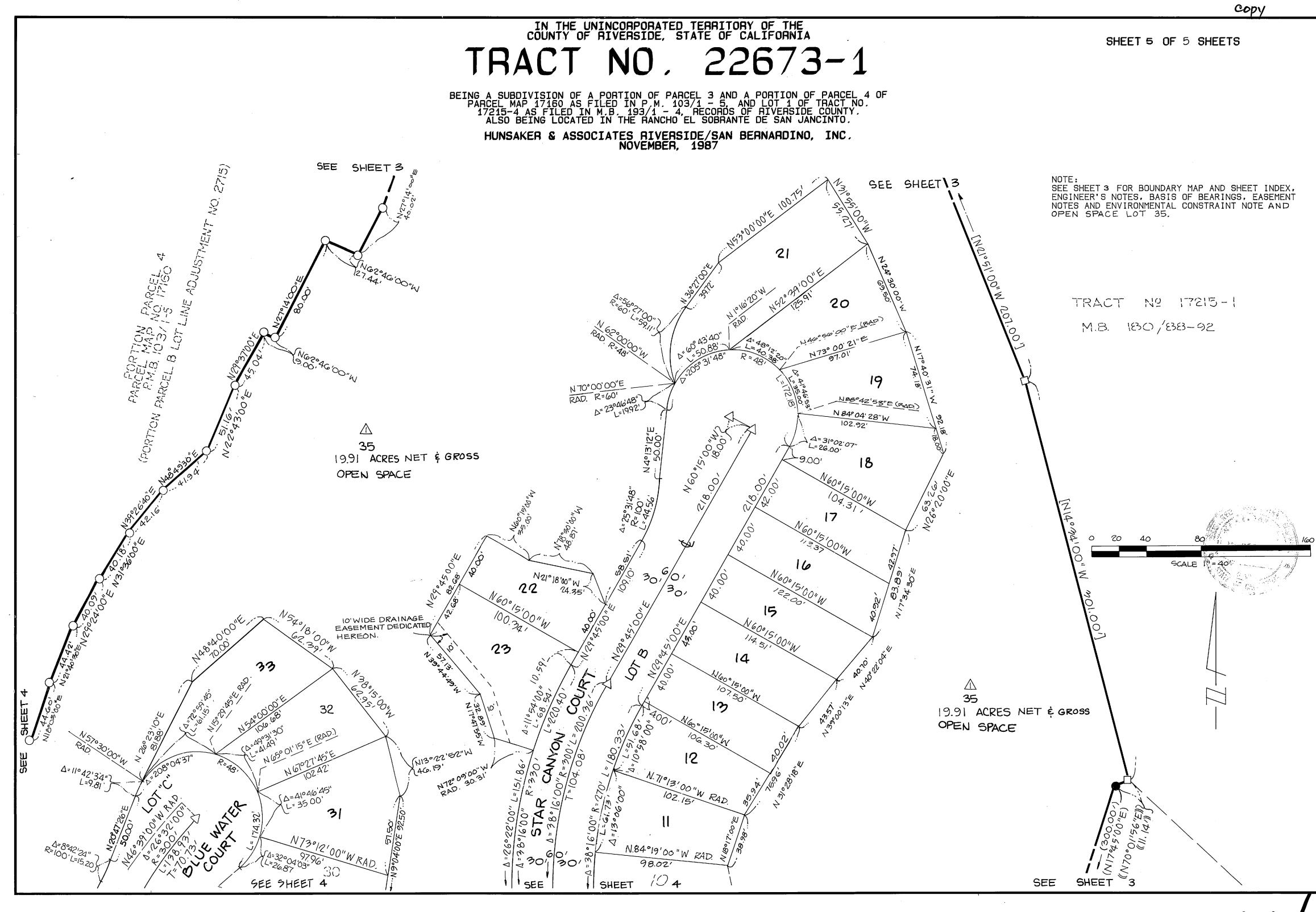
r 🐨





MR216/75





MB216/76

