SHEET | OF 3 SHEETS UTILITIES EASEMENT CERTIFICATE NOTARY ACKNOWLEDGEMENT • • • IN THE CITY OF RIVERSIDE, RIVERSIDE COUNTY, CALIFORNIA THE CITY OF RIVERSIDE BEING THE OWNER OF THE FOLLOWING DESCRIBED COUNTY OF **FIVERSIDE** 55 STATE OF CALIFORNIA EAGEMENT HEREBY CONSENTS TO THE MAKING AND FILING OF THE ANNEXED FINAL MAP ON THIS <u>I</u> TH OAY OF <u>JUNS</u>, 1986 BEFORE ME, THE UNDERSIGNED, A NOTARY PUBLIC IN AND FOR SAID STATE, PERSONALLY APPEARED ROGER D. CHAUSS & SAND BEVERIN B. WIN PERSONALLY KNOWN TO ME AND / OR PROVED TO ME TON FEB 13, 1987 I. A RIGHT OF WAY RESERVED TO THE RIVERSIDE WATER COMPANY. AND ITS ASSIGNS, FOR THE CONSTRUCTION AND MAINTENANCE OF ALL BEING A SUBDIVISION OF A PORTION OF LOTS I AND 8 IN BLOCK ON THE BABIS OF BATISFACTORY EVIDENCE TO BE THE PERSONS WHO NECESSARY WATER DITCHES, PIPES, FLUMES AND APPARATUS FOR EXECUTED THE WITHIN INSTRUMENT AS____ _____PRESIDENT AND_ 27 OF LANDS OF RIVERSIDE LAND AND IRRIGATING COMPANY, SECRETARY OF CALI, INC. , A CALIFORNIA CORPORATION, THE CORPORATION THAT EXECUTED THE WITHIN INBTRUMENT, THE PURPOSES OF IRRIGATION AND DOMESTIC USE; THE EXACT PER M.B. 1/70, RECORD OF SAN BERNARDINO CO. CALIFORNIA. WILLIAM E. COHERLY LOCATION THEREOF NOT BEING DISCLOSED BY RECORD. AND KNOWN TO ME TO BE THE PERSONS WHO EXECUTED THE WITHIN COUNTY RECORDER "FOR CONDOMINIUM PURPOSES" INBTRUMENT ON BEHALF OF SAID CORPORATION, AND ACKNOWLEDGED TO ME 2. THE EFFECT OF A RELEASE, RELEASING THE CITY OF RIVERSIDE THAT SAID CORPORATION EXECUTED THE SAME. FROM ALLOBLIGATION TO DELIVER IRRIGATION WATER TO THE LAND arita Kagan DESCRIBED HEREIN RECORDED FEB. 6, 1981 AS INSTR. NO 22942 OF wirndes my Hand the Acticial SEAL MY COMMISSION EXPIRES O.R. RIV. CO., CALIF 3.25-1981 FEBRUARY. 1985 BILL D. CARNAHAH TARY PUBLIC IN AND FOR SAID STATE DATED: FEO 5, 1987 BY: Dieter P. Witzle 11 MAR 5 4 N= 4/878 the second is the state ALBERT A.WEBB ASSOCIATES CIVIL ENGINEERS BOOK 166 PAGE(3) 3-5 AMROS SALAS RIVERSIDE CALIFORNIA PI TRUPPAL OPPICALIN FILED BY CITY CLERK Priverside, CO., Calle. OWNERSHIP Wir Commission Expires 3-28-03 WE HEREBY CERTIFY THAT WE ARE THE OWNERS OF OR HAVE RIGHT, TITLE SUBD'N G'THE TITLE ING. OR INTEREST IN THE LAND INCLUDED WITHIN THE SUBDIVISION SHOWN ON THE CITY CLERK'S CERTIFICATE CITY ENGINEER'S CERTIFICATE ANNEXED MAP; THAT WE ARE THE ONLY PERSONS WHOSE CONSENT IS NECESSARY TO PASS A CLEAR TITLE TO SAID LAND AND WE HEREBY CONSENT TO THE MAKING AND FILING OF SAID SUBDIVISION AND MAP AS SHOWN WITHIN RESOLVED: THAT THIS MAP CONSISTING OF THREE (3) SHEETS I HEREBY CERTIFY THAT I HAVE EXAMINED THE WITHIN MAP; THAT THE DISTINCTIVE BORDER LINE. WE FURTHER HEREBY DEDICATE FOR BE AND THE SAME IS HEREBY ACCEPTED AS THE FINAL MAP OF TRACT THE SUBPIVISION SHOWN HEREON IS SUBSTANTIALLY THE SAME AS CONSTRUCTION AND MAINTENANCE OF ELECTRIC FACILITIES, THE EASE-IT APPEARED ON THE TENTATIVE MAP OF TRACT Nº 18881 , WHICH MENT DESIGNATED AS "BLANKET PUE." FURTHER, WE THE UNDERSIGNED, OUR Nº 18881-1, AND THE EAGEMENTS ARE HEREBY ACCEPTED AS WAS APPROVED BY THE RIVERSIDE CITY PLANNING COMMISSION ON PUBLIC EAGEMENTS, AND THE CITY CLERK IS HEREBY AUTHORIZED SUCCESSORS AND ASSIGNS IN INTEREST, HEREBY RELEASE AND RELINQUISH TO THE CITY OF RIVERGIDE, A MUNICIPAL CORPORATION, ALL VEHICULAR AND NOVEMBER 3, 1983, AND ANY APPROVED ALTERATIONS THEREOF AND DIRECTED TO ATTEST SAID MAP BY SIGNING HER NAME PEDESTRIAN ACCESS RIGHTS APPURTENANT TO LOT 21, ON, OVER AND ACROSS THAT ALL PROVISIONS OF THE SUBDIVISION MAP ACT THERETO AS CITY CLERK OF RIVERSIDE, STATE OF CALIFORNIA, HARRIGON STREET AS SHOWN ON THE ANNEXED MAP, EXCEPT AS NOTED. (DMISION 2 OF TITLE 7 OF THE CALIFORNIA GOVERNMENT CODE) AND AFFIX THE OFFICIAL GEAL OF SAID CITY THERETO. AND OF TITLE 18 OF THE RIVERSIDE MUNICIPAL CODE APPLICABLE AT THE I HEREBY CERTIFY THAT THE FOREGOING REGOLUTION WAS ACCEPTED BY THE MAYOR AND COUNCIL OF THE CITY OF RIVERSIDE THIS LOTHDAY OF FLORMARY, 1981. TIME OF THE APPROVAL OF THE TENTATIVE MAP HAVE BEEN COMPLIED WITH; THAT I AM SATISFIED THAT THE MAP IS TECHNI-HARRISON SQUARE, LTD., A CALIFORNIA LIMITED PARTNERSHIP CALLY CORRECT; THAT THE EASEMENTS FOR SEWERS AND BY: GENERAL PARTNERS DRAINAGE FACILITIES AS SHOWN ON THE MAP HAVE BEEN APPROY-ED; THAT PLANS FOR DRAINS, DRAINAGE WORKS, AND SEWERS CULUSSEE SUFFICIENT TO PROTECT ALL LOTS IN THE SUBDIVISION FROM ALICE A. HARE FLOOD HAVE BEEN APPROVED; THATA COMPLETE SET OF PLANS CITY CLERK OF THE CITY OF RIVERSIDE FIRST AMERICAN TITLE INGURANCE COMPANY, & CALIFORNIA COVERING ALL IMPROVEMENTS HAS BEEN FILED WITH THE PUBLIC. CORPORATION. RECORDED AUGUST 21, 1985 AS INSTRUMENT NO. WORKS DEPARTMENT AND THAT THE GAME HAVE BEEN CHECKED VERSIDE 187427 AND APPROVED; AND THAT ALL IMPROVEMENTS HAVE BEEN COM-Homes PLETED IN ACCORD WITH THE APPROVED PLANS OR THAT THE TAX COLLECTOR SUBDIVIDER HAS ENTERED INTO AN AGREEMENT WITH THE CITY ant Vie PRES. ant. SEC. OF RIVERSIDE COVERING COMPLETION OF ALL IMPROVEMENTS AND I HEREBY CERTIFY THAT ACCORDING TO THE RECORDS OF THIS OFFICE CALI, INC., A CALIFORNIA CORPORATION, AS TRUSTEE, DEED OF TRUST SPECIFYING THE TIME FOR COMPLETING THE SAME. AS OF THIS DATE, THERE ARE NO LIENS AGAINST THE REAL PROPERTY REC'D. MARCH 3, 1986 AS INSTRUMENT NO. 48487 SHOWN ON THE ANNEXED MAP FOR UNPAID STATE, COUNTY, MUNICIPAL, DATED : FEB. G___, 1987 ROBERT C. WALES, R.C.E. 18793 OR LOCAL TAXES OR SPECIAL ASSESSMENTS COLLECTED AS TAXES. Noger & Chaussee Deverly &. Terneste DIRECTOR OF PUBLIC WORKS Except tixes and special ... Assessments competted as tixes THAT ARE NOW A LIEN BUT ARE NOT YET ROYABLE WILLIGH ARE COTIMATED BY: William D. Jardner DEPUTY R.C.E. 11405 DATED Hellingh Z, 1987 R. WAYNE WATTS NOTARY ACKNOWLEDGEMENT ALIGE A FLODINE UTILITIES CERTIFICATE COUNTY TAX COLLECTOR STATE OF CALIFORNIA } 9.5. NOTAH PUBLIC CALIFORNI RIVERSIDE COUNTY My Comm mapires Sept 16 1988 COUNTY OF RIVERSIDE) I HEREBY CERTIFY THAT THE SUBDIVIDER NAMED ON THIS MAP HAS DEPOSITED WITH THE CITY OF RIVERSIDE PUBLIC UTILITIES DEPART-ON THIS 16TH DAY OF JUNE ,1986, BEFORE ME, THE UNDERSIGNED, MENT SUFFICIENT FUNDS OR MADE THE REQUIRED ARRANGEMENTS A NOTARY PUBLIC IN AND FOR GAID STATE, PERSONALLY APPEARED AND PROVISIONS FOR THE INSTALLATION OF WATER AND ELECTRIC ROGER D. CHAUSSEE AND RICHARD A. CHAUSSEE PERSONALLY FACILITIES NECESSARY TO PROVIDE SERVICE TO ALL PARCELS AS KNOWN TO ME AND/OR PROVED TO ME ON THE BASIS OF SATISFACTORY TAX BOND SHOWN ON THIS MAP; AND THAT ALL PUBLIC UTILITY EASEMENTS EVIDENCE TO BE THE PERSONS WHO EXECUTED THE WITHIN SHOWN ARE SUFFICIENT FOR ALL REQUIREMENTS OF THE ELECTRIC INGTRUMENT AG THE GENERAL PARTNERS OF HARRISON SQUARE, LTD. I HEREBY CERTIFY THAT A BOND IN THE SUM OF AND WATER DIVISIONS OF THE DEPARTMENT OF PUBLIC UTILITIES HAS BEEM CALIFORNIA LIMITED PARTNERSHIP THAT EXECUTED THE WITHIN OF THE CITY OF RIVERGIDE. EXECUTED AND FILED WITH THE BOARD OF SUPERVISORS OF THE INSTRUMENT AND ACKNOWLEDGED TO ME THAT SUCH PARTNERSHIP COUNTY OF RIVERSIDE, CALIFORNIA, CONDITIONED UPON THE PAYMENT DATED FEE 5 ,19 87 FOR BILL D. CARMAHAM DIRECTOR OF PUBLIC UTILITIES EXECUTED THE SAME. OF ALL TAXES, STATE, COUNTY, MUNICIPAL, OP-COCAL, AND ALL SPECIAL ASSESSMENTS COLLECTED AS TAXES WHICH AT THE TIME OF FILING MY COMMISSION EXPIRES WITNESS MY HAND AND OFFICIAL SEAL SEPT. 16, 1988 NOTARY PUBLIC IN AND FOR SAID STATE OF THIS MAP WITH THE COUNT DECORDER ARE ALIEN AGAINST SAID Er: Dieter P. Wintzfeld PROPERTY BUT NOT YEF FAYABLE AND SAID BOND HAS BEEN DULY APPROVED BY BAD BOARD OF SUPERVISORS. CITY TREASURER NOTARY ACKNOWLEDGEMENT GERALD A. MALONEY STATE OF CALIFORNIA I HEREBY CERTIFY THAT ACCORDING TO THE RECORDS OF THIS CLERKOF THE BOARD OR SUPERVISORS COUNTY OF RIVERSIDE OFFICE AS OF THIS DATE, THE REAL PROPERTY SHOWN ON THIS MAP IS NOT BUBLIECT TO ANY SPECIAL ASSESSMENTS, BONDS ON THIS 17th DAY OF JUNE, 1986, BEFORE ME, THE UNDER-AND / OR LIENS WHICH HAVE NOT BEEN PAID IN FULL. THIS CERTI-SIGNED, A NOTARY PUBLIC IN AND FOR SAID STATE, PERSONALLY APPEARED RODEVICK W. Johnston and Hal Thomas, PERSONALLY FICATE DOES NOT INCLUDE ANY SPECIAL ASSESSMENTS, THE BONDS OF WHICH HAVE NOT BECOME A LIEN UPON SAID PROPERTY, KNOWN TO ME AND/OR PROVED TO ME ON THE BASIS OF SATIS-DATED Jub. 3 ENGINEER'S CERTIFICATE _____ 19 87 FACTORY EVIDENCE TO BE THE PERSONS WHO EXECUTED THE H.E. BREWER, CITY TREASURER WITHIN INGTRUMENT AGAST. NUPREGIDENT AND ASST. GECRETARY I HEREBY CERTIFY THAT I AM A REGISTERED CIVIL ENGINEER OF THE OF First American Title Insugarce Co, & CALIFORNIA CORPORATION, THE BY: TE Brunn STATE OF CALIFORNIA, AND THAT THIS MAP CONSISTING OF THREE (3) CORPORATION THAT EXECUTED THE WITHIN INSTRUMENT, AND SHEETS CORRECTLY REPRESENTS A TRUE AND COMPLETE SURVEY KNOWN TO ME TO BE THE PERSONS WHO EXECUTED THE WITHIN MADE UNDER MY SUPERVISION DURING DECEMBER, 1984 ; THAT ALL INSTRUMENT ON BEHALF OF SAID CORPORATION, AND ACKNOWLEDGED MONUMENTS OF THE CHARACTER AND LOCATION SHOWN HEREON ARE TO ME THAT GAID CORPORATION EXECUTED THE GAME. IN PLACE OR WILL BE IN PLACE WITHIN (!) YEAR FROM THE RECORDING

MY COMMISSION EXPIRES WITNESS MY HAND AND OFFICIAL SEAL

NOTARY PUBLIC IN AND FOR SAID STATE 0-6-88 24 20 - 1 4 AME A. 14 5 at - - - ID= Cant CALIFORNIA Commission - Dr. - september & SEE المرودة ٢ ماروه مر المحالية ال CO.Norderation

SOIL REPORT

A PRELIMINARY SOIL REPORT WAS PREPARED ON THE 25TH DAY OF NOVEMBER, 1985, AS REQUIRED BY THE HEALTH AND SAFETY CODE OF CALIFORNIA. SECTION 17953: BY LEIGHTON AND ASSOCIATES

 \leq 0 0 S



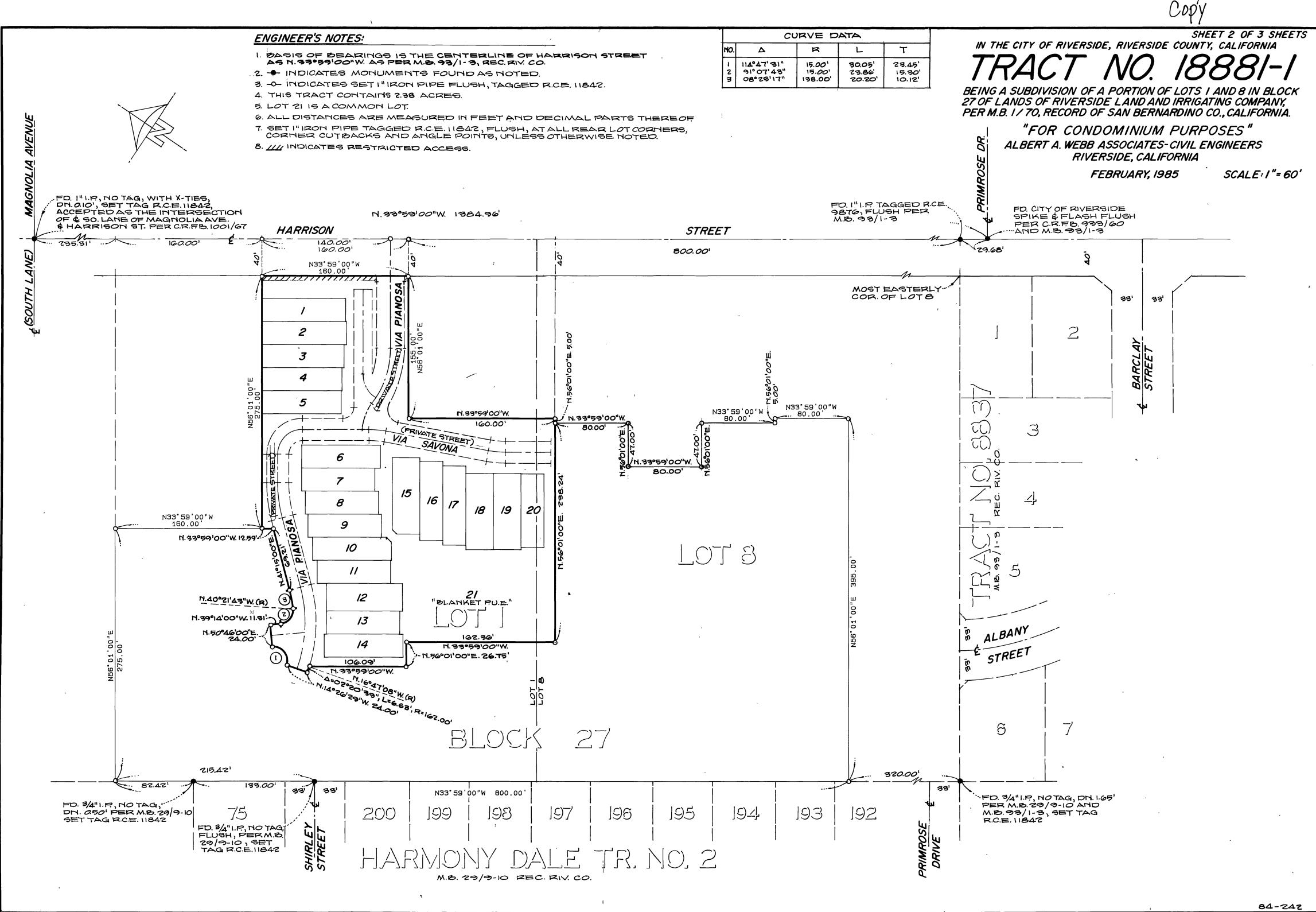
DATE OF THIS MAP; AND THAT GAID MONUMENTS ARE SUFFICIENT TO ENABLE THE SUPPER TO BE RETRACED.



A. HUBERT WEBB R.C.E. 11842 R.C.E. LICENSE EXPIRATION DATE: DEC. 31, 1988 1039/95 1048/9 1048/178 84-242







B.166/4

≤

,



CITY



G/99I.B.M

ENGINEER' NOTES

- I. BAGIS OF BEARINGS IS THE CENTERLINE OF HARRISON STREET AS N. 35'59'00 W. AS PERM. B. 93 / 1.3, REC. RIV. CO.
- 2. --- INDICATES MONUMENTS FOUND AS NOTED.
- 3. -O- INDICATES SET I IRON PIPE FLUSH, TAGGED R.O.E. 11842
- 4. THIS TRACT CONTAINS 2.38 ACRES
- 5. LOT 21 15 A COMMON LOT.
- 6 ALL DISTANCES ARE MEASURED IN FEETAND DECIMAL PARTS THEREOF
- 7. SET I'IRON PIPE TAGGED R.C.E. 11842, FLUSH, AT ALL REAR LOT CORNERS, CORNER CUTBACKS AND ANGLE POINTS, UNLESS OTHERWISE NOTED.
- 8. //// INDICATES RESTRICTED ACCESS.

SIGNATURE OMISSIONS CERTIFICATE

UNDER THE PROVISIONS OF SECTION 66436 OF THE SUBDIVISION MAPACT, THE SIGNATURES HAVE BEEN OMITTED.

I. AN EASEMENT FOR THE HEREINAFTER SPECIFIC PURPOSE AND INCIDENTAL PURPOSES, IN FAVOR OF ROGER D. CHAUSSEE, ET. AL. IN INSTRUMENT REC'D MAY 4 1981, AS INSTR. NO. 802GI OF OFFICIAL RECORDS OF RIV. CO. CALIF, SAID EASEMENT IS FOR INGRESS AND EGRESS.

BEING A SUBDIVISION OF A PORTION OF LOTS I AND 8 IN BLOCK 27 OF LANDS OF RIVERSIDE LAND AND IRRIGATING COMPANY, PER M.B. 1/ 70, RECORD OF SAN BERNARDINO CO., CALIFORNIA.

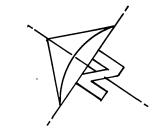
IN THE CITY OF RIVERSIDE, RIVERSIDE COUNTY, CALIFORNIA

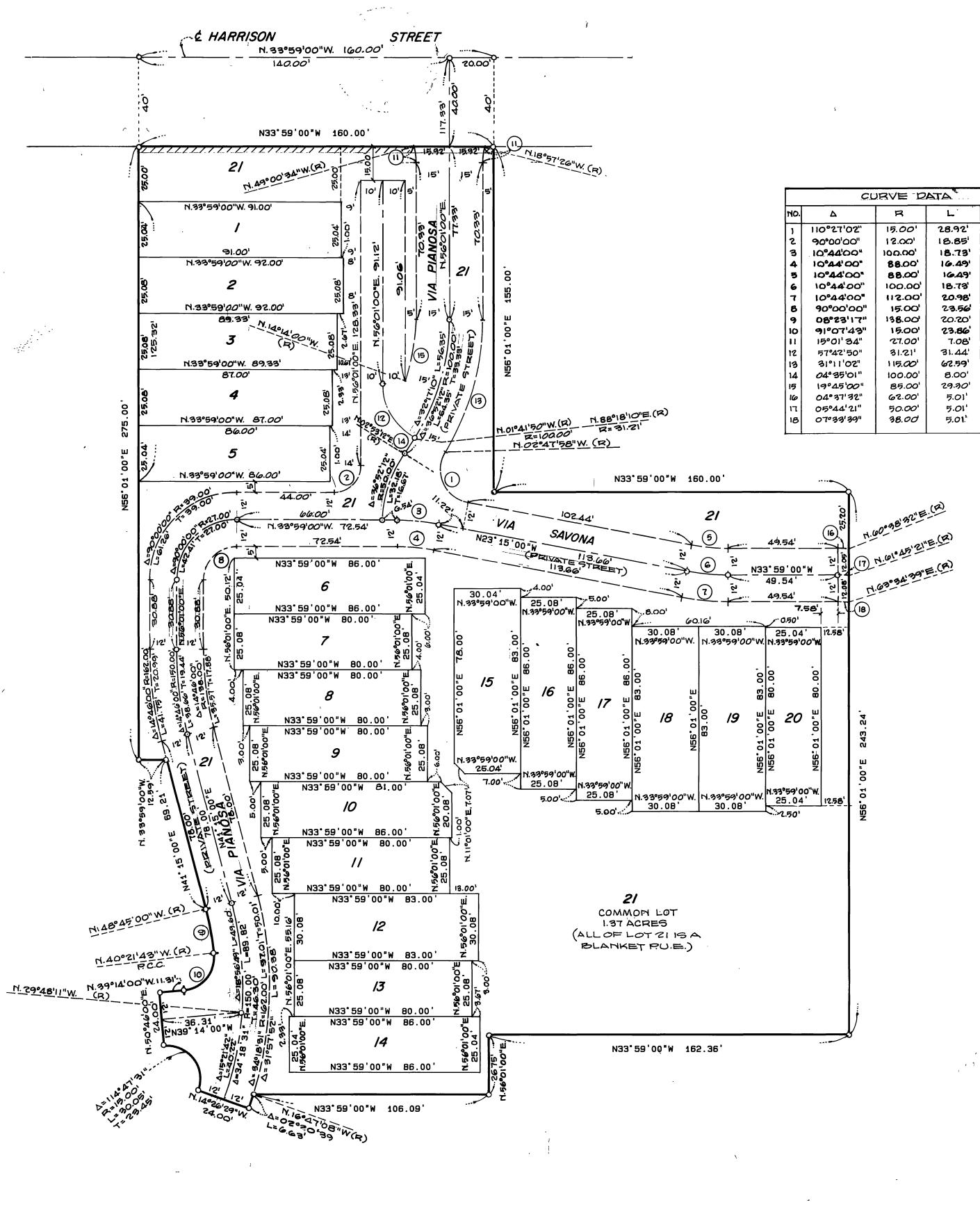
"FOR CONDOMINIUM PURPOSES" ALBERT A. WEBB ASSOCIATES-CIVIL ENGINEERS RIVERSIDE, CALIFORNIA

FEBRUARY, 1985

SCALE: / "= 30'

SHEET 3 OF 3 SHEETS





CURVE DATA				
Ю.	Δ	R	L	т
1	110°27'02"	15.00'	28.92	21.60'
2	၁၀° 00'00"	12.00'	18.85	12.00'
3	10°44'00"	100.00'	18.73	9.39'
4	10°44'00"	88.00'	16.49	8.27'
5	10°44'00"	88.00'	16.49	8.27'
6	10°44'00"	100.00'	18.73	9.39'
7	10°44'00"	112.00'	20.98'	10.52
8	90°00'00"	15.00	2 3.56	15.00
9	0 8° 23'17"	138.00	20.20'	10.12'
10	91°07'43"	15.00'	23. 86 '	15.30'
11	15°01' 34"	27.00'	7.08'	3.56
12	57°42`50"	31.21	31.44'	17.20'
13	31011,02.	115.00'	62.59'	32.09
14	04°35'01"	100.00'	8.00'	
15	19°45'00"	85.00'	29.30'	
16	04° 37' 32"	62.00'	5.01	
רו	05°44'21"	50.00'	ラ. 01'	
18	07°33'39"	38.00	5.01	

84-242

