

44/991.8.M

IN THE CITY OF RIVERSIDE, COUNTY OF RIVERSIDE, STATEB OF CALIFORNIA:

RACT NO. 20136

BEING A SUBDIVISION OF A PORTION OF LOTS 75, 76, 79, AND 80 OF THE LANDS OF SOUTHERN CALIFORNIA COLONY ASSOCIATION AS PER MAP RECORDED IN BOOK 7, PAGE 3 OF MAPS, RECORDS OF SAN BERNARDINO COUNTY, CALIFORNIA.

FUSCOE, WILLIAMS, LINDGREN, AND SHORT, INC., SANTA ANA, CALIFORNIA.

DAVID H. WILLIAMS L.S. NO. 4131

FEBRUARY, 1985

SHEET 1 OF 3 SHEETS

RECORDER'S CERTIFICATE:

12th DAY OF MARCH 1986 FILED THIS. _IN BOOK _/56 AT 2:00 _____M___ _ OF MAPS AT AT THE REQUEST OF THE PAGES <u>44 - 46</u> NO. 57209

WILLIAM E. CONERLY, COUNTY RECORDER

DEPUTY

LS

ORANGE COAST TITLE SUBDIVISION GUARANTEE

OWNERS CERTIFICATE:

I HEREBY CERTIFY THAT I AM THE OWNER OF OR HAVE SOME RIGHT, TITLE OR INTEREST IN THE LAND INCLUDED WITHIN THE LAND SUBDIVIDED AS SHOWN ON THE ANNEXED MAP; THAT I AM THE ONLY PERSONS WHOSE CONSENT IS NECESSARY TO PASS CLEAR TITLE TO SAID LAND, AND I CONSENT TO THE PREPARATION AND RECORDATION OF THIS SUBDIVISION MAP AS GHOWN WITHIN THE DISTINCTIVE BORDER LINE. I HEREBY DEDICATE TO PUBLIC USE FOR STREET AND PUBLIC UTILITY PURPOSES, LOTS "A" THROUGH "E" INCLUSIVE. I FURTHER HERER DEDICATE FOR CONSTRUCTION AND MAINTENANCE OF WATER LINE FACILITIES, THE EASEMENT DESIGNATED AS "20' WATER LINE EASEMENT." I FURTHER HEREBY DEDICATE FOR CONSTRUCTION AND MAINTENANCE OF ELECTICAL ENERGY DISTRIBUTION FACILITIES THE EASEMENT DEGIGNATED AS "5'X 20' PUBLIC UTILITY EASEMENT." FURTHER, I THE UNDERSIGNED, AND MY SUCCESSORS AND ASSIGNS IN INTEREST HEREBY RELEASE AND RELINQUISH TO THE CITY OF RIVERSIDE, A MUNICIPAL CORPORATION ALL VEHICULAR ACCESS RIGHTS APPURTENANT TO LOTS 1, 28, 29 AND 45 ON, OVER AND ACCROSS COLUMBIA AVENUE AND ADJOINING SAID LOT%.

JEROME COTE, TRUSTEE OF THE ROMEO COTE FAMILY TRUST DATED APRIL 26, 1984

STATE OF CALIFORINA COUNTY OF SAN BERNARDI

ON THIS and DAY OF Mul 1985, BEFORE ME Indersugar

NOTARY PUBLIC IN AND FOR SAID STATE, PERSONALLY APPEARED JEROME COTE PERSONALLY KNOWN TO ME (OR PROVED TO ME ON THE BASIS OF SATISFACTORY EVIDENCE) TO BE THE PERSON DESCRIBED IN, AND WHOSE NAME IS SUBSCRIBED TO THE WITHIN INSTRUMENT AND HE ACKNOWLEDGED TO ME THAT HE EXECUTED THE SAME.

MY COMISSION EXPRIES

NESS MY HAND AND OFFICAL SEAL

dand on anna NOTARY PUBLIC IN AND FOR SAID STATE OFFICIAL SEAL MARTHA J. LANDON NOTARY PUBLIC-CALIFORNIA NOTARY BOND FILED IN SAN BERNARDINO COUNTY

UTILITIES CERTIFICATE:

KTING MAND

inpress in an in a strike in a

 $\{r_{i}^{*}, v_{i}^{*}\}$

.......

12.00 00

My Commission Expires September 19, 1988

I HEREBY CERTIFY THAT THE SUBDIVTDER NAMED ON THIS MAP HAS DEPOSITED ITH THE CITY OF RIVERSIDE, PUBLIC UTILITES DEPARTMENT, SUFFICIENT FUNDS OR MADE THE REQUIRED ARRANGEMENTS AND PROVISIONS FOR THE INSTALLATION OF WATER AND ELECTRIC FACILITES NECESSARY TO PROVIDE SERVICE TO ALL PARCELS AS SHOWN ON THIS MAP; AND THAT ALL PUBLIC UTILITES EASEMENTS SHOWN ARE SUFFICIENT FOR ALL REQUIREMENTS OF THE ELECTRIC AND WATER DIVISIONS OF THE DEPARTMENT OF PUBLIC UTILITES OF THE CITY OF RIVERSIDE.

CITY CLERK'S CERTIFICATE:

RESOLVED: THAT THIS MAP, CONSISTING OF THREE (3) SHEETS BE, AND THE SAME IS HEREBY ACCEPTED AS THE FINAL MAP OF TRACT 20136 AND THE STREETS AND EASEMENTS ARE HEREBY ACCEPTED AS PUBLIC STREETS AND EASEMENTS, EXCEPT LOT "E" WHICH IS HEREBY ACCEPTED AS A 1' BARRIER STRIP TO DENY ACCESS FROM ADJOINING PRIVATE PROPERTY TO LOT "B", AND THE CITY CLERK IS HEREBY AUTHORIZED AND DIRECTED TO ATTEST SAID MAP BY SIGNING HER NAME THERETO AS CITY CLERK OF THE CITY OF RIVERSIDE, STATE OF CALIFORNIA, AND AFFIX THE OFFICAL SEAL OF SAID CITY THERETO.

I HREBY CERTIFY THAT THE FOREGOING RESOLUTION WAS ACCEPTED BY THE MAYOR AND COUNCIL CRAPHER OF RIVERSIDE THIS 11 DAY OF March 1986

ALICE A. HARE CITY CLERK OF THE CITY OF RIVERSIDE, CALIFORNIA. 7 Asst. City ERSIDE TAX COLLECTOR'S CERTIFICATE:

I HEREBY CERTIFY THAT ACCORDING TO THE RECORDS OF THIS OFFICE, AS OF THIS DATE THERE ARE NO LIENS AGAINST THE PROPERTY SHOWN ON THE WITHIN MAP FOR UNPAID STATE, COUNTY, MUNICIPAL OR LOCAL TAXES OR SPECIAL ASSESSMENTS COLLECTED AS TAXES. EXCEPT TAXES AND SPECIAL ASSESSMENTS COLLECT AS TAXES THAT ARE NOW A LEIN BUT ARE NOT YET PAYABLE, WHICH ARE ESTIMATED TO BE \$______

DATED March 6,1986

R. WAYNE WATTS COUNTY TAX COLLECTOR

SURVEYOR'S CERTIFICATE:

I HEREBY CERTIFY THAT I AM A LICENSED SURVEYOR OF THE STATE OF CALIFORNIA AND THAT THIS MAP CONSISTING OF THREE (3) SHEETS CORRECTLY REPRESENTS A SURVEY MADE UNDER MY SUPERVISION DURING OCTOBER 1984 AND THAT ALL MONUMENTS SHOWN THEREON ACTUALLY EXIST AND THEIR POSITIONS ARE CORRECTLY SHOWN OR WILL BE IN PLACE WITHIN ONE YEAR OF THE RECORDATION OF THIS MAP. THE MONUMENTS WILL BE SUFFICIENT TO ENABLE THE SURVEY TO BE RETRACED. THE SURVEY IS TRUE AND COMPLETE AS SHOWN.

DATED APRIL 1, 1985

ACTING

ROBERT C. WALES

DIRECTOR OF PUBLIC UTILITES 7 obut 1- lille

CITY ENGINEER'S CERTIFICATE:

I HEREBY CERTIFY THAT I HAVE EXAMINED THE WITHIN MAP; THAT THE SUBDIVISION AS SHOWN HEREON IS SUBSTANTIALLY THE SAME AS IT APPEARED ON THE TENTATIVE MAP OF TRACT 20136 WHICH WAS APPROVED BY THE RIVERSIDE CITY PLANNING COMMISSION ON SEPTEMBER 18, 1984 AND ANY APPROVED ALTERATIONS THEREOF; THAT ALL PROVISIONS OF THE SUBDIVISION MAP ACT (DIVISION 2 TITLE 7 OF THE CALIFPRNIA GOVERNMENT CODE) AND TILTE 18 OF THE RIVERSIDE MUNICIPAL CODE APPLICABLE AT THE TIME OF APPROVAL OF THE TENTATIVE MAP HAVE BEEN COMPLIED WITH; THAT I AM SATISFIED THAT THE MAP IS TECHNICALLY CORRECT; THAT THE EASEMENTS FOR SEWERS AND DRAINAGE FACILITIES AS SHOWN ON THE MAP HAVE BEEN APPROVED; THAT PLANS FOR DRAINS, DRAINAGE WORKS AND SEWERS SUFFICIENT TO PROTECT ALL LOTS IN THE SUBDIVISION FROM FLOOD HAVE BEEN APPROVED; THAT A COMPLETE SET OF PLANS COVERING ALL IMPROVEMENTS HAS BEEN FILED WITH THE DEPARTMENT OF PUBLIC WORKS AND THAT THE SAME HAVE BEEN CHECKED AND APPROVED; AND THAT ALL IMPROVEMENTS HAVE BEEN COMPLETED IN ACCORDANCE WITH THE APPROVED PLANS OR THAT THE SUBDIVIDER HAS ENTERED INTO AN AGREEMENT WITH THE CITY OF RIVERSIDE COVERING COMPLETION OF ALL IMPROVEMENTS AND SPECIFING THE TIME FOR COMPLETING THE SAME.

DATED MARCULO, 1986

ROBERT C. WALES R.C.E. 18793 CITY ENGINEER

RCE 11405

CITY TREASURER'S CERTIFICATE:

I HERBY CERTIFY THAT ACCORDING TO THE RECORDS OF THIS OFFICE AS OF THIS DATE, THE REAL PROPERTY SHOWN ON THIS MAP IS NOT SUBJECT TO ANY SPECIAL ASSESSMENTS, BONDS, AND/OR LIENS WHICH HAVE NOT BEEN PAID IN FULL.

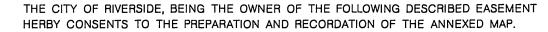
THIS CERTIFICATE DOES NOT INCLUDE ANY SPECIAL ASSESSMENTS, THE BONDS OF WHICH HAVE NOT BECOME A LIEN UPON SAID PROPERTY.

DATED_May 8/985

H.E. BREWER CITY TREASURER

BY: H.E. Breven

UTILITES EASEMENTS:



AN EASEMENT FOR PIPELINES AND INCIDENTAL PURPOSES AS GRANTED TO RIVERSIDE WATER COMPANY IN A DEED RECORDED DECEMBER 4, 1958 AS INSTRUMENT NO. 87608 OF OFFICAL RECORDS OF RIVERSIDE COUNTY, CALIFORNIA.

THE EXACT LOCATION THEREOF NOT BEING DISCLOSED BY THE RECORDS.

ROBERT C. WALES ACTING DIRECTOR OF PUBLIC UTILITES

SOILS REPORT:

A SOILS REPORT WAS PREPARED BY EBERHART & STONE INC. ON THE 25TH DAY OF OCTOBER, 1984 AS REQUED BY THE HEALTH AND SAFETY CODE OF CALIFORNIA SECTION 17953

TAX BOND:


I HEREBY CERTIFY THAT A BOND IN THE SUM OF \$ 1,100.00 HAS BEEN EXECUTED AND FILED WITH THE BOARD OF SUPERVISORS OF THE COUNTY OF RIVERSIDE, CALIFORNIA. CONDITIONED UPON THE PAYMENT OF ALL TAXES, STATE, COUNTY, MUNICIPAL, OR LOCAL, AND ALL SPECIAL ASSESSMENTS COLLECTED AS TAXES WHICH AT THE TIME OF THE FILING OF THIS MAP WITH THE COUNTY RECORDER ARE A LIEN AGAINST SAID

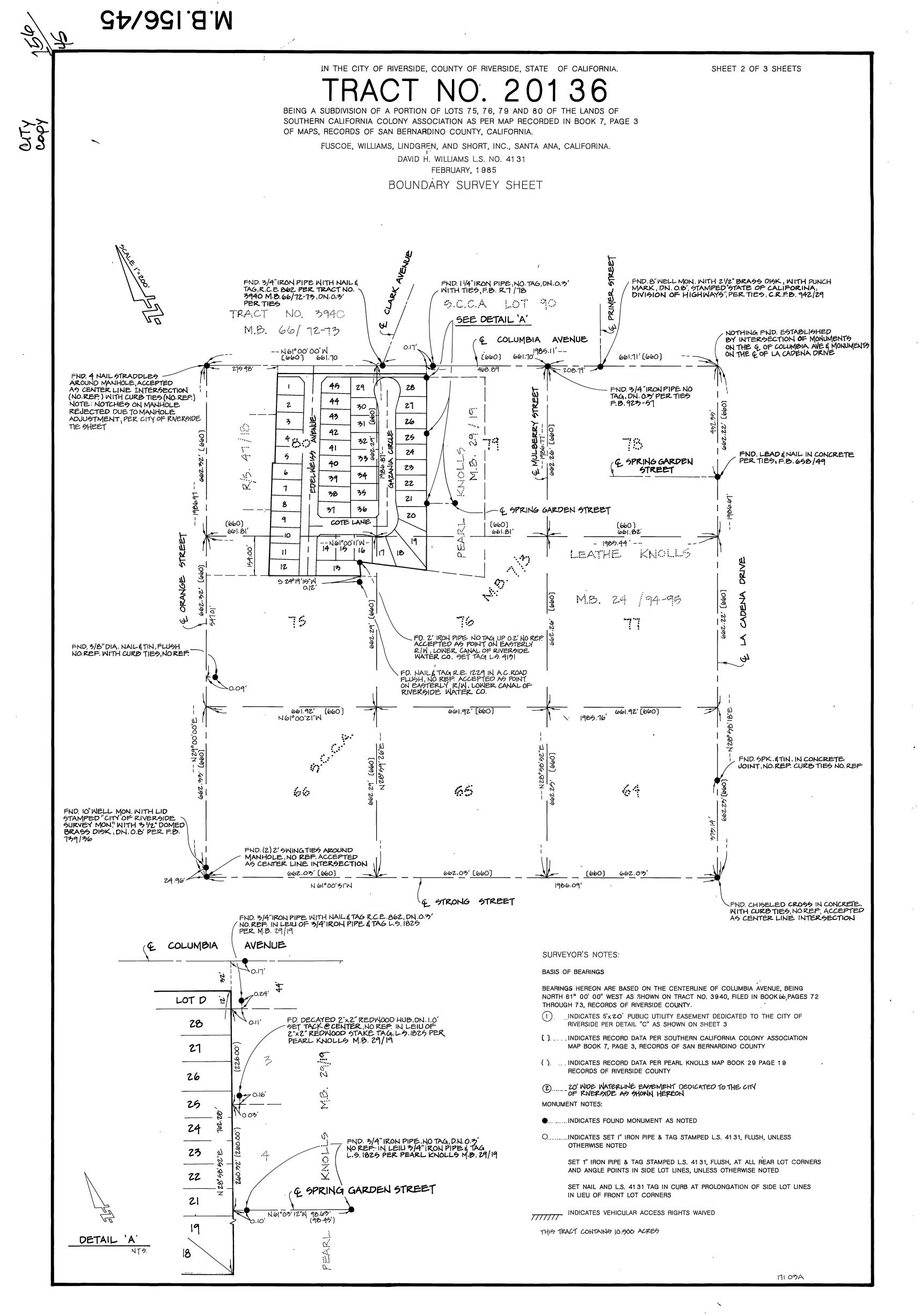
PROPERTY BUT NOT YET PAYABLE AND SAID BOND HAS BEEN DULY APPROVED BY SAID BOARD OF SUPERVISORS.

DATED MARCH 11, 1986

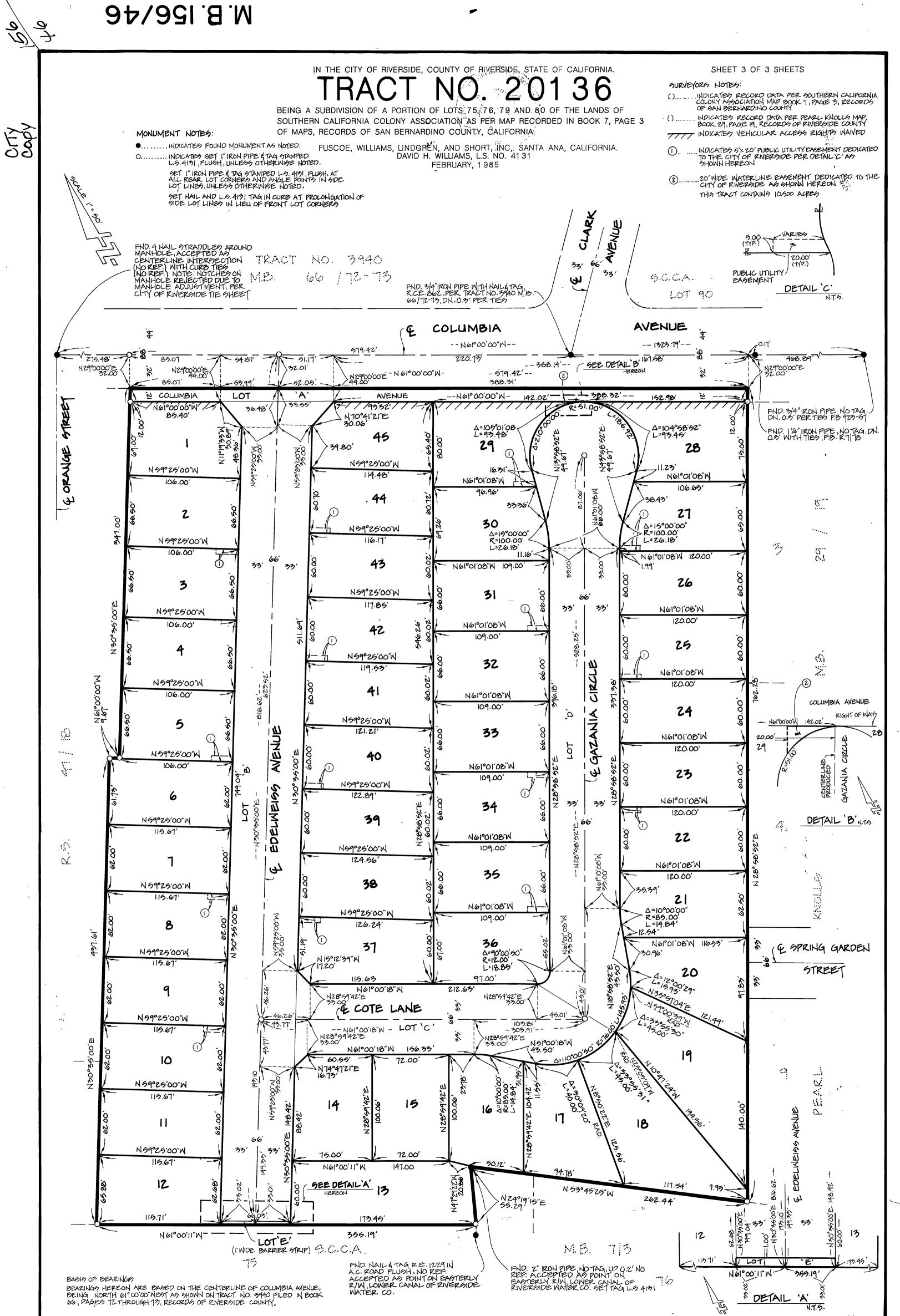
GERALD A. MALONEY CLERK OF THE BOARD OF SUPERVISORS

P. D. alm'









171.03A



1