WILLIAM E. COMERLY

207295

SUBD'N G'TEE TITLE INS. CO.

FIRSTAMERICAH

FILED BY CITY CLERK

ON THIS 27 DAY OF UNDERSIGNED, A NOTAL PERSONALLY APPEARE
PROVED TO ME ON THE TO BE THE PERSON WE AS PRESIDENT OF RO INC. , A CALIFORN THAT EXECUTED THE V TO BE THE PERSON WE ON BEHALF OF SAID CO ME THAT SAID CORPORA
I A A A A A A A A A A A A A A A A A A A

NOTARY ACKNOWLEDGEMENT STATE OF CALIFORNIA SE

SEPTEMBER, 1983, BEFORE ME, THE
RY PUBLIC IN AND FOR SAID STATE,
ED JAY A. AND REUS

personally known to me and/or BASIS OF SATISFACTORY EVIDENCE O EXECUTED THE WITHIN INSTRUMENT yal carriage estate ia corporation, the corporation WITHIN INSTRUMENT, AND KNOWN TO ME HO EXECUTED THE WITHIN INSTRUMENT RPORATION, AND ACKNOWLEDGED TO

TION EXECUTED THE SAME. MY COMMISSION EXPIRES WITHESS MY HAND AND OFFICIAL SEAL

SEPT. 28, 1986

LOTARY PUBLIC IN AND FOR SAID STATE EVELYN CHRTAIL NOTARY PUBLIC - CALIFORNIA ORANGE COUNTY

My comm. expires SEP 28, 1986

OWNERSHIP

WE HEREBY CERTIFY THAT WE ARE THE OWNERS OF OR HAVE RIGHT. TITLE OR INTEREST IN THE LAND INCLUDED WITHIN THE SUBDIVISION SHOWN ON THE ANNEXED MAP; THAT WE ARE THE ONLY PERSONS WHOSE CONSENT IS NECESSARY TO PASS A CLEAR TITLE TO SAID LAND AND WE HEREBY CONSENT TO THE MAKING AND FILING OF SAID SUB-DIVISION AND MAP AS SHOWN WITHIN THE COLORED BORDER LINE AND WE HEREBY DEDICATE FOR STREET AND PUBLIC UTILITY PURPOSES LOTS "A" THROUGH "L", INCLUSIVE AND FURTHER, THE UNDER-SIGNED OWNER HIS SUCCESSOR AND ASSIGNS IN INTEREST HEREBY RELEASE AND RELINQUISH TO THE CITY OF RIVERSIDE, A MUNICIPAL CORPORATION, ALL VEHICULAR AND PEDESTRIAN ACCESS RIGHTS APPURTENANT TO LOTS 1 THROUGH 17 INCLUSIVE THEREOF, AS SHOWN ON THE ANNEXED MAP, ON, OVER AND ACROSS Jurupa avenue adjoining said lots. We further here-BY OFFER FOR DEDICATION TO PUBLIC USE, FOR CONSTRUCTION AND MAINTENANCE OF ELECTRICAL FACILITIES THE AREA DESIGNATED AS 5'X 25' RUE. AND 5' PU.E. WE ALSO FURTHER HEREBY OFFER FOR DEDICATION TO PUBLIC USE, FOR CONSTR-UCTION AND MAINTENANCE OF SEWER FACILITIES THE AREA DESIGNATED AS "12' SEWER EASEMENT".

WE FURTHER HEREBY OFFER FOR DEDICATION FOR THE USE AND BENEFIT OF THE PUBLIC AN EASEMENT FOR RIGHT OF FLIGHT FOR THE PASSAGE OF AIRCRAFT IN THE AIR SPACE ABOVE THE SURFACE OF THE REAL PROPERTY INCLUDED WITHIN SAID SUBDIVISION SHOWN ON THE ANNEXED MAP, TOGETHER WITH THE RIGHT TO CAUSE IN SAID AIRSPACE SUCH NOISE AND EMISSION OF SUCH FUMES AS MAY BE INHERENT IN THE AIRCRAFT NOW KNOWN OR HEREAFTER USED FOR NAVIGATION OF OR FLIGHT IN THE AIR, USING SAID AIRSPACE FOR LANDING AT, TAKING OFF FROM OR OPERATION ON THE RIVERSIDE MUNICIPAL AIRPORT, HEREBY ACKNOWLEDGING THAT THE RIVERSIDE MUNICIPAL AIRPORT IS AN OPERATING AIRPORT SUBJECT TO INCREASES IN THE INTERSITY OF USE AND OPERATION, INCLUDING PRESENT AND FUTURE MOISE, DUST, SMOKE, FUMES AND OTHER RELATED

THE FOREGOING SHALL NOT BE CONSIDERED AS OTHERWISE PROHIBITING THE USE OF SAID PROPERTY FOR ANY LAWFUL PURPOSE BELOW THE MINIMUM FLIGHT ALTITUDES FOR AIRCRAFT PRESENTLY AUTHORIZED OR HEREAFTER AUTHORIZED BY THE APPROPRIATE FEDERAL AUTHORITY, PROVIDED ALL APPLICABLE FEDERAL, STATE AND LOCAL REGULATIONS PERTAINING TO BUILDING HEIGHT RESTRICTIONS

ANDREWS, DEVELOPMENT CO., A CALIFORNIA CORPORATION

PRESIDENT

19+ INTERSTATE BANK (FORMERLY UNITED CALIFORNIA BANK) A

CALIFORNIA CORPORATION, AS TRUSTEE Monia N. Kache VICE PRES.


ROYAL CARRIAGE ESTATE INC., A CALIFORNIA CORPORATION AS BENEFICIARY

NOTARY ACKNOWLEDGEMENT

STATE OF CALIFORNIA COUNTY OF ORANGE

ON THIS 27th DAY OF SEPTEMBER, 1983, BEFORE ME, THE UNDERSIGNED, A NOTARY PUBLIC IN AND FOR SAID STATE, PERSONALLY APPEARED TE. BARRETT AND SONIA H. RACHE KNOWN TO ME TO BE THE VICE PRESIDENT RESPECTIVELY OF THE GORPORATION THAT EXECUTED THE WITHIN INSTRUMENT, KNOWN TO ME TO BE THE PERSONS WHO EXECUTED THE WITHIN INSTRUMENT ON BEHALF OF THE CORPORATION THEREIN NAMED AND ACKNOWLEDGED TO ME THAT SUCH CORPORATION EXECUTED THE WITHIN INSTRUMENT PURSUANT TO ITS BY-LAWS OR A RESOLUTION OF ITS BOARD OF DIRECTORS

WITHESS MY HAND AND OFFICIAL SEAL.



NOTARY PUBLIC IN AND FOR SAID STATE MY COMMISSION EXPRES JULY 15, 1984 IN THE CITY OF RIVERSIDE, RIVERSIDE COUNTY, CALIFORNIA

BEING A SUBDIVISION OF A PORTION OF LOTS 1,2,5,6 AND "C" (JURUPA AVENUE) OF THE BIXMILL TRACT PER MAP BOOK 16, PAGES 28-30, RECORDS OF RIVERSIDE COUNTY, CALIFORNIA.

DECEMBER. 1977

ALBERT A.WEBB ASSOCIATES CIVIL ENGINEERS RIVERSIDE CALIFORNIA

CITY ENGINEER'S CERTIFICATE

I HEREBY CERTIFY THAT I HAVE EXAMINED THE WITHIN MAP; THAT THE SUBDIVISION SHOWN HEREON IS SUBSTANTIALLY THE SAME AS IT APPEARED ON THE TENTATIVE MAP OF TRACT Nº 7110 , WHICH WAS APPROVED BY THE RIVERSIDE CITY PLANNING COMMISSION ON JUNE, 23, 1977, AND ANY APPROVED ALTERATIONS THEREOF That all provisions of the subdivision Map act (DNISION 2 OF TITLE 7 OF THE CALIFORNIA GOVERNMENT CODE) AND OF TITLE 18 OF THE RIVERSIDE MUNICIPAL CODE APPLICABLE AT THE TIME OF THE APPROVAL OF THE TENTATIVE MAP HAVE BEEN COMPLIED WITH; THAT I AM SATISFIED THAT THE MAP IS TECHNI-CALLY CORRECT; THAT THE EASEMENTS FOR SEWERS AND DRAINAGE FACILITIES AS SHOWN ON THE MAP HAVE BEEN APPROV-ED: THAT PLANS FOR DRAINS, DRAINAGE WORKS, AND SEWERS SUFFICIENT TO PROTECT ALL LOTS IN THE SUBDIVISION FROM FLOOD HAVE BEEN APPROVED; THAT A COMPLETE SET OF PLANS COVERING ALL IMPROVEMENTS HAS BEEN FILED WITH THE PUBLIC WORKS DEPARTMENT AND THAT THE SAME HAVE BEEN CHECKED AND APPROVED; AND THAT ALL IMPROVEMENTS HAVE BEEN COM-PLETED IN ACCORD WITH THE APPROVED PLANS OR THAT THE SUBDIVIDER HAS ENTERED INTO AN AGREEMENT WITH THE CITY OF IZIVERSIDE COVEIZING COMPLETION OF ALL IMPROVEMENTS AND SPECIFYING THE TIME FOR COMPLETING THE SAME.

ROBERT C. WALES R.C.E. 18793 DIRECTOR OF PUBLIC WORKS

UTILITIES CERTIFICATE

I HEREBY CERTIFY THAT THE SUBDIVIDER, NAMED ON THIS MAP HAS DEPOSITED WITH THE CITY OF RIVERSIDE PUBLIC UTILITIES DEPART-MENT SUFFICIENT FUNDS OR MADE THE REQUIRED ARRANGEMENTS AND PROVISIONS FOR THE INSTALLATION OF WATER AND ELECTRIC facilities necessary to proyide service to all parcels as SHOWN ON THIS MAP; AND THAT ALL PUBLIC UTILITY EASEMENTS SHOWN ARE SUFFICIENT FOR ALL REQUIREMENTS OF THE ELECTRIC AND WATER DIVISIONS OF THE DEPARTMENT OF PUBLIC UTILITIES OF THE CITY OF TRIVERGIDE.

DATED Sept 29 , 1983

FRED KRAY DIRECTOR OF PUBLIC UTILITIES

BY: Fred Kran

CITY TREASURER

I HEREBY CERTIFY THAT ACCORDING TO THE RECORDS OF THIS OFFICE AS OF THIS DATE, THE REAL PROPERTY SHOWN ON THIS MAP IS NOT BUBLIECT TO ANY SPECIAL ASSESSMENTS, BONDS AND/OR LIENS WHICH HAVE NOT BEEN PAID IN FULL. THIS CERTIficate does not include any special assessments, the bonds of which have not become a lien upon said property,

H.E. BREWER, CITY TREASURER

en and process THE RESERVE TO SERVE

SOIL REPORT

A PRELIMINARY SOIL REPORT WAS PREPARED ON THE SIGT DAY OF JANHARY, 1977, AS REQUIRED BY THE HEALTH AND SAFETY CODE OF CALIFORNIA. SECTION 17953: BY C.H.J. MATERIALS LABORATORY, INC.

CITY CLERK'S CERTIFICATE

RESOLVED: THAT THIS MAP CONSISTING OF FOUR (4) SHEETS BE AND THE SAME IS HEREBY ACCEPTED AS THE FINAL MAP OF TRACT Nº 7110-1 , AND THE STREETS AND EASEMENTS ARE HEREBY ACCEPTED AS PUBLIC STREETS AND EASEMENTS, EXCEPT LOTS "G" "H", "I"E "J" WHICH ARE ACCEPTED AS " I' BARRIER STRIPS" TO DENY ACCESS FROM ADJOINING PRIVATE PROPERTY TO LOTS "A", "B", "E", "F"E"k", AND THE CITY CLERK, IS HEREBY AUTHORIZED AND DIRECTED TO ATTEST SAID MAP BY SIGNING HER NAME THERETO AS CITY CLERK OF THE CITY OF RIVERSIDE, STATE OF CALIFORNIA, AND AFFIX THE OFFICIAL SEAL OF SAID CITY THERETO.

I HEREBY CERTIFICATION THE FOREGOING RESOLUTION WAS ACCEPTED BY THE MAYOR AND COLLICIL OF THE CITY OF RIVERBIDE THIS 4th DAY

OF October & > 83. ALICE A. HARE CITY CLERK OF THE CITY OF RIVERSIDE TAX COLLECTOR FRSIDE

I HEREBY CERTIFY THAT ACCORDING TO THE RECORDS OF THIS OFFICE AS OF THIS DATE, THERE ARE NO LIENS AGAINST THE REAL PROPERTY SHOWN ON THE ANNEXED MAP FOR UNPAID STATE, COUNTY, MUNICIPAL, OR LOCAL TAXES OR SPECIAL ASSESSMENTS COLLECTED AS TAXES.

DATED 9-28 ,1983

R. WAYHE WATTS COUNTY TAX COLLECTOR

TAX BOND

I HEREBY CERTIFY THAT A BOND IN THE SUM OF executed and filed with the board of supervisors of the COUNTY OF RIVERSIDE, CALIFORNIA, CONDITIONED UPON THE PAYMENT OF ALL TAXES, STATE, COUNTY, MUNICIPAL, OR LOCAL, AND ALL SPECIAL ASSESSMENTS COLLECTED AS TAXES WHICH AT THE TIME OF FILING of this map with the county decorder are a lien against said PROPERTY BUT NOT YET PAYABLE AND SAID BOND HAS BEEN DULY APPROVED BY SAID BOARD OF SUPERVISORS.

, P

GERALD A. MALOHEY CLERK OF THE BOARD OF SUPERVISORS

57	:			
	•-		_	

ENGINEER'S CERTIFICATE

I HEREBY CERTIFY THAT I AM A REGISTERED CIVIL ENGINEER OF THE STATE OF CALIFORNIA, AND THAT THIS MAP CONSISTING OF FOUR (4) SHEETS CORRECTLY REPRESENTS A TRUE AND COMPLETE SURVEY MADE UNDER MY SUPERYISION DURING AUGUST ,1977; THAT ALL MONUMENTS OF THE CHARACTER AND LOCATION SHOWN HEREON ARE IN PLACE OR WILL BE IN PLACE WITHIN (1) YEAR FROM THE RECORDING DATE OF THIS MAP; AND THAT GAID MONUMENTS ARE SUFFICIENT TO enable the survey to be retraced.

DATED_N	8 101	,1977
---------	-------	-------

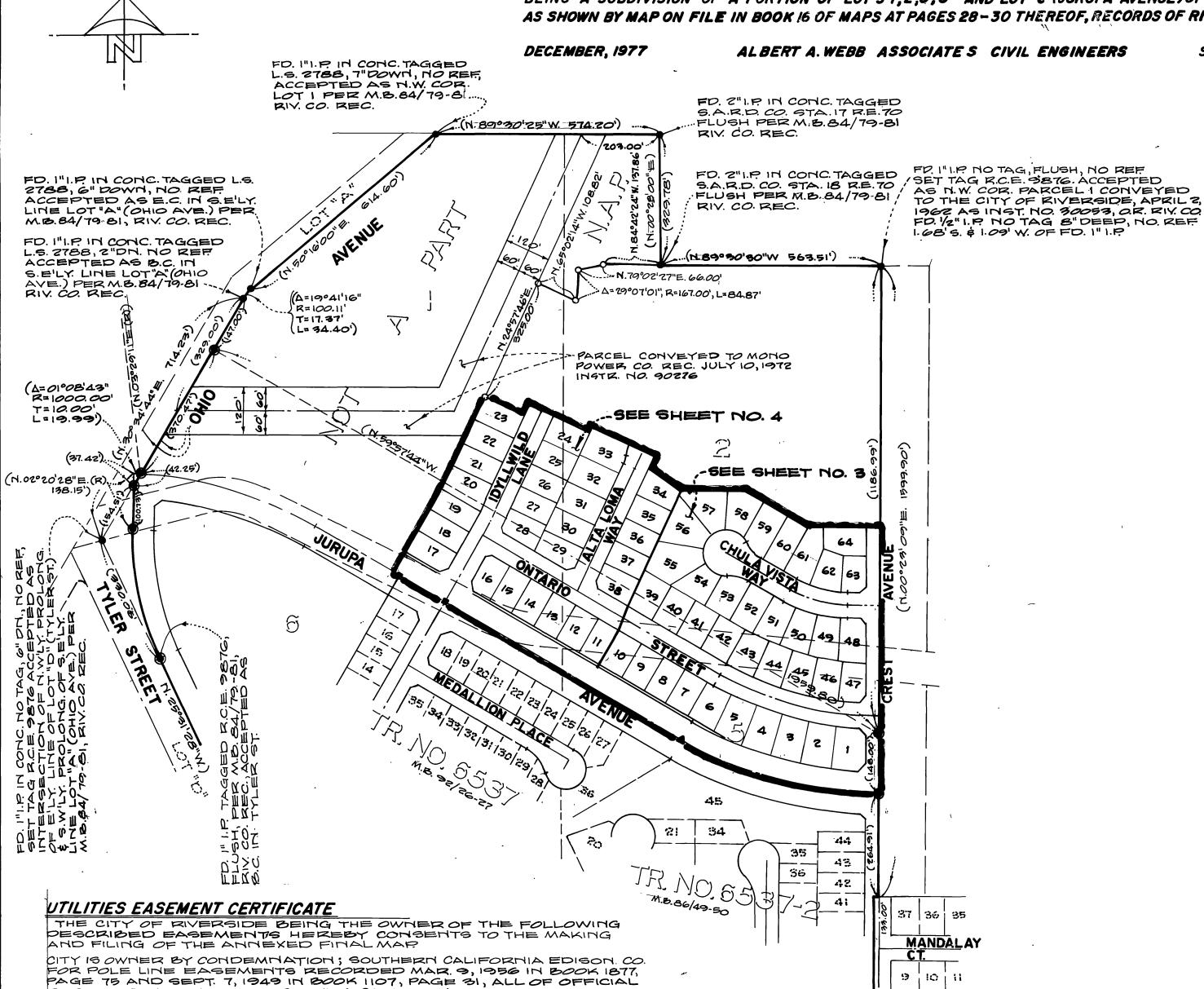
ERNEST N. WESS, R.C.E. 9876

Br: aut M. Well

BEING A SUBDIVISION OF A PORTION OF LOT'S 1,2,5,6 AND LOT"C"(JURUPA AVENUE) OF THE BIXMILL TRACT AS SHOWN BY MAP ON FILE IN BOOK 16 OF MAPS AT PAGES 28 - 30 THEREOF, RECORDS OF RIVERSIDE CO., CALIFORNIA.

ALBERT A. WEBB ASSOCIATES CIVIL ENGINEERS

SCALE: 1'-200'



RECORDS OF RIVERSIDE COUNTY, CALIFORNIA. SAID EASEMENT

FRED KRAY

DIRECTOR OF PUBLIC UTILITIES

CANNOT BE LOCATED FROM THE RECORDS

ENGINEER'S NOTES

- BASIS OF BEARINGS IS THE CENTERLINE OF JURUPA AVENUE TAKEN AS N. 59°57'44"W. AS SHOWN BY MAP ON FILE IN MAP BOOK 92, PAGES 26-27, DIVERSIDE COUNTY RECORDS.
- 2. FOUND MONUMENTS AS NOTED AT ALL POINTS SHOWN THUS .
- 3. SET I' IRON PIPE TAGGED R.C.E. 11842 , FLUSH, AT ALL POINTS SHOWN THUS 0 .
- 4. SET "SURE FIRE" STUDS TAGGED R.C.E. 11842 IN TOP OF curb at all side lot lines projected.
- 5. THIS TRACT CONTAINS 16.73 ACRES.
- 6. AKEA ALONG JURUPA AVENUE SHOWN THUS 1/1/1/1/ INDICATES VEHICULAR AND PEDESTRIAN ACCESS WAIVED
- 7. SET I" IRON PIPE TAGGED R.C.E. 11842 FLUSH AT ALL REAR LOT CORNERS, CORNER CUTBACKS AND ANGLE POINTS, EXCEPT LOTS ! THROUGH IT INCLUSIVE, SET NAIL AND TAG R.C.E. 11842 ON INSIDE FACE OF BLOCK WALL, ONE FOOT ABOVE FINISH GRADE, IN LIEU OF I"IRON PIPE AT REAR LOT CORNERS.
- 8. -- INDICATES FOUND I" I.P. TAGGED R.C.E. 9876, FLUSH PER M.B. 92/26-27.
- 9. INDICATES FOUND I" I.P. TAGGED R.C.E. 9876, FLUSH PER M.B. 86/49-50.
- 10. INDICATES FOUND I"I.P. TAGGED R.C.E. 9876, FLUSH PER M.B. 84/79-81
- 11. ()INDICATES RECORD BEARINGS AND DISTANCES PER M.B. 84/79-81.

SIGNATURE OMISSIONS

PURSUANT TO SECTION 66436 (C)(I) OF THE SUBDIVISION MAP ACT, THE SIGNATURES OF THE FOLLOWING HAVE DEEN OMITTED:

AN EASEMENT FOR THE HEREINAFTER SPECIFIC PURPOSE AND INCIDENTAL PURPOSES, IN FAVOR OF MONO POWER COMPANY, A CORPORATION, IN INSTRUMENT RECORDED JULY 3, 1972 AS INSTRUMENT NO. 87312 OF OFFICIAL RECORDS OF RIVERSIDE COUNTY, CALIFORNIA.
SAID EASEMENT IS FOR ROADS, INGRESS AND EGRESS, AND CANNOT BE LOCATED FROM THE RECORDS.

NOTARY ACKNOWLEDGEMENT

STATE OF CALIFORNIA) 6.5.

ON THIS 27 DAY OF SEPTEMBER, 1983, BEFORE ME, THE UNDERSIGNED, A NOTARY PUBLIC IN AND FOR SAID STATE, PERSONALLY APPEARED J.A. ANDREWS, KNOWN TO ME TO BE THE PRESIDENT OF THE CORPORATION THAT EXECUTED THE WITHIN INSTRUMENT, AND KNOWN TO ME TO BE THE PERSON WHO EXECUTED THE WITHIN INSTRUMENT ON BEHALF OF THE CORPORATION THEREIN NAMED, AND ACKNOWLEDGED TO ME. THAT SUCH CORPORATION EXECUTED THE WITHIN INSTRUMENT PURSUANT TO ITS BY-LAWS OR A RESOLUTION OF ITS BOARD OF DIRECTORS.

WITHESS MY HAND AND OFFICIAL SEAL

HOTARY PUBLIC IN AND FOR SAID STATE MY COMMISSION EXPIRES SEPT. 28, 1986

The second section of the second "C'AL SEAT E. FLYN CURTALE NOTES - BLU - CALIFORNIA WANE COUNTY My colum, equies SEP 78, 1986

<u>HOTE:</u> SEE SHEET HO. 1

(1 BARRIER STRIP)

4=632≥1" __L°30.47

.. 4=29°39'0T'

VISTA

109.47

34

M.B.

N.72°01'34"W.

49.95

FO. 1" I.P. TAGGED R.C.E., 9876, FLUSH. ACCEPTED AS N.W.

COR. PARCEL 1 CONVEYED TO

COIZ. PARCEL I CONVEYED TO
CITY OF RIVERSIDE, APRIL 2,
1962 AS INSTR. Nº 30053, O.R.
RIV. CO. & FD. 1/2" 1.P., NO TAG,
8" DEEP, NO REF. 1.68 9. 6-1.09" W.
OF FD. 1" 1.P., BOTH PER. M.B. 84/
79-81, RIV. CO. RECORDS.



SHEET 3 OF 4 SHEETS

SCALE . 1" = 50'

VIN THE CITY OF RIVERSIDE, RIVERSIDE COUNTY, CALIFORNIA

TRACT NO. 7110-1

AND "C" (JURUPA AVENUE) OF THE BIXMILL TRACT

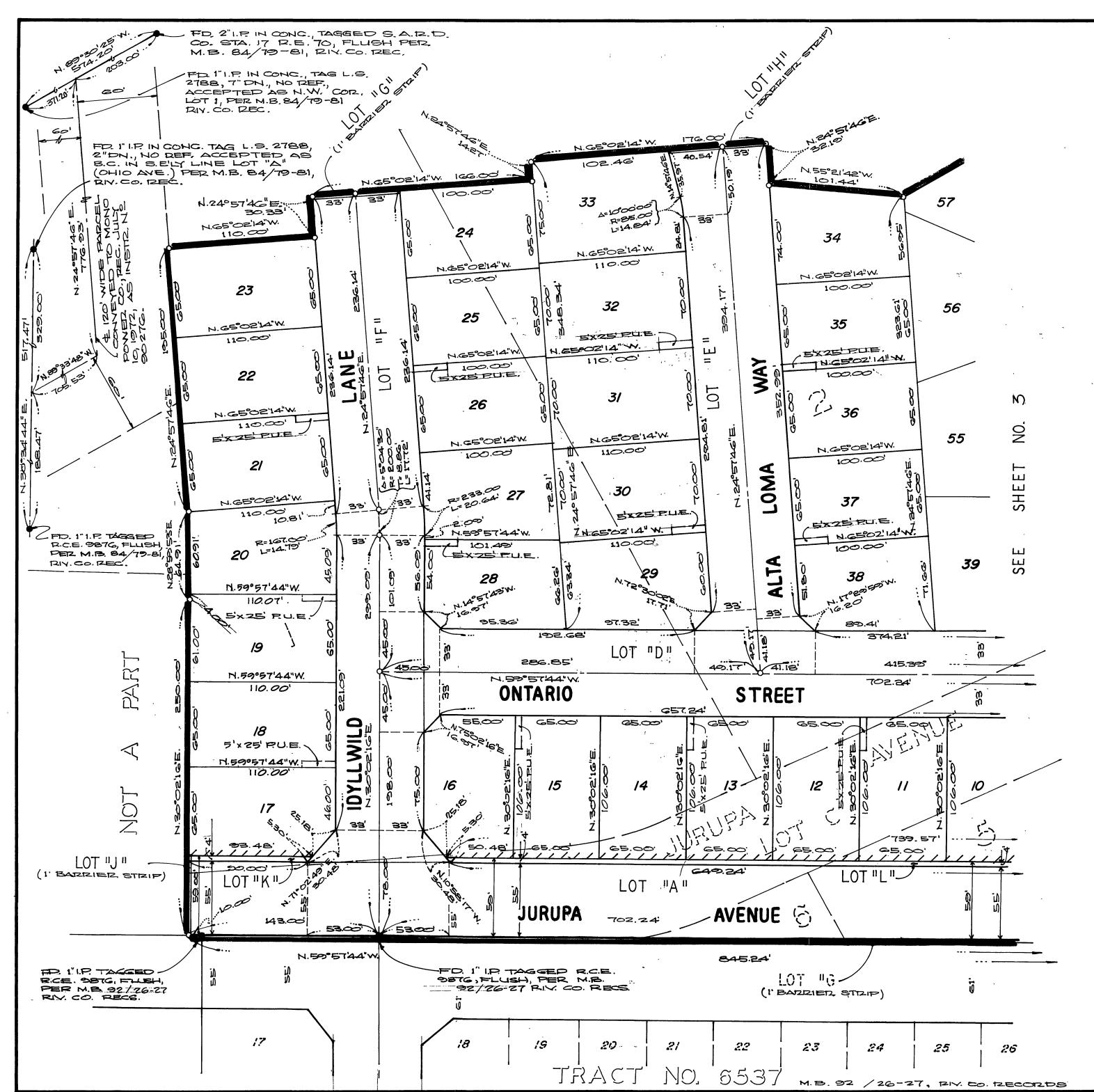
ALBERT A. WEBB ASSOCIATES-CIVIL ENGINEERS RIVERSIDE , CALIFORNIA

PER MAP BOOK 16, PAGES 28-30, RECORDS OF

RIVERSIDE COUNTY, CALIFORNIA.

DECEMBER, 1977

BEING A SUBDIVISION OF A PORTION OF LOTS 1,2,5,6,



SHEET 4 OF 4 SHEETS

IN THE CITY OF RIVERSIDE, RIVERSIDE COUNTY, CALIFORNIA

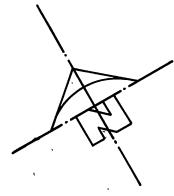
TRACT NO. 7110-1

BEING A SUBDIVISION OF A PORTION OF LOTS 1,2,5,6, AND "C" (JURUPA AVENUE) OF THE BIXMILL TRACT PER MAP BOOK 16, PAGES 28-30, RECORDS OF RIVERSIDE COUNTY, CALIFORNIA.

DECEMBER, 1977

SCALE • 1" = 50'

ALBERT A. WEBB ASSOCIATES-CIVIL ENGINEERS
RIVERSIDE, CALIFORNIA



ENGINEER'S NOTES

- 1. Basis of Bearings is the Centerline of Jurupa avenue taken as N.59°5744"W. as shown by Map on File In Map Book 92, pages <u>26-27</u>, riverside county records.
- E. FOUND MONUMENTS AS NOTED AT ALL POINTS SHOWN THUS .
- 3. SET I'IRON PIPE TAGGED RCE, 11842, FLUSH, AT ALL POINTS SHOWN THUS 0.
- 4. SET "SURE FIRE" STUDS TAGGED R.C.E.
 11842 IN TOP OF CURB AT ALL SIDE LOT
 LINES PROJECTED.
- 5. THIS TRACT CONTAINS 16.73 ACRES.
- 6. AREA ALONG JURUPA AVENUE SHOWN THUS //////INDICATES VEHICULAR, AND PEDESTIZIAN ACCESS WAIVED.
- 7. SET I"IRON PIPE TAGGED R.C.E. 11842 FLUSH ATALL REAR LOT CORNERS, CORNER CUT-BACKS AND ANGLE POINTS, EXCEPT LOTS I THROUGH IT INCLUSIVE, SET HAIL AND TAG R.C.E. 11842 ON INSIDE FACE OF BLOCK WALL, ONE FOOT ABOVE FINISH GRADE, IN LIEU OF I"IRON PIPE AT REAR LOT CORNERS.
- 8. INDICATES FOUND I" I.P. TAGGED R.C.E. 9876, FLUSH, PER M.B. 92/26-27.
- 9. Indicates found 1º 1.P. Tagged R.C.E. 9876, Flush, Per M.B. 86/49-50.
- 10-1- INDICATES FOUND I"I.P. TAGGED R.C.E. 9876, FLUSH, PER M.B. 84/79-81.
- 11.() INDICATES RECORD BEARINGS AND DISTANCES PER M.B. 84/79-81.

77-56