IN THE CITY OF RIVERSIDE, RIVERSIDE COUNTY, CALIFORNIA CT NIO 941

BEING A SUBDIVISION OF A PORTION OF LOTS 9, 10 AND 12 OF TEQUESQUITE HEIGHTS PER MAP BOOK IO PAGE 31, RECORDS OF RIVERSIDE COUNTY, CALIFORNIA AND A PORTION OF SECTION 1, T.3S., R.5W., S.B.B. & M.

> AUGUST I981 ALBERT A.WEBB ASSOCIATES CIVIL ENGINEERS RIVERSIDE CALIFORNIA

OWNERSHIP

WE HEREBY CERTIFY THAT WE ARE THE OWNERS OF OR HAVE RIGHT, TITLE OR INTEREST IN THE LAND INCLUDED WITHIN THE SUBDIVISION SHOWN ON THE ANNEXED MAP; THAT WE ARE THE ONLY PERSONS WHOSE CONSENT IS NECESSARY TO PASS & CLEAR TITLE TO SAID LAND AND WE HEREBY CONSENT TO THE MAKING AND FILING OF SAID SUB-DIVISION AND MAP AS SHOWN WITHIN THE COLORED BORDER LINE .

ABS DEVELOPMENT INC., a Calif. corp. <u>A.C. Nejedly</u> Pres. Bernard R. Hodowski Vice Pres. SAFECO TITLE INSURANCE COMPANY, a Calif. corp. formerly Security Title Insurance Company, a corp. as trustee

- Stott B. Unills - Robert L. Davin accistant Via President - lisst. Sect.

NOTARY ACKNOWLEDGEMENT State of California 355 County of Riverside

On this <u>7th</u> day of <u>Feb.</u> 1982 before me, the undersigned, a Notary Public in and for said State, personally appeared A.C. Nejedly known to me to be the President and Bernard R. Hodowski known to me to be the Vice President of the corporation that executed the within instrument on behalf of said corporation, therein named, and acknowledged to me that such corporation executed the within instrument pursuant to its by-laws or a resolution of its board of directors. Witness my hand and official seal.

ODDICINT DE AL	Loretta E. Morman
OFFICIAL SEAL	Notary Pubic in and for said State
RIVERSIDE COUNTY My comm. expires FEB 25, 1985	My commission expires <u>Feb. 25, 1985</u>


NOTARY ACKNOWLEDGEMENT

State of California S.S.

County of Riverside S.S. On this <u>3</u>^N day of <u>August</u> 1982 before me, the undersigned a Notary Public in and for said State, personally appeared <u>Scott B. Mills</u> known to me to be the <u>Assi Vice</u> <u>Res.</u> and <u>Robert L. Duvis</u> known to me to be the <u>Assi Secretary</u> of the corporation that executed the within instrument on behalf of said corporation therein named, and acknowledged to me that such corporation executed the within instrument pursuant to its by laws or a resolution of its board of directors.

Witness my hand and official dealy Burness my hand and official dealy Notary Public in and for said State

My commission expires _ 8-11-85



CITY ENGINEER'S CERTIFICATE

I HEREBY CERTIFY THAT I HAVE EXAMINED THE WITHIN MAP; THAT RESOLVED: THAT THIS MAP CONSISTING OF TWO (2) SHEETS THE SUBDIVISION SHOWN HEREON IS SUBSTANTIALLY THE SAME AS BE AND THE SAME IS HEREBY ACCEPTED AS THE FINAL MAP OF TRACT IT APPEARED ON THE TENTATIVE MAP OF TRACT Nº 9419 , WHICH Nº 9419, AND THE CITY CLERK IS HEREBY AUTHORIZED AND DIRECTED TO ATTEST SAID MAP BY SIGNING HER NAME THERETO AS CITY CLERK OF THE CITY OF WAS APPROVED BY THE RIVERSIDE CITY PLANNING COMMISSION ON MARCH 17 1977, AND ANY APPROVED ALTER ATIONS THEREOF. RIVERSIDE, STATE OF CALIFORNIA, AND AFFIX THE THAT ALL PROVISIONS OF THE SUBDIVISION MAP ACT OFFICIAL SEAL OF SAID CITY THERETO. (DNISION 2 OF TITLE 7 OF THE CALIFORNIA GOVERNMENT CODE) I HEREBY CERTIFY THAT FOREGOING RESOLUTION WAS ACCEPTED BY THE MAYOR AND COUNCIL OF THE CITY OF RIVERSIDE THIS 17th DAY OF August 1982. AND OF TITLE 18 OF THE RIVERSIDE MUNICIPAL CODE APPLICABLE AT THE TIME OF THE APPROVAL OF THE TENTATIVE MAP HAVE BEEN COMPLIED WITH; THAT I AM SATISFIED THAT THE MAP IS TECHNI-CALLY CORRECT; THAT THE EASEMENTS FOR SEWERS AND DDAINAGE FACILITIES AS SHOWN ON THE MAP HAVE BEEN APPROV-ED; THAT PLANS FOR DRAINS, DRAINAGE WORKS, AND SEWERS SUFFICIENT TO PROTECT ALL LOTS IN THE SUBDIVISION FROM ALICE A. HARE FLOOD HAVE BEEN APPROVED; THATA COMPLETE SET OF PLANS CLERK OF THE CITY OF RIVERSIDE COVERING ALL IMPROVEMENTS HAS BEEN FILED WITH THE FUBLIC. WORKS DEPARTMENT AND THAT THE SAME HAVE BEEN CHECKED Plie. A Han AND APPIZOVED; AND THAT ALL IMPROVEMENTS HAVE BEEN COM-PLETED IN ACCORD WITH THE APPROVED PLANS OR THAT THE TAX COLLECTOR SUBDIVIDER. HAS ENTERED INTO AN AGREEMENT WITH THE CITY OF RIVERSIDE COVERING COMPLETION OF ALL IMPROVEMENTS AND SPECIFYING THE TIME FOR COMPLETING THE SAME. AS OF THIS DATE, THERE ARE NO LIENS AGAINST THE REAL PROPERTY

DATED : AUGUST 319,1982

UTILITIES CERTIFICATE

I HEREBY CERTIFY THAT THE SUBDIVIDER NAMED ON THIS MAP HAS DEPOSITED WITH THE CITY OF RIVERSIDE PUBLIC UTILITIES DEPART-MENT SUFFICIENT FUNDS OR MADE THE REQUIRED ARRANGEMENTS AND PROVISIONS FOR THE INSTALLATION OF WATER AND ELECTRIC FACILITIES NECESSARY TO PROVIDE SERVICE TO ALL PARCELS AS SHOWN ON THIS MAP; AND THAT ALL PUBLIC UTILITY EASEMENTS SHOWN ARE SUFFICIENT FOR ALL REQUIREMENTS OF THE ELECTRIC AND WATER DIVISIONS OF THE DEPARTMENT OF FUBLIC UTILITIES OF THE CITY OF RIVERBIDE.

DATED JULY 30, 1982

CITY TREASURER

I HEREBY CERTIFY THAT ACCORDING TO THE RECORDS OF THIS OFFICE AS OF THIS DATE, THE REAL PROPERTY SHOWN ON THIS MAP IS NOT SUBJECT TO ANY SPECIAL ASSESSMENTS, BONDS AND/OR LIENS WHICH HAVE NOT BEEN PAID IN FULL. THIS CERTI-FICATE DOES NOT INCLUDE ANY SPECIAL ASSESSMENTS, THE BONDS OF WHICH HAVE NOT BECOME A LIEN UPON SAID PROPERTY.

DATED May 2 (, 19 82

SOIL REPORT

A PRELIMINARY SOIL REPORT WAS PREPARED ON THE 12" DAY OF JULY, 1977 , AS REQUIRED BY THE HEALTH AND SAFETY CODE OF CALIFORNIA, SECTION 17953: BY C.H.J. MATERIALS LABORATORY, INC. JOB Nº 2668-3.

 \leq 26

ROBERT C. WALES, R.C.E. 18793 DIRECTOR OF PUBLIC WORKS

Toput C. Walis

EVERETT C. ROSS DIRECTOR OF PUBLIC LITILITIES

BY: Yon Campbell for E.C. Ross

H.E. BREWER, CITY TREASURER

BY: AE Brenn

C.1735 COP3
SHEET OF 2 SHEETS
[] [] [] [] [] [] [] [] [] [] [] [] [] [] [] [] []
AT 12:30, P. M.
William E. Conerly County Recorder
Br: Dellin an Stogen
FEE F8.0
Ne 145480
FILED BY CITY CLERK

CITY CLERK'S CERTIFICATE

SUBD'N G'THE FIRST AMERICAN TITLE INS. CO.

I HEREBY CERTIFY THAT ACCORDING TO THE RECORDS OF THIS OFFICE SHOWN ON THE ANNEXED MAP FOR UNPAID STATE, COUNTY, MUNICIPAL, OR LOCAL TAXES OR SPECIAL ASSESSMENTS COLLECTED AS TAXES, EXCEPT TAXES AND SPECIAL ASSESSMENTS COLLECTED AS TAXES THAT ARE NOW A LIEN BUT ARE NOT YET PAYABLE, WHICH ARE ESTIMATED TO BE \$ 300.00

DATED 5-24 ,1982

COUNTY TAX COLLECTOR BY: harry mouly

DONNA BOUER BABCOCK

TAX BOND

I HEREBY CERTIFY THAT & BOND IN THE SUM OF \$300.00 HAS BEEN EXECUTED AND FILED WITH THE BOARD OF SUPERVISORS OF THE COUNTY OF RIVERSIDE, CALIFORNIA, CONDITIONED UPON THE PAYMENT OF ALL TAXES, STATE, COUNTY, MUNICIPAL, OR LOCAL, AND ALL SPECIAL ASSESSMENTS COLLECTED AS TAXES WHICH AT THE TIME OF FILING OF THIS MAP WITH THE COUNTY RECORDER ARE A LIEN AGAINST SAID PROPERTY BUT NOT YET PAYABLE AND SAID BOND HAS BEEN DULY Approved by said board of supervisors.

DATED 8-3,19 82

Gerald A. Maloney Clerk of the Board of Supervisors

Br: Manay Domins

ENGINEER'S CERTIFICATE

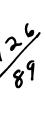
I HEREBY CERTIFY THAT I AM A REGISTERED CIVIL ENGINEER OF THE STATE OF CALIFORNIA, AND THAT THIS MAP CONSISTING OF TWO (2) SHEETS CORRECTLY REPRESENTS A TRUE AND COMPLETE SURVEY MADE UNDER MY SUPERVISION DURING FEBRUARY, 1979 ; THAT ALL MONUMENTS OF THE CHARACTER AND LOCATION SHOWN HEREON ARE IN PLACE OR WILL BE IN PLACE WITHIN (1) YEAR FROM THE RECORDING DATE OF THIS MAP; AND THAT GAID MONUMENTS ARE SUFFICIENT TO ENABLE THE SURVEY TO BE RETRACED.

DATED AUGUST 17, 1981

ERNEST N. WEBB, R.C.E. 9876

BY: that N. Walt 1022/228

80-220

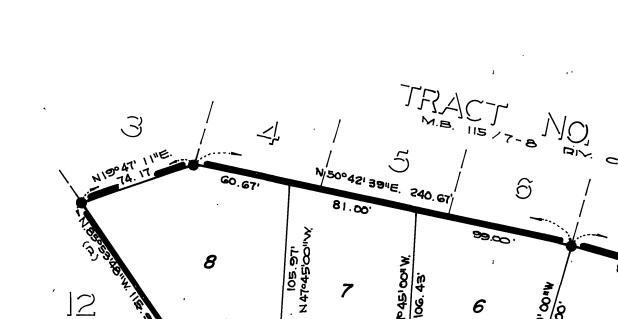


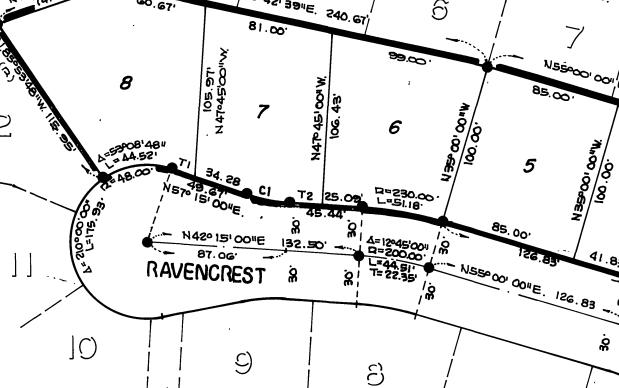


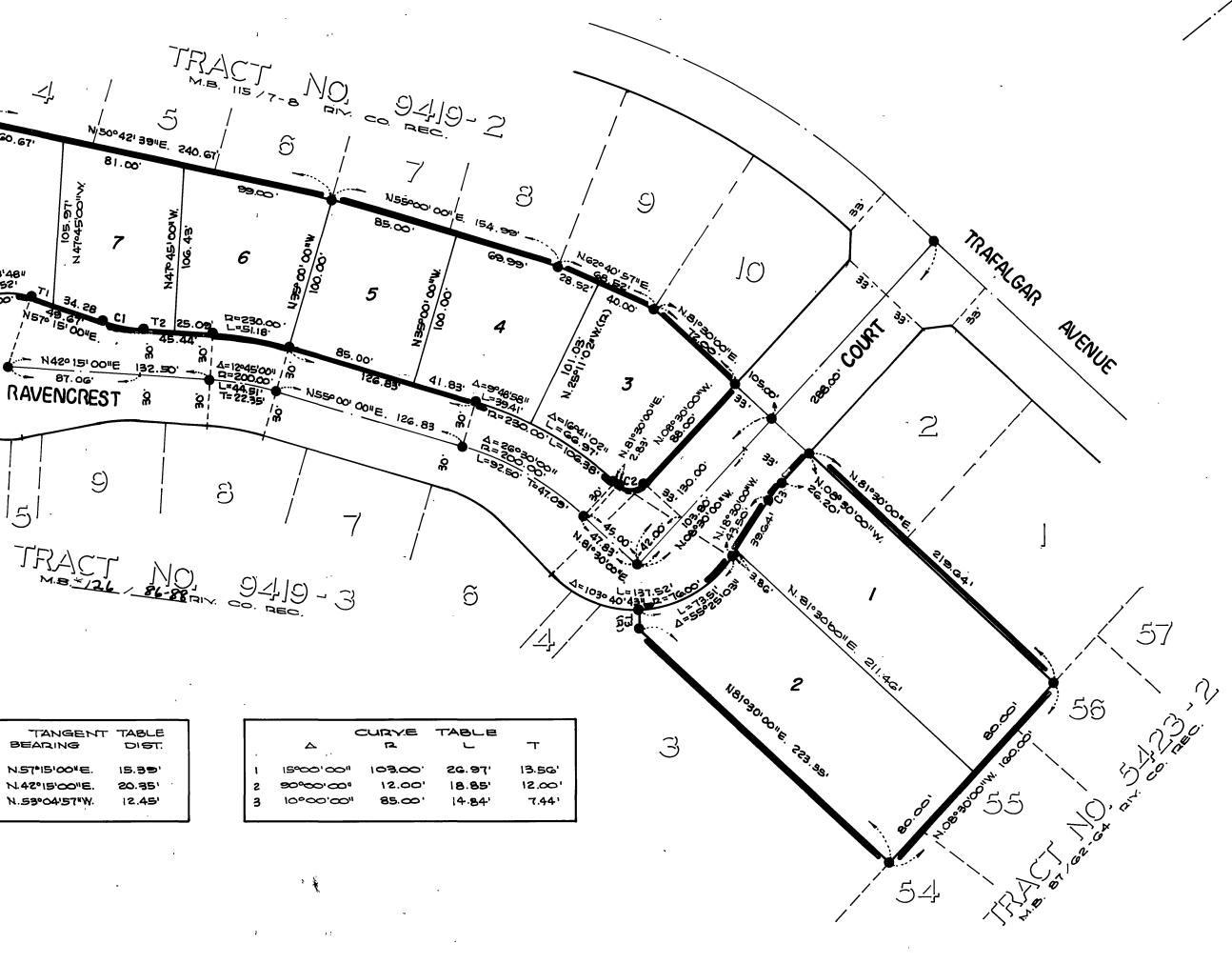
ENGINEER'S NOTES

- I. BASIS OF BEARINGS IS THE CENTERLINE OF RAVENCREST COURT TAKEN AS N.08°30'00"W. AS SHOWN BY MAP ON FILE IN BOOK *_126 of MAPS, AT PAGES 86 AND 88 THEREOF, RECORDS OF RIVERSIDE CO. CALIF.
- DENOTES FOUND I" IDON PIPE TAGGED R.C.E. DETG, FLUSH, PER M.B. 4/26 / 86.88 RIV. CO. RECS., UNLESS OTHERWISE 2. NOTED.
- SET IN IRON PIPE TAGGED R.C.E. 9876, FLUSH, AT ALL REAR 3. LOT CORNERS AND ANGLE POINTS IN SIDE LOT LINES, UNLESS OTHERWISE NOTED.
- SET STEEL PIN IN TOP OF CURB TAGGED R.C.E. 9876 FOR SIDE LOT LINES PROJECTED.
- THIS TRACT CONTAINS 2.07 ACRES GROSS. 5.









TANGENT	TABLE		•	CURY
BEARING	DIST.		A , :	R
N.57*15'00"E.	15.39'	1	15°00'00"	103.00
N.42°15'00"E.	20.35'	2	$\infty \infty \infty$	12.00
N.53°04'57"W.	12.45	3	10°00'00"	85.0

M.B. 126

1-

00

CITY'S COPS

SHEET 2 OF 2 SHEETS

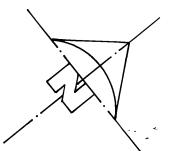
IN THE CITY OF RIVERSIDE, RIVERSIDE COUNTY, CALIFORNIA TRACT NO. 9419

BEING A SUBDIVISION OF A PORTION OF LOTS 9, 10 AND 12 OF TEQUESQUITE HEIGHTS PER MAP BOOK IO PAGE 31, RECORDS OF RIVERSIDE COUNTY, CALIFORNIA AND A PORTION OF SECTION I, T.3S., R.5W., S.B.B. & M.

ALBERT A. WEBB ASSOCIATES - CIVIL ENGINEERS RIVERSIDE, CALIFORNIA

AUGUST 1981

SCALE : 1"= 60'



1022/228

80.550

