UTILITIES EASEMENT

THE CITY OF RIVERSIDE BEING THE OWNERS OF THE FOLLOWING DESCRIBED EASEMENTS HEREBY CONSENTS TO THE MAKING AND FILING OF THE ANNEXED FINAL MAP

AN EASEMENT FOR WATERLINES FACILITIES, BY DEED RECORDED OCTOBER 26, 1973 AS INST. Nº 140 665, RECORDS OF RIVERSIDE COUNTY.

> EVERETT C. ROSS DIRECTOR OF PUBLIC UTILITIES

DATED: July 30 1982 BY: You Campbell for E.C. Ross

OWNERSHIP

WE HEREBY CERTIFY THAT WE ARE THE OWNERS OF OR HAVE RIGHT. TITLE OR INTEREST IN THE LAND INCLUDED WITHIN THE SUBDIVISION SHOWN ON THE ANNEXED MAP; THAT WE ARE THE ONLY PERSONS WHOSE CONSENT IS NECESSARY TO PASS & CLEAR TITLE TO SAID LAND AND WE HEREBY CONSENT TO THE MAKING AND FILING OF SAID SUB-DIVISION AND MAP AS SHOWN WITHIN THE COLORED BORDER, LINE AND WE HEZEBY DEDICATE FOR STREET AND PUBLIC UTILITY PURPOSES LOTS "A" THROUGH "C", INCLUSIVE. WE ALSO HEREBY DEDICATE FOR CONSTRUCTION AND MAINTENANCE OF ELECTRICAL DISTRIBUTION FACILITIES THE AREAS DESIGNATED AS "4' PUE. " AND "5' X 30' PUE. "

ABS DEVELOPMENT INC., a Calif. corp.

A.C. Nejedly/ Ares.

Danvid R. Nobowski Bernard R. Hodowski Vice Pres.

BAFECO TITLE INSURANCE COMPANY, A CALIFORNIA CORP. FORMERLY SECURITY TITLE INSURANCE COMPANY, A CORP.

NOTARY ACKNOWLEDGEMENT

STATE OF CALIFORNIA S.S.

On this 1th day of May , 1982 before me, the undersigned, a Notary Public in and for said State, personally appeared A.C. Nejedly known to me to be the President and Bernard R. Hodowski known to me to be the Vice President of the corporation that executed the within instrument on behalf of said corporation therein named, and acknowledged to me that such corporation executed the within instrument pursuant to its by-taws or a resolution of its board of directors.

Witness my hand and official seal.



OFFICIAL SEAL LORETTA E MORMAN
NOTARY PUBLIC - CALIFORNIA
RIVERSIDE COLLETT My comm. expires FEB 25, 1985

Levetta E. marman Notary Public in and for said State My commission expires Feb 25, 1985

NOTARY ACKNOWLEDGMENT

STATE OF CALIFORNIA COUNTY OF RIVERSIDE

ON THIS 3 DAY OF AVO. 1981 BEFORE ME, THE UNDERSIGNED, A NOTARY PUBLIC IN AND FOR SAID STATE, PERSONALLY APPEARED SCOT B. Mills KNOWN TO ME TO BE THE ASST. Vice Mesident AND ROBERT L. MILLS KNOWN TO ME TO BE THE ASST. Sec. OF THE CORPORATION THAT EXECUTED THE WITHIN INSTRUMENT AND KNOWN TO ME TO BE THE PERSONS WHO EXECUTED THE WITHIN INSTRUMENT ON BEHALF OF SAID CORPORATION THEREIN NAMED, AND ACKNOWLEDGED TO ME THAT SUCH CORPORATION EXECUTED THE WITHIN INSTRUMENT pursuant to its by-laws or a resolution of its BOARD OF DIRECTORS, AS TRUSTEE. WITNESS MY HAND AND OFFICHAL SEAL.

OFFICIAL SEAL HORMAN K BURDICK WEARY WELLS CHEFORMIA - " IPAL YEARE IN HANCHBADE COUNTY My Commission Exp. Arg. 11, 1985

NOTARY PUBLIC IN AND FOR SAID STATE

MY COMMISSION EXPIRES 8-11-85

IN THE CITY OF RIVERSIDE, RIVERSIDE COUNTY, CALIFORNIA

TRACT NO 9419-3

BEING A SUBDIVISION OF A PORTION OF LOTS 9, 10 AND 12 OF TEQUESQUITE HEIGHTS PER MAP BOOK 10 PAGE 31, RECORDS OF RIVERSIDE COUNTY, CALIFORNIA AND A PORTION OF SECTION I, T.3S., R.5W., S.B.B. B. M.

JUNE 1981

ALBERT A.WEBB ASSOCIATES CIVIL ENGINEERS RIVERSIDE CALIFORNIA

CITY ENGINEER'S CERTIFICATE

I HEREBY CERTIFY THAT I HAVE EXAMINED THE WITHIN MAP; THAT THE SUBDIVISION SHOWN HEREON IS SUBSTANTIALLY THE SAME AS IT APPEARED ON THE TENTATIVE MAP OF TRACT Nº 9419 , WHICH WAS APPROVED BY THE RIVERSIDE CITY PLANNING COMMISSION ON MARCH 17 1977, AND ANY APPROVED ALTERATIONS THEREOF. THAT ALL PROVISIONS OF THE SUBDIVISION MAP ACT (DMISION 2 OF TITLE 7 OF THE CALIFORNIA GOVERNMENT CODE) AND OF TITLE IS OF THE RIVERSIDE MUNICIPAL CODE APPLICABLE AT THÉ TIME OF THE APPROVAL OF THE TENTATIVE MAP HAVE BEEN COMPLIED WITH; THAT I AM SATISFIED THAT THE MAP IS TECHNI-CALLY CORRECT; THAT THE EASEMENTS FOR SEWERS AND DRAINAGE FACILITIES AS SHOWN ON THE MAP HAVE BEEN APPROY-ED; THAT PLANS FOR DRAINS, DRAINAGE WORKS, AND SEWERS SUFFICIENT TO PROTECT ALL LOTS IN THE SUBDIVISION FROM FLOOD HAVE BEEN APPROVED; THAT A COMPLETE SET OF PLANS COVERING ALL IMPROVEMENTS HAS BEEN FILED WITH THE PUBLIC WORKS DEPAINTMENT AND THAT THE SAME HAVE BEEN CHECKED AND APPROVED; AND THAT ALL IMPROVEMENTS HAVE BEEN COM-PLETED IN ACCORD WITH THE APPROYED PLANS OR THAT THE SUBDIVIDED HAS ENTERED INTO AN AGREEMENT WITH THE CITY OF RIVERSIDE COVERING COMPLETION OF ALL IMPROVEMENTS AND SPECIFYING THE TIME FOR COMPLETING THE SAME.

DATED: August 3rd, 1982

ROBERT C. WALES, R.C.E. 18793 DIRECTOR OF PUBLIC WORKS

UTILITIES CERTIFICATE

I HEREBY CERTIFY THAT THE SUBDIVIDER, NAMED ON THIS MAP HAS DEPOSITED WITH THE CITY OF RIVERSIDE PUBLIC UTILITIES DEPART-MENT SUFFICIENT FUNDS OR MADE THE REQUIRED ARRANGEMENTS AND PROVISIONS FOR THE INSTALLATION OF WATER AND ELECTRIC FACILITIES NECESSARY TO PROVIDE SERVICE TO ALL PARCELS AS SHOWN ON THIS MAP; AND THAT ALL PUBLIC UTILITY EASEMENTS SHOWN ARE SUFFICIENT FOR ALL REQUIREMENTS OF THE ELECTRIC AND WATER DIVISIONS OF THE DEPARTMENT OF PUBLIC UTILITIES OF THE CITY OF TRIVERGIDE.

EYERETT C. ROSS DIRECTOR OF PUBLIC UTILITIES

BY: You Campbell for E.C. Ross

CITY TREASURER

I HEREBY CERTIFY THAT ACCORDING TO THE RECORDS OF THIS office as of this pate, the real property shown on THIS MAP IS NOT SUBJECT TO ANY SPECIAL ASSESSMENTS, BONDS AND/ OR LIENS WHICH HAVE NOT BEEN PAID IN FULL. THIS CERTI-FICATE DOES NOT INCLUDE ANY SPECIAL ASSESSMENTS, THE BONDS OF WHICH HAVE NOT BECOME A LIEN UPON SAID PROPERTY,

DATED Man 13, 1982

H.E. BREWER, CITY TREASURER

BY: H.E Brewe

SOIL REPORT

A PRELIMINARY SOIL REPORT WAS PREPARED ON THE 12TH DAY OF , as required by the health and safety code of CALIFORNIA, SECTION 17953: BY C.H.J. MATERIALS LABORATORY, INC. JOB Nº 2668-3

SIGNATURE OMISSION

IN ACCORDANCE WITH SECTION 66436 of the subdimsion map act of the STATE OF CALIFORNIA, THE SIGNATURES of the following easement holders HAVE BEEN OMITTED SINCE THEIR NTEREST CANNOT RIPEN INTO FEE THE PACIFIC TELEPHONE AND TELEGRAPH COMPANY AS TO AN EASEMENT FOR COMMUNICATION PURPOSES BY DEED RECORDED MAY 25, 1978 AS INST. Nº 106027, O.R. RIV. CO. CALIE.

CITUS COPY SHEET I OF 3 SHEETS

TON 8-23, 1982

William E. Conerlu County Recorder

NR 145479

FILED BY CITY CLERK

CITY CLERK'S CERTIFICATE

SUBD'N G'TEE FIRST AMERICAN TITLE INS. CO.

RESOLYED: THAT THIS MAP CONSISTING OF THREE (3) SHEETS BE AND THE SAME IS HEREBY ACCEPTED AS THE FINAL MAP OF TRACT Nº 9419-3 , AND THE STREETS AND EASEMENTS ARE HEREBYACCEPTED AS PUBLIC STREETS AND EASEMENTS,

AND THE CITY

CLERK, IS HEREBY AUTHORIZED AND DIRECTED TO ATTEST SAID MAP BY SIGNING HER NAME THERETO AS CITY CLERK OF THE CITY OF RIVERSIDE, STATE OF CALIFORNIA, AND AFFIX THE OFFICIAL SEAL OF SAID CITY THERETO.

I HEREBY CERTIFICAT THE FOREGOING RESOLUTION WAS ACCEPTED BY THE MAYOR AND COUNTY OF THE CITY OF RIVERBIDE THIS /11/DAY

> ALICE A. HARE TY CLERK OF THE CITY OF RIVERSIDE

TAX COLLECTOR SID

I HEREBY CERTIFY THAT ACCORDING TO THE RECORDS OF THIS OFFICE AS OF THIS DATE, THERE ARE NO LIENS AGAINST THE REAL PROPERTY SHOWN ON THE ANNEXED MAP FOR UNPAID STATE, COUNTY, MUNICIPAL, OR LOCAL TAXES OR SPECIAL ASSESSMENTS COLLECTED AS TAXES, EXCEPT TAXES AND SPECIAL ASSESSMENTS COLLECTED AS TAXES THAT ARE NOW A LIEN BUT ARE NOT YET PAYABLE, WHICH ARE ESTIMATED TO BE \$ 3,100.00

DATED MAY 13 , 19 82

DONNA BOUER BABCOCK COUNTY TAX COLLECTOR

BT: Cethine & Rice

TAX BOND

I HEREBY CERTIFY THAT A BOND IN THE SUM OF \$2,100.00 HAS BEEN executed and filed with the board of supervisors of the COUNTY OF RIVERSIDE, CALIFORNIA, CONDITIONED UPON THE PAYMENT OF ALL TAXES, STATE, COUNTY, MUNICIPAL, OR LOCAL, AND ALL SPECIAL ASSESSMENTS COLLECTED AS TAXES WHICH AT THE TIME OF FILING of this map with the county recorder are a lien against said PROPERTY BUT NOT YET PAYABLE AND SAID BOND HAS BEEN DULY approved by said board of supervisors.

DATED 8-9 ,19 82

Gerald A. Maloney Clerk of the Board of Supervisors

BY: Nancy Ponus

ENGINEER'S CERTIFICATE

I HEREBY CERTIFY THAT I AM A REGISTERED CIVIL ENGINEER OF THE STATE OF CALIFORNIA, AND THAT THIS MAP CONSISTING OF THREE (3) SHEETS CORRECTLY REPRESENTS A TRUE AND COMPLETE SURVEY MADE UNDER MY SUPERYISION DURING FEBRUARY ,1979 ; THAT ALL MONUMENTS OF THE CHARACTER AND LOCATION SHOWN HEREON ARE IN PLACE OR WILL BE IN PLACE WITHIN (1) YEAR FROM THE RECORDING DATE OF THIS MAP; AND THAT SAID MONUMENTS ARE SUFFICIENT TO ENABLE THE SURVEY TO BE RETRACED.

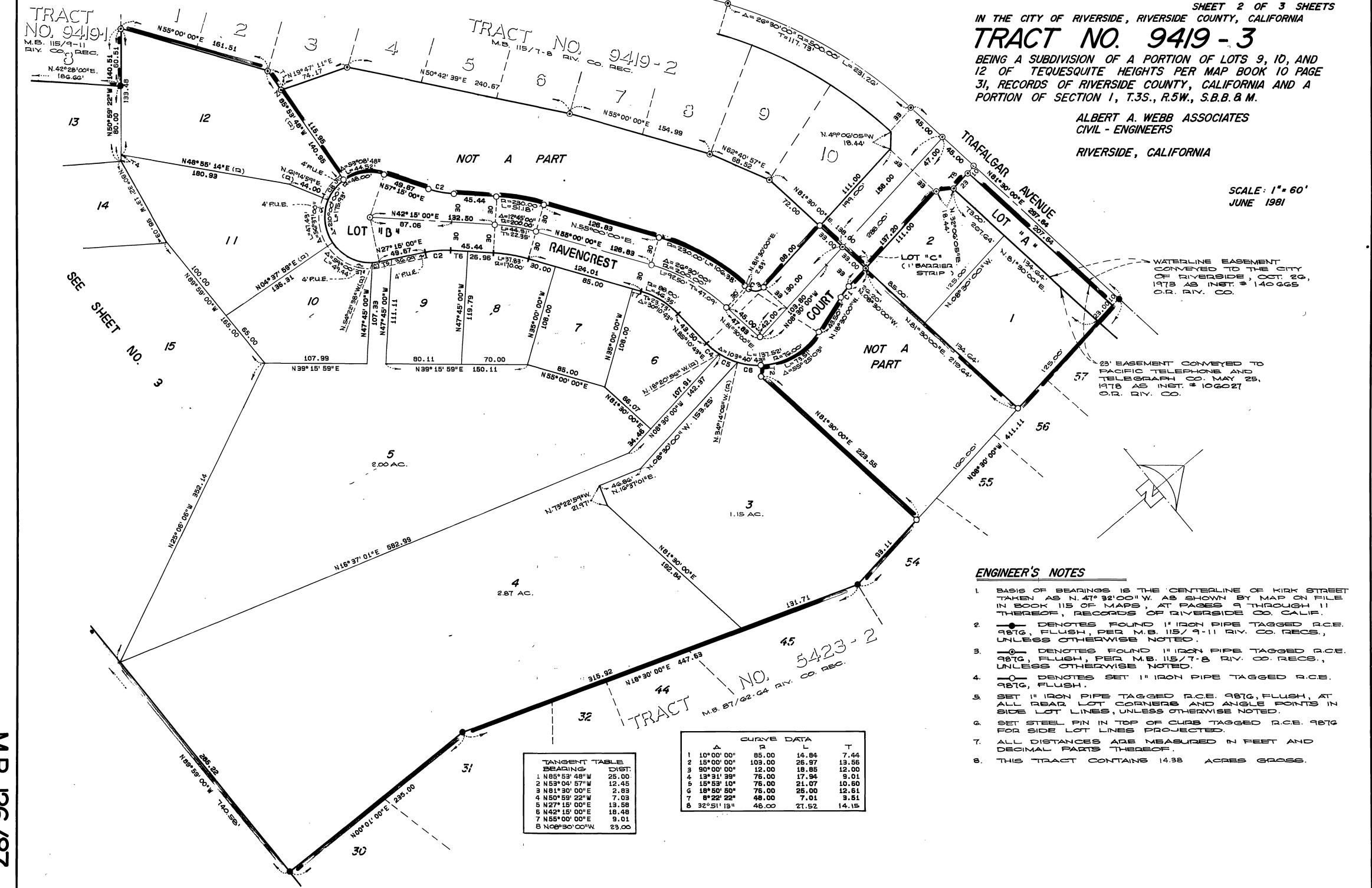
DATED JUNE 15 , 1981

ERNEST N. WEBB, R.C.E. 9876

Br: and M. Webl

80.250

CITY'S COPY



CURVE DATA

103.00 170.00

200.00 103.00 103.00 48.00 48.00 48.00

26.97 21.25 25.00 17.34 9.63 21.98 34.74 20.21

14.40 13.56 10.64 12.52 8.69 4.82

18.17 10.26

7° 09' 45"
2 15° 00' 00"
3 7° 09' 45"
4 7° 09' 45"
5 9° 38' 35"
6 5° 21' 25"
7 26° 14' 09"
8 41° 28' 10"
9 24° 07' 20"

SHEET 3 OF 3 SHEETS IN THE CITY OF RIVERSIDE, RIVERSIDE COUNTY, CALIFORNIA

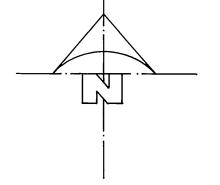
TRACT NO. 9419 - 3

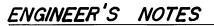
BEING A SUBDIVISION OF A PORTION OF LOTS 9, 10 AND 12 OF TEQUESQUITE HEIGHTS PER MAP BOOK 10 PAGE 31, RECORDS OF RIVERSIDE COUNTY, CALIFORNIA AND A PORTION OF SECTION 1, T.3S., R.5W., S.B.B. & M.

ALBERT A. WEBB ASSOCIATES CIVIL - ENGINEERS RIVERSIDE , CALIFORNIA

JUNE 1981

SCALE: | " = 60"





- BASIS OF BEARINGS IS THE CENTERLINE OF KIRK STREET TAKEN AS N.47° 32'00"W. AS SHOWN BY MAP ON FILE IN BOOK 115 OF MAPS, AT PAGES 9 THROUGH 11 THEREOF, RECORDS OF RIVERSIDE CO., CALIF.
- --- DENOTES FOUND I" IRON PIPE TAGGED R.C.E. 987G, FLUSH, PER M.B. 115/9-11 RIV. CO. RECS., UNLESS OTHERWISE NOTED.
- -0- DENOTES FOUND III IRON PIPE TAGGED R.C.E. 987G, FLUSH, PER M.B. 115/7-8 RIY. CO. RECS., UNLESS OTHERWISE NOTED.
- -0- DENOTES SET I" IRON PIPE TAGGED R.C.E. 987G, FLUSH,
- SET IN IRON PIPE TAGGED R.C.E. 9876, FLUSH, AT ALL REAR LOT CORNERS AND ANGLE POINTS
- IN SIDE LOT LINES, UNLESS OTHERWISE NOTED. SET STEEL PIN IN TOP OF CURB TAGGED R.C.E. 9876 FOR SIDE LOT LINES PROJECTED.
- ALL DISTANCES ARE MEAGURED IN FEET AND
- DECIMAL PARTS THEREOF. THIS TRACT CONTAINS 14.38 ACRES GROSS.

