SHEET I OF A SHEETS

AT / 30 P M.

WILLIAM E. CONERLY

TON JUNE 30, 1982

UTILITIES EASEMENT

THE CITY OF RIVERSIDE BEING THE OWNER OF THE FOLLOWING DEscribed easements hereby consents to the making and filing OF THE ANNEXED FINAL MAP! CITY OF RIVERSIDE AS SUCCESSOR TO TWIN BUTTES WATER COMPANY BY DEED RECORDED AUGUST 11, 1919 IN BOOK 508, PAGE 101 OF DEEDS AS SUCCESSOR TO CITIZENS DOMESTIC WATER COMPANY BY DEED RECORDED MARCH 18, 1926 IN BOOK 663 PAGE 591 OF DEEDS, FOR WATER DITCHES, CANALS, PIPELINES, FLUMES AND CONDUITS FOR CONVEYING AND DISTRIBUTING WATER FOR DOMESTIC AND IRRIGATION PUR-

IN THE CITY OF RIVERSIDE, RIVERSIDE COUNTY, CALIFORNIA TRACT NO. 6301-3

BEING A SUBDIVISION OF PORTIONS OF SECTION 9 T. 3 S., R.6 W. OF RANCHO LA SIERRA, PER MAP BOOK 6, PAGE 70 THEREOF RECORDS OF RIVERSIDE COUNTY, CALIFORNIA.

MAY, 1981

ALBERT A.WEBB ASSOCIATES CIVIL ENGINEERS RIVERSIDE CALIFORNIA

EVERETT C. POSS DATED June 10 1982 DIRECTOR OF PUBLIC UTILITIES OWNERSHIP

WE HEREBY CERTIFY THAT WE ARE THE OWNERS OF OR HAVE RIGHT. TITLE OR INTERCEST IN THE LAND INCLUDED WITHIN THE SUBDIVISION SHOWN ON THE ANNEXED MAP; THAT WE ARE THE ONLY PERSONS whose consent is necessary to pass a clear title to said land AND WE HEREBY CONSENT TO THE MAKING AND FILING OF SAID SUB-DIVISION AND MAP AS SHOWN WITHIN THE COLORED BORDER LINE AND WE HEREBY DEDICATE FOR STREET AND PUBLIC UTILITY PURPOSES, (DIVISION 2 OF TITLE 7 OF THE CALIFORNIA GOVERNMENT CODE) LOTS "A" AND "B". WE FURTHER DEDICATE FOR CONSTRUCTION AND MAINTENANCE OF RESERVOIR ROADWAY AND WATERLINE FACILITIES. THE EASEMENT DESIGNATED AS "20' RESERVOIR ROADWAY AND WATERLINE EASEMENT!

CALMARK, PROPERTIES INC., A DELAWARE CORPORATION

J. Bill Kaufmanne Bross


NOTARY ACKNOWLEDGEMENT

STATE OF CALIFORNIA

COUNTY LOS Angeles | 5.5.

ON THIS 13TH DAY OF MAY , 1982, BEFORE ME, THE UNDERSIGNED, A NOTARY PUBLIC IN AND FOR SAID STATE, PERSONALLY
APPEARED L. BILL KAUFMANN AND BERNARD R. SHEPARD, KNOWN TO
ME TO BE THE PRESIDENT AND SECRETARY RESPECTIVELY
OF THE CORPORATION THAT EXECUTED THE WITHIN INSTRUMENT AND KNOWN TO ME TO BE THE PERSONS WHO EXECUTED THE WITHIN INSTRUMENT ON BEHALF OF SAID CORPORATION AND ACK-NOWLEDGED TO ME THAT SUCH CORPORATION EXECUTED THE WITHIN INSTRUMENT PURSUANT TO ITS BY-LAWS OR A

RESOLUTION OF ITS BOARD OF DIRECTORS. WITHESS MY HAND AND OFFICIAL SEAL.



NOTARY PUBLIC IN AND FOR SAID STATE COMMISSION EXPIRES MAY 4, 1984

OFFICIAL SEAL ANIONEITE BROWN NOTARY ACKNOWLEDGEMENT LOS ANGELES COUNTY My comm expires MAR 25, 1983 STATE OF CALIFORNIA COUNTY OF LOS ANGELES SS.

ON THIS 3rd DAY OF ADVIL , 1980, BEFORE ME, THE UNDERSIGNED A NOTARY PUBLIC IN AND FOR SAID STATE, PERSONALLY APPEARED S.N. DOTY AND KATIE HING, KNOWN TO ME TO BE THE ASST. VICE PREJECT AND ASST. SCRETARY RESPECTIVELY OF THE CORPORATION THAT EXECUTED THE WITHIN INSTRUMENT AND KNOWN TO ME TO BE THE PERSONS WHO EXECUTED THE MITHIN INSTRUMENT AND KNOWN TO ME TO BE THE PERSONS ON THIS 3rd who executed the within instrument on behalf of said CORPORATION AND ACKNOWLEDGED TO ME THAT SUCH CORPOR ATION EXECUTED THE WITHIN MSTRUMENT PURSUANT TO ITS BY- LAWS OR A RESOLUTION OF ITS BOARD OF DIRECTORS

KAREN HANNA SEL Y OF LOS ANGELES Sion Expires JUNE 19, 1981

AS TRUSTEE.

MY COMMISSION EXPIRES WIR 19.1981

CITY ENGINEER'S CERTIFICATE

I HEREBY CERTIFY THAT I HAVE EXAMINED THE WITHIN MAP; THAT THE SUBDIVISION SHOWN HEREON IS SUBSTANTIALLY THE SAME AS IT APPEARED ON THE TENTATIVE MAP OF TRACT Nº 6301 , WHICH WAS APPROVED BY THE RIVERSIDE CITY PLANNING COMMISSION ON OCTOBER 17, 1974, AND ANY APPROVED ALTER, ATIONS THEREOF. THAT ALL PROVISIONS OF THE SUBDIVISION MAP ACT AND OF TITLE 18 OF THE RIVERSIDE MUNICIPAL CODE APPLICABLE AT THE TIME OF THE APPROVAL OF THE TENTATIVE MAP HAVE BEEN COMPLIED WITH; THAT I AM SATISFIED THAT THE MAP IS TECHNI-CALLY CORRECT; THAT THE EASEMENTS FOR SEWERS AND DRAINAGE FACILITIES AS SHOWN ON THE MAP HAVE BEEN APPROV-ED; THAT PLAND FOR DRAIND, DRAINAGE WORKS, AND SEWERS SUFFICIENT TO PROTECT ALL LOTS IN THE SUBDIVISION FROM FLOOD HAVE BEEN APPROVED; THAT A COMPLETE SET OF PLANS COVERING ALL IMPROVEMENTS HAS BEEN FILED WITH THE PUBLIC Works department and that the same have been checked AND APPROVED; AND THAT ALL IMPROVEMENTS HAVE BEEN COM-PLETED IN ACCORD WITH THE APPROYED PLANS OR THAT THE SUBDIVIDED HAS ENTERED INTO AN AGREEMENT WITH THE CITY OF IZVERSIDE COVERING COMPLETION OF ALL IMPROVEMENTS AND SPECIFYING THE TIME FOR COMPLETING THE SAME.

ROBERT C. WALES R.C.E. 18793 DIRECTOR OF PUBLIC WORKS

Fort ! Walis

UTILITIES CERTIFICATE

I HEREBY CERTIFY THAT THE SUBDIVIDER, NAMED ON THIS MAP HAS DEPOSITED WITH THE CITY OF RIVERSIDE PUBLIC UTILITIES DEPART-MENT SUFFICIENT FUNDS OR MADE THE REQUIRED ARRANGEMENTS AND PROVISIONS FOR THE INSTALLATION OF WATER AND ELECTRIC Facilities necessary to proyide service to all parcels as SHOWN ON THIS MAP; AND THAT ALL PUBLIC UTILITY EASEMENTS SHOWN ARE SUFFICIENT FOR ALL REQUIREMENTS OF THE ELECTRIC AND WATER DIVISIONS OF THE DEPARTMENT OF PUBLIC UTILITIES OF THE CITY OF RIVERSIDE.

DATED June 10,1982

EYERETT C. ROSS DIRECTOR OF PUBLIC UTILITIES

BY: Drum Colum

CITY TREASURER

I HEREBY CERTIFY THAT ACCORDING TO THE RECORDS OF THIS OFFICE AS OF THIS DATE, THE REAL PROPERTY SHOWN ON THIS MAP IS NOT BUBLIECT TO ANY SPECIAL ASSESSMENTS, BONDS AND/OR LIENS WHICH HAVE NOT BEEN PAID IN FULL, THIS CERTI-FICATE DOES NOT INCLUDE ANY SPECIAL ASSESSMENTS, THE BONDS OF WHICH HAVE NOT BECOME A LIEN UPON SAID PROPERTY,

DATED April 28, 1982

H.E. BREWER, CITY TREASURER

DY: HE Breme

SOIL REPORT

A PRELIMINARY SOIL REPORT WAS PREPARED ON THE 8TH DAY OF JULY, 1977, AS REQUIRED BY THE HEALTH AND SAFETY CODE OF CALIFORNIA, SECTION 17953: BY PACIFIC FOUNDATION ENGINEERS,

CITY CLERK'S CERTIFICATE

SUBD'N G'TEE TRANSAMERICA TITLE INSURANCE COMPANY

FILED BY CITY CLERK

RESOLVED: THAT THIS MAP CONSISTING OF FRUR (4) SHEETS BE AND THE SAME IS HEREBY ACCEPTED AS THE FINAL MAP OFTRACT Nº 6301-3, AND THE STILETS AND EASEMENTS ARE HEREBY ACCEPTED AS PUBLIC STREETS AND EASEMENTS, AND THE CITY CLERK IS HEREBY AUTHORIZED AND DIRECTED TO ATTEST SAID MAP BY SIGNING HER NAME THERETO AS CITY CLERK OF THE CITY OF RIVERSIDE, STATE OF CALIFORNIA, AND AFFIX THE OFFICIAL SEAL OF SAID CITY THERETO.

I HEREBY CERTIFY THAT THE FOREGOING RESOLUTION WAS ACCEPTED BY THE MAYOR AND COUNCIL OF THE CITY OF RIVERSIDE THIS 12 HOAY OF



ALICE A. HARE CITY CLERK OF THE CITY OF RIVERSIDE

TAX COLLECTOR

I HEREBY CERTIFY THAT ACCORDING TO THE RECORDS OF THIS OFFICE AS OF THIS DATE, THERE ARE NO LIENS AGAINST THE REAL PROPERTY BHOWN ON THE ANNEXED MAP FOR UNPAID STATE, COUNTY, MUNICIPAL, OR LOCAL TAXES OR SPECIAL ASSESSMENTS COLLECTED AS TAXES, except taxes and special aggessments collected as taxes THAT ARE NOW A LIEN BUT ARE NOT YET PAYABLE, WHICH ARE ESTIMATED TO BE # 1400.00

DONNA BOUER BABCOCK COUNTY TAX COLLECTOR

BY: Larry Suowles

TAX BOND

I HEREBY CERTIFY THAT A BOND IN THE SUM OF \$ 1400.00 HAS BEEN executed and filed with the board of supervisors of the COUNTY OF RIVERSIDE, CALIFORNIA, CONDITIONED UPON THE PAYMENT OF ALL TAXES, STATE, COUNTY, MUNICIPAL, OR LOCAL, AND ALL SPECIAL ASSESSMENTS COLLECTED AS TAXES WHICH AT THE TIME OF FILING OF THIS MAP WITH THE COUNTY RECORDER, ARE A LIEN AGAINST SAID PROPERTY BUT NOT YET PAYABLE AND SAID BOND HAS BEEN DULY APPROVED BY SAID BOARD OF SUPERVISORS.

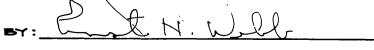
DATED_6-15_,19_82_	WILLIAM E. CONERLY
ACTI	ng county clerk and ex-oppicio cleri
	of the board of supervisors
	·

ENGINEER'S CERTIFICATE

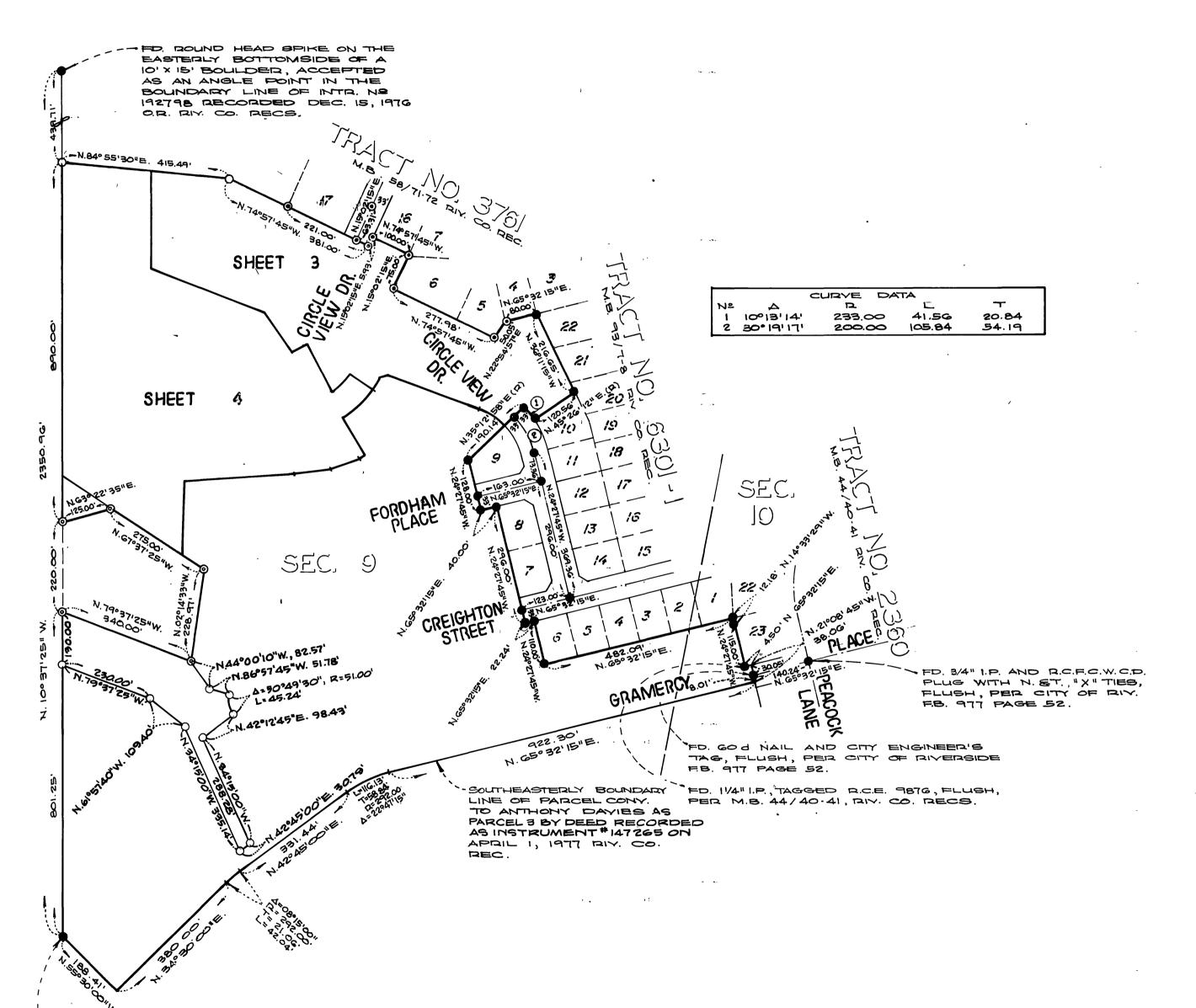
I HEREBY CERTIFY THAT I AM A REGISTERED CIVIL ENGINEER OF THE STATE OF CALIFORNIA, AND THAT THIS MAP CONSISTING OF FOUR (4) SHEETS CORRECTLY REPRESENTS A TRUE AND COMPLETE SURVEY MADE UNDER MY SUPERYISION DURING AUGUST ,1977; THAT ALL MONUMENTS OF THE CHARACTER AND LOCATION SHOWN HEREON ARE IN PLACE OR WILL BE IN PLACE WITHIN (1) YEAR FROM THE RECORDING DATE OF THIS MAP; AND THAT GAID MONUMENTS ARE SUFFICIENT TO ENABLE THE SURVEY TO BE RETRACED.

DATED NOV	7+ <u>h</u> ,10.	77 =
-----------	------------------	------

IRNEST N. WEBB, R.C.E. 9876



FD. 11/4" I.P., 3" DN. TAGGED
R.C.E. 987G IN A 4" CLAY TILE
FOR THE MOST SILY CORNER
OF PARCEL DESCRIBED IN
DEED RECORDED IN BOOK
1270 PAGES 52G AND 527
O.R. OF RIVERSIDE CO. RECS.



SHEET 2 OF 4 SHEETS

IN THE CITY OF RIVERSIDE, RIVERSIDE COUNTY, CALIFORNIA

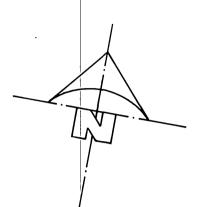
TRACT NO. 6301-3

BEING A SUBDIVISION OF A PORTION OF SECTION 9, T.3S., R.6W. OF RANCHO LA SIERRA, AS SHOWN BY MAP ON FILE IN BOOK 6 OF MAPS AT PAGE 70 THEREOF, RECORDS OF RIVERSIDE COUNTY, CALIFORNIA.

ALBERT A. WEBB ASSOCIATES CIVIL - ENGINEERS RIVERSIDE , CALIFORNIA

MAY 1981

SCALE : [" = 200"



ENGINEER'S NOTES

- ! BASIS OF BEARINGS IS THE CENTERLINE OF CIRCLE VIEW DRIVE TAKEN AS N. 24° 27' 45" W. AS SHOWN ON MAP OF TRACT Nº GSO! -! ON FILE IN BOOK 93 . OF MAPS AT PAGES 7-8 THEREOF, RECORDS OF RIVERSIDE COUNTY, CALIFORNIA.
- 2. PENOTES FOUND I IRON PIPE TAGGED R.C.E. 987G, FLUSH, PER TRACT Nº G301-1, M.B. 93/7-8 RIV. CO. RECS. UNLESS OTHERWISE NOTED.
- 3. O DENOTES FOUND 3/4" IRON PIPE TAGGED R.C.E. 9876, FLUSH, PER TRACT Nº 3761, M.B 58/71-72
 ... RIV. CO. RECS. UNLESS OTHERWISE NOTED.
- 4. DENOTES FOUND 3/4" IRON PIPE TAGGED R.C.E. 987G, FOR ANGLE POINTS IN BOUNDARY LINE OF INST. Nº 192798, RECORDED DEC. 15, 197G, RECORDS OF RIYERSIDE COUNTY, CALIFORNIA.
- 5. O- DENOTES SET II IRON PIPE, TAGGED R.C.E.
- G. SET I'IRON PIPE TAGGED R.C.E. 987G, FLUSH, AT ALL REAR LOT CORNERS AND ANGLE POINTS IN SIDE LOT LINES, UNLESS OTHERWISE NOTED.
- 7. SET STEEL PIN IN TOP OF CURB TAGGED R.C.E. 987G FOR SIDE LOT LINES PROJECTED.
- 8. ALL DISTANCES ARE MEASURED IN FEET AND DECIMAL PARTS THEREOF.

THIS TRACT CONTAINS 15.28 ACRES GROSS

SHEET 3 OF 4 SHEETS

SHEET 4 OF 4 SHEETS

1039/72 81-41