UTILITIES EASEMENT

THE CITY OF RIVERSIDE BEING THE OWNER OF THE FOLLOWING DESCRIBED EASEMENT HEREBY CONSENTS TO THE MAKING AND FILING OF THE ANNEXED FINAL MAP.

1. CITY OF RIVERSIDE , PRESENT HOLDER OF A RIGHT OF WAY AS RESERVED TO EAST RIVERSIDE LAND CO. FOR DITCHES AND PIPELINES, THE EXACT LOCATION THEREOF NOT BEING DIS-CLOSED BY THE RECORDS.

> EVERETT C. ROSS DIRECTOR OF PUBLICAUTILITIES

DATE: Feb 9, 1982 BY: 2 mille Com

OWNERSHIP

WE HEREBY CERTIFY THAT WE ARE THE OWNERS OF OR HAVE RIGHT, TITLE OR INTEREST IN THE LAND INCLUDED WITHIN THE SUBDIVISION SHOWN ON THE ANNEXED MAP; THAT WE ARE THE ONLY PERSONS WHOSE CONSENT IS NECESSARY TO PASS A CLEAR TITLE TO SAID LAND AND WE HEREBY CONSENT TO THE MAKING AND FILING OF SAID SUB-DIVISION AND MAP AS SHOWN WITHIN THE COLORED BORDER LINE, AND WE HEREBY DEDICATE FOR CONSTRUCTION AND MAINTENANCE OF ELECTRICAL ENERGY FACILITIES, THE EASEMENTS DESIGNATED AS 6' PU.E, 8' PU.E., 16' PU.E. AND "BLANKET PU.E."

JAY-A. ANDREWS CONSTRUCTION CO., A CALIFORNIA CORPORATION

Under PRESIDENT Mary Or Andrews SECRETARY FLOST AMERICAN TITLE INSURANCE COMPANY, A CALIFORNIA CORP. AS TRUSTEE UNDER DEED OF TRUST RECORDED DEC. 18,1980 AS INSTRUMENT NO. 237037.

NOTARY ACKNOWLEDGEMENT

STATE OF CALIFORNIA & S.S. COUNTY OF ORANGE



ON THIS 23 Nd DAY OF MOVEMBER 1981, BEFORE ME, THE UNDERSIGNED, A NOTARY PUBLIC IN AND FOR SAID COUNTY AND STATE, PERSONALLY APPEARED LAR. Configure KNOWN TO ME TO BE THE PRESIDENT AND MAY B. Configure KNOWN TO ME TO BE THE SECRETARY OF LAR. Quarter Continuity of Large Continuity of La ENT AND KNOWN TO ME TO BE THE PERSONS WHO EXECUTED THE WITHIN INSTRUMENT ON BEHALF OF THE CORPORATION THEREIN NAMED AND ACKNOWLEDGED TO ME THAT SUCH CORPORATION EXECUTED THE WITHIN INSTRUMENT PURSUANT TO ITS BY-LAWS OR A RESOLUTION of its board of directors

deptember 28, 1982

MY COMMISSION EXPIRES: WITHESS MY HAND AND OFFICIAL SEAL Ovelyn Curtale

NOTARY PUBLIC IN AND FOR SAID COUNTY AND STATE.

NOTARY ACKNOWLEDGEMENT

STATE OF CALFORNIA S.S. ON THIS / DAY OF PUBLIC WI AND FOR BAID COUNTY AND STATE,
PERSONALLY OF PRESIDENT AND I PUBLIC WITH AND STATE,
TO BE THE THE PRESIDENT AND I PUBLIC WITHOUT ONE
TO BE THEOLOGY SECRETARY OF THE WITHIN INSTRUMENT
A CALIFORNIA CORPORATION THAT EXECUTED THE WITHIN INSTRUMENT and known to me to be the persons who executed the WITHIN INSTRUMENT ON BEHALF OF THE CORPORATION THEREIN named and acknowledged to me that such corporation executed THE WITHIN INSTRUMENT PURSUANT TO ITS BY-LAWS OR A RESOLUTION

12-01-84

BERLINCE G. FELL

NOTARY PUBLIC RIVEL SIDE COUN CALIFORNIA

My Commission Expires December 21, 150

of its board of directors.

MY COMMISSION EXPIRES: WITHESS MY HAND AND OFFICIAL SEAL NOTARY PUBLIC IN AND FOR SAID COUNTY AND STATE

SOIL REPORT

A PRELIMINARY SOIL REPORT WAS PREPARED ON THE 14TH DAY OF SEPT., 1977 , AS REQUIRED BY THE HEALTH AND SAFETY CODE OF CALIFORNIA, SECTION 17953: C.H.J. MATERIAL LABORATORY, INC.

IN THE CITY OF RIVERSIDE, RIVERSIDE COUNTY, CALIFORNIA

BEING A SUBDIVISION OF PORTIONS OF LOTS 7 AND 10, IN SECTION 19, T.25., R.4W., S.B.B. & M., OF THE LANDS OF EAST RIVERSIDE LAND CO. PER MAP BOOK 6, PAGE 44. RECORDS OF SAN BERNARDINO COUNTY. CALIFORNIA.

> ALBERT A.WEBB ASSOCIATES CIVIL ENGINEERS RIVERSIDE CALIFORNIA JULY 1981

CITY ENGINEER'S CERTIFICATE

I HEREBY CERTIFY THAT I HAVE EXAMINED THE WITHIN MAP; THAT THE SUBDIVISION SHOWN HEREON IS SUBSTANTIALLY THE SAME AS IT APPEARED ON THE TENTATIVE MAP OF TRACT TO TENTAL WHICH WAS APPROVED BY THE RIVERSIDE CITY PLANNING COMMISSION ON FEBRUARY 5, 1981, AND ANY APPROVED ALTERATIONS THEREOF THAT ALL PROVISIONS OF THE SUBDIVISION MAP ACT (DIVISION 2 OF TITLE 7 OF THE CALIFORNIA GOVERNMENT CODE) AND OF TITLE 18 OF THE RIVERSIDE MUNICIPAL CODE APPLICABLE AT THÉ TIME OF THE APPROVAL OF THE TENTATIVE MAP HAVE BEEN COMPLIED WITH: THAT I AM SATISFIED THAT THE MAP IS TECHNI-CALLY CORRECT; THAT THE EASEMENTS FOR SEWERS AND DRAINAGE FACILITIES AS SHOWN ON THE MAP HAVE BEEN APPROY-ED; THAT PLANS FOR DRAINS, DRAINAGE WORKS, AND SEWERS SUFFICIENT TO PROTECT ALL LOTS IN THE SUBDIVISION FROM FLOOD HAVE BEEN APPROVED; THATA COMPLETE SET OF PLANS COVERING ALL IMPROVEMENTS HAS BEEN FILED WITH THE PUBLIC WORKS DEPARTMENT AND THAT THE SAME HAVE BEEN CHECKED AND APPROVED; AND THAT ALL IMPROVEMENTS HAVE BEEN COM-PLETED IN ACCORD WITH THE APPROVED PLANS OR THAT THE SUBDIVIDED HAS ENTERED INTO AN AGREEMENT WITH THE CITY OF RIVERSIDE COVERING COMPLETION OF ALL IMPROVEMENTS AND SPECIFYING THE TIME FOR COMPLETING THE SAME.

DATED : FEBRUARY 9, 1982

ROBERT C. WALES, R.C.E. 18793 DIRECTOR OF PUBLIC WORKS

UTILITIES CERTIFICATE

I HEREBY CERTIFY THAT THE SUBDIVIDER NAMED ON THIS MAP HAS DEPOSITED WITH THE CITY OF RIVERSIDE PUBLIC UTILITIES DEPART-MENT SUFFICIENT FUNDS OR MADE THE REQUIRED ARRANGEMENTS AND PROVISIONS FOR THE INSTALLATION OF WATER AND ELECTRIC FACILITIES NECESSARY TO PROYIDE SERVICE TO ALL PARCELS AS SHOWN ON THIS MAP; AND THAT ALL PUBLIC UTILITY EASEMENTS SHOWN ARE SUFFICIENT FOR ALL REQUIREMENTS OF THE ELECTRIC AND WATER DIVISIONS OF THE DEPARTMENT OF PUBLIC UTILITIES OF THE CITY OF TRIVERGIDE.

DATED Feb 9, 1982

EYERETT C. ROSS DIRECTOR OF PUBLIC UTILITIES

CITY TREASURER

I HEREBY CERTIFY THAT ACCORDING TO THE RECORDS OF THIS OFFICE AS OF THIS DATE, THE REAL PROPERTY SHOWN ON THIS MAP IS NOT SUBJECT TO ANY SPECIAL ASSESSMENTS, BONDS AND/OR LIENS WHICH HAVE NOT BEEN PAID IN FULL. THIS CERTI-FICATE DOES NOT INCLUDE ANY SPECIAL ASSESSMENTS, THE BONDS OF WHICH HAVE NOT BECOME A LIEN UPON SAID PROPERTY.

DATED Dec. 9, 1981

H.E. BREWER, CITY TREASURER

BY: A. E. Brewer

SIGNATURE OMISSION

UNDER THE PROVISIONS OF SECTION 66436(c) OF THE SUBDIVISION MAP ACT, THE FOLLOW-ING SIGNATURES HAVE BEEN OMITTED.

- 1. AN EASEMENT FOR UNDERGROUND TELE-PHONE, TELEGRAPH, AND COMMUNICATION SYSTEMS IN FAVOR OF THE PAC. TELE. AND TELEGIZAPH CO BY DEED RECORDED AUG. 5, 1980 AS INSTR. NO. 140984 O.R.RIV. CO. CALIF.
- 2. AN EASEMENT FOR PIPELINES IN FAVOR OF SO. CALIF. GAS CO. BY DEED RECORDED FEB. 27, 1981 AS INSTR. NO. 35011 O.R. RIV. CO. CALIF

SHEET I OF 3 SHEETS

1:50 Donald D. Sullivan COUNTY RECORDER

FEE 8/0-

FILED BY City Clerk

NR 34181

First American SUBD'N G'TEE Title Insur. Co.

CITY CLERK'S CERTIFICATE

RESOLVED: THAT THIS MAP CONSISTING OF THREE (3) SHEETS BE AND THE SAME IS HEREBY ACCEPTED AS THE FINAL MAP OF TRACT , AND THE Nº 17281 EASEMENTS ARE HEREBYACCEPTED EASEMENTS, AS PUBLIC

, AND THE CITY CLERK IS HEREBY AUTHORIZED AND DIRECTED TO ATTEST SAID MAP BY SIGNING HER NAME THERETO AS CITY CLERK OF THE CITY OF RIVERSIDE, STATE OF CALIFORNIA, AND AFFIX THE OFFICIAL SEAL OF SAID CITY THERETO.

I HEREBY CERTIFY THAT THE FOREGOING RESOLUTION WAS ACCEPTED BY THE MAYOR AND BOUNCIL OF THE CITY OF RIVERSIDE THIS 23 PLAY OF rebruary 305 82

ALICE A. HARE CITY CLERK OF THE CITY OF RIVERSIDE TAX COLLECTOR

I HEREBY CERTIFY THAT ACCORDING TO THE RECORDS OF THIS OFFICE AS OF THIS DATE, THERE ARE NO LIENS AGAINST THE REAL PROPERTY SHOWN ON THE ANNEXED MAP FOR UNPAID STATE, COUNTY, MUNICIPAL, OR LOCAL TAXES OR SPECIAL ASSESSMENTS COLLECTED AS TAXES.

DATED 12-14 ,1981

DONNA BOUER BABCOCK COUNTY TAX COLLECTOR

BY: Larry Mous les

TAX BOND

I HEREBY CERTIFY THAT A BOND IN THE SUM OF \$ executed and fided with the board of supermisors of the COUNTY OF RIVERSIDE, SALIFORNIA, CONDITIONED UPON THE PAYMENT OF ALL TAXES, STATE, COUNTY, MUNICIPAL, OR LOCAL, AND ALL SPECIAL ASSESSMENTS COLLECTED AS TAXES WHICH AT THE TIME OF FILING of this map with the county becorder are a lien against said PROPERTY BUT NOT YET PAYABLE AND SAID BOND HAS BEEN DULY approved by said board of supervisors.

DATED_	19		
	, —		

DONALD D. SULLIVAN COUNTY CLERK AND EX-OFFICIO CHERK OF THE BOARD OF SUPERVISORS

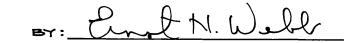
•	:	

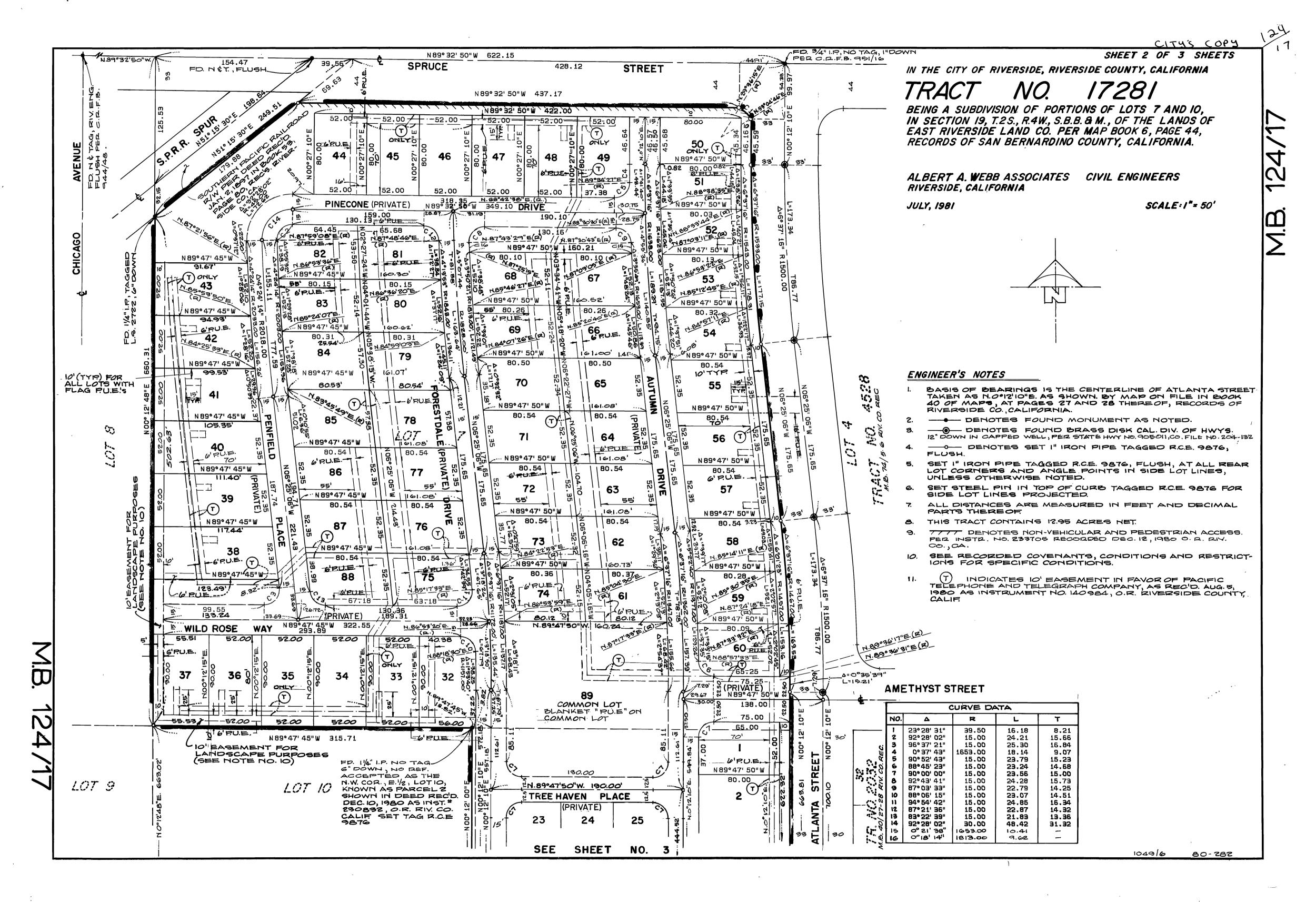
ENGINEER'S CERTIFICATE

I HEREBY CERTIFY THAT I AM A REGISTERED CIVIL ENGINEER OF THE STATE OF CALIFORNIA, AND THAT THIS MAP CONSISTING OF three (3) SHEETS CORRECTLY REPRESENTS A TRUE AND COMPLETE SURVEY MADE UNDER MY SUPERYISION DURING APRIL ,1981 ; THAT ALL MONUMENTS OF THE CHARACTER AND LOCATION SHOWN HEREON ARE IN PLACE OR WILL BE IN PLACE WITHIN (1) YEAR FROM THE RECORDING DATE OF THIS MAP; AND THAT SAID MONUMENTS ARE SUFFICIENT TO ENABLE THE SURVEY TO BE RETRACED.

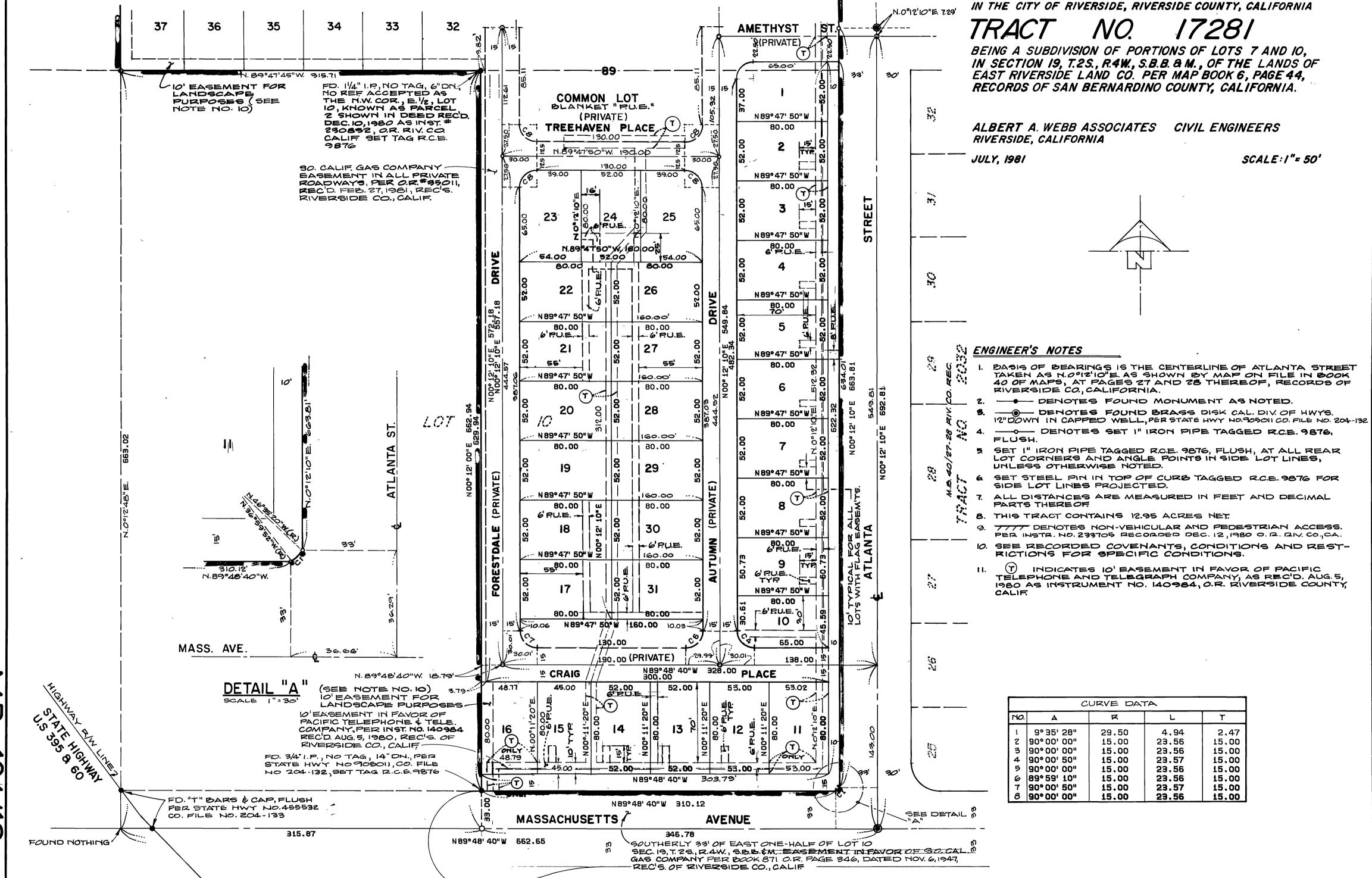
DATED	<u>Oct.</u>	20	, 19 <u>81</u>
-------	-------------	----	----------------

ERNEST N. WEBB, R.C.E. 9876





SHEET 3 OF 3 SHEETS



SEE SHEET NO. 2