MB

County Recorder . y: Longon A. Hely Deputy

Subd'n.G'tee

Safec

228430

ВУ

9 J

Filed this 30 day of 0C+, 1978, at 1:40 PMin book 100 of TRACT MOPS, at page 43-4 at the request of the County Clerk,

46

SHE

 $_{
m OF}$

4

SHEETS

43

Capu

100

e: \$ 11.00

County Recor

THE STA: D Μį Q Z ALIFO ORNIA M

BEING A SULOTS 23, I PRAED AS SHOWN ECOUNTY. SUBDIVISION OF LOTS 23, 24, 25, AND 26, AND LOT 29, ALL IN BLOCS SHOWN BY MAP ON FILE IN BOOK 3, DE COUNTY, CALIFORNIA. LOCATED IN BY MAP ON FILE IN BOOK 1, PAGE 1 and 26, AN UNNUMBERED LOT LYING B CK 14 OF THE LANDS OF J.F. MOULTON , PAGES 5, AND 6 OF MAPS, RECORDS N THE RANCHO EL SOBRANTE DE SAN JAV 8 OF MAPS RECORDS OF SAN BERNARDII BETWEEN
ON AND H.
OF
ACINTO
INO **B**

Fred FEBRUARY, 1978 W. Henstridge, L.S. 3258

We hereby certify that we are the owners of or have some right, the interest in the land included within the subdivision shown hereon we are the only persons whose consent is necessary to pass a clear to said land; and we hereby consent to the making and filing of some and subdivision as shown within the colored border line, and whereby offer for dedication to public use for street and public utility purposes, Lots "A" through "D" inclusive.

We also hereby offer for dedication to the County of Riverside, the casements for drainal purposes as shown on this map. r this aid or t le

IMPERIAL SAVINGS AND LOAN ASSOCIATION

Vice Fregident

M. W. Mallon

COUNTY OF SAN DIEGO) SS

On this 6 1 day of October, 1978, before me, Lagle
a notary public in and for said State, personally appeared
a notary public in and for said State, personally appeared
be the savings and LOAN ASSOCIATION, the corporation that executed the within instrument and known to me to be the persons who executed the within instrument on behalf of said corporation and acknowledged to me that such corporation executed the same.

20 ∞

Witness

hand

officia

Notary Public in and TO A

OFFICI BESS R. NOTARY PUBLIC SAIN DIESC



I hereby certify that I am a Licensed Land Surveyor of the State of California, and that this map consisting of four (4) sheets correctly represents a survey made under my supervision during March, 1978, that all monuments shown hereon actually exist and their positions are correctly shown or will be in place within one (1) year from recordation of this map. The monuments will be sufficient to enable the survey to be retraced. The Survey is true and complete as shown.

Dated May 1022, 1978

COUNTY SURVEYOR'S CERTIFICATE
I hereby certify that I have ex
substantially the same as it ap
No. 9611 as filed, amended and
October 11, 1977, the expiratio
provisions of applicable State
complied with, and that I am sa examined this map and find it to be appeared on the Tentative Map of Tract appeared by the Board of Supervisors on tion date being April 11, 1979; that all te Law and County Regulations have been satisfied this map is technically correct

≅ }

Henst

tridge,

3258

ted October 1978

A.E. NEWCOMB County Surveyor

BOARD OF SUPERVISORS' CERTIFIC The County of Riverside, State authorized officers, hereby ap offers of dedication made here [CATE ce of Cal: ifornia, by and through its said final map. And accepts dul the

~ K

Dated ואו 1978

Chairman, Board of Sup

ATTEST:
Donald I
County (
of the I B C1. . Sul lerk llivan and ex-off of Supervi ffice cle

Menale

TAX COLLECTOR'S CERTIFICATE

I hereby certify that according this date, there are no liens ag map for unpaid State, County, Mu assessments collected as taxes. ng to the records of this office an against the property shown on the Municipal or Local taxes or speciments. s of within

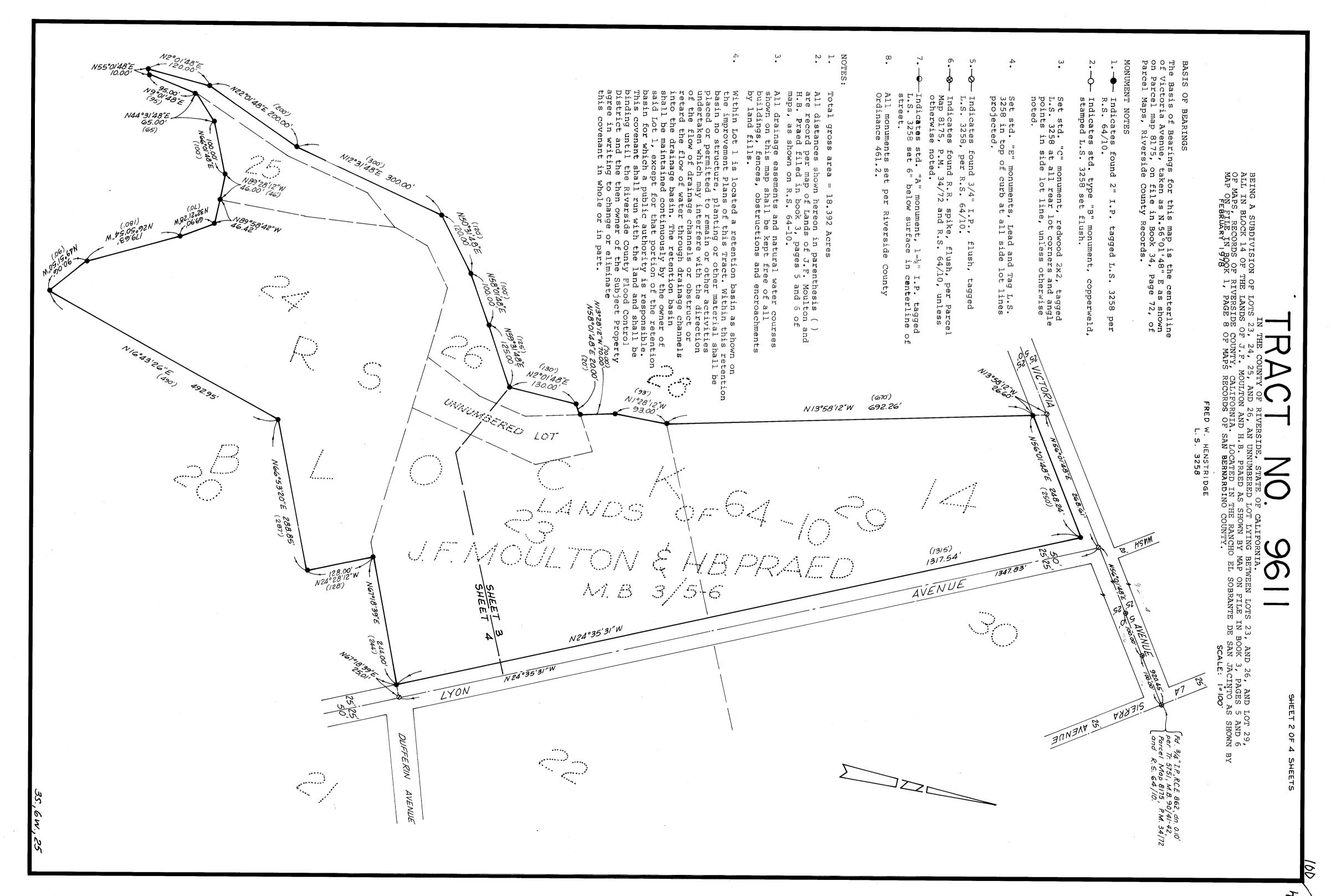
00 7.3ER 1978.

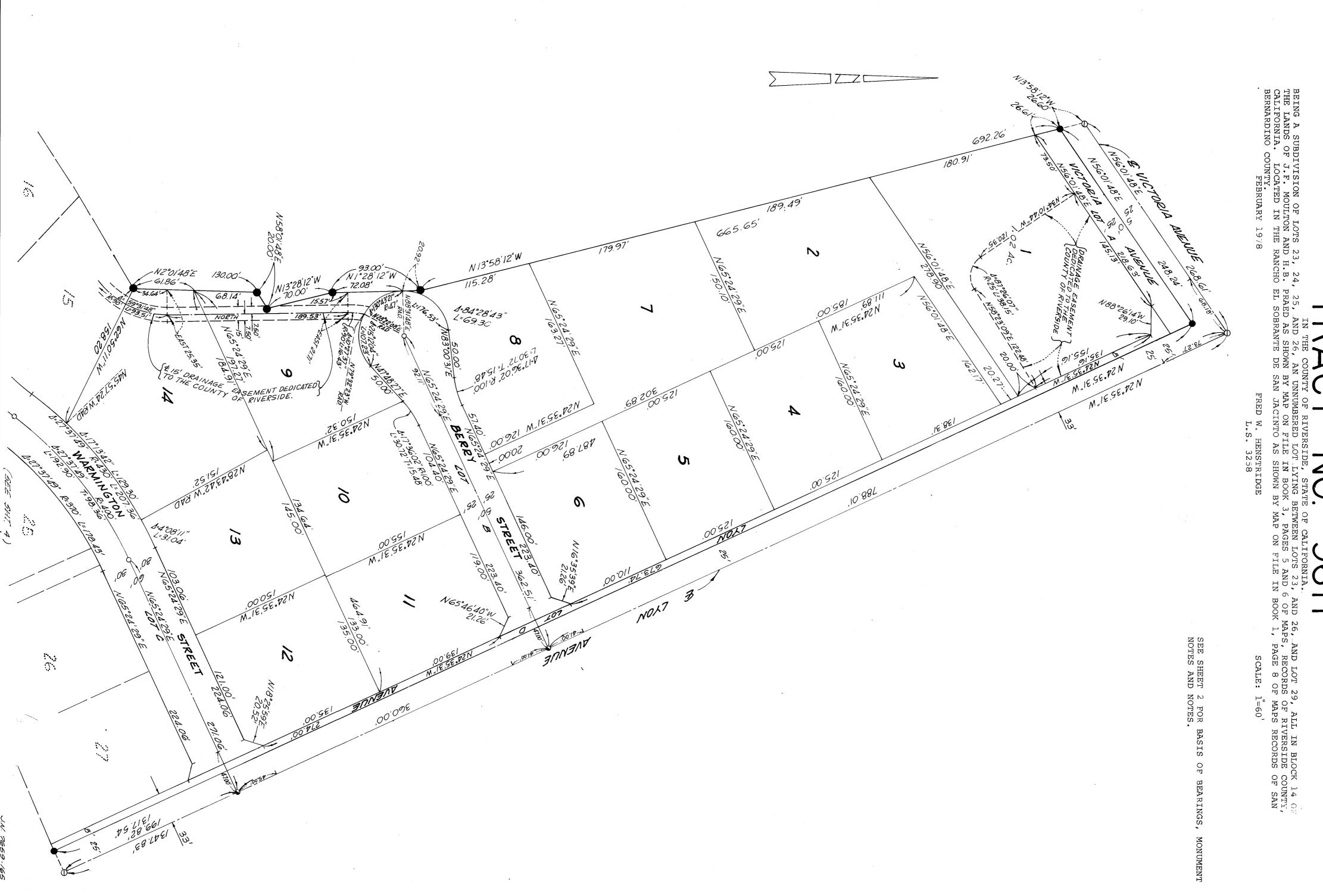
c Babcock Collector

I hereby certify that a bond in and filed with the Board of Sup California, conditioned upon the Municipal, or Local, and all sp which at time of filing of this lien against said property but duly approved by said Board of in the sum of \$ has been execute supervisors of the County of Riverside, the payment of all taxes, State, County, special assessments collected as taxes his map with the County Recorder are a tonot yet payable and said bond has been of Supervisors.

County of the and Ex-Officio of Supervisors Clerk

preliminary
9 day of Dec :epo 197 a s / Ro**nal**d the Hea:



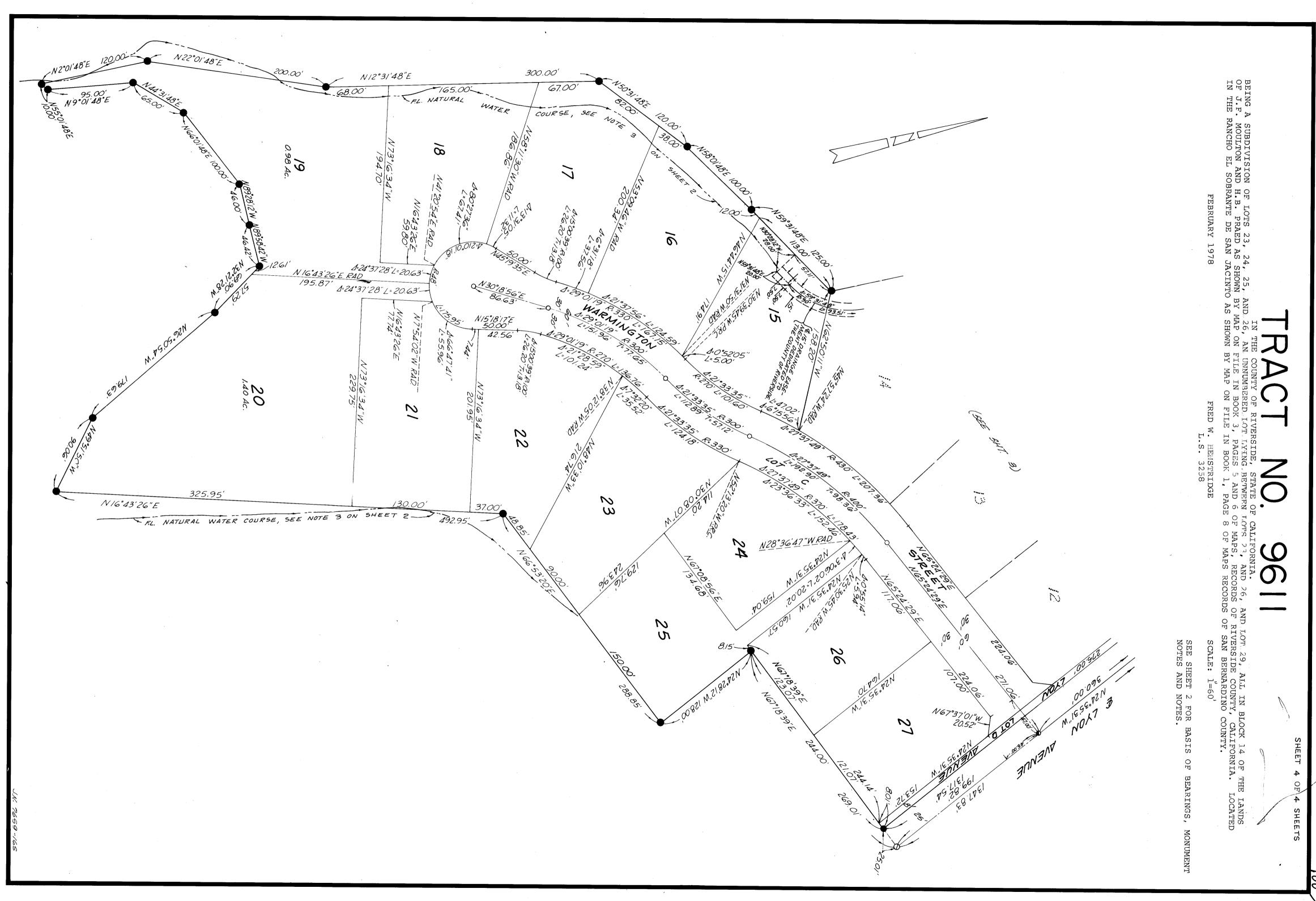


TRACT NO. 961

IN THE COUNTY OF RIVERSIDE, STATE OF CALIFORNIA.

Gal

5



MB 100/46

94