IN THE CITY OF RIVERSIDE, RIVERSIDE COUNTY, CALIFORNIA

PARCEL MAP

BETWEEN LOTS 23 & 33

23, 26 THROUGH 28, AND 31 THROUGH 33 AND CLARK ST.

COUNTY, CA., LOCATED IN SEC. 3, T. 3 S., R. 4 W., S.B.M.

BOOK 138 6, 11, 13, 14, 20 21-163 AND UNNAMED ROAD CITY CLERK OF PARCEL MAPS, AT PAGE BEING A DIVISION OF LOTS 10, 24, 25, 30 AND PORTION OF LOTS 6, 11, 13, 14, 20 _, AT THE REQUEST OF THE OF TRACT NO. TWELVE, M.B. 10, PAGES 7 AND 8,

TOGETHER WITH LOTS 8, 9, 11, 15. AND 16 AND PORTION OF LOTS 6, 7, 10, 13, 14, NO. 97754 14 IN BLOCK "C" AND EDGEMONT ST. , CLARK ST. AND GREVILLEA AVE. FEE #30

RECORDER'S CERTIFICATE

WILLIAM E. CONERLA, COUNTY RECORDER

SUBDIVISION GUARANTEE FIRST AMERICAN TITLE INSURANCE COMPANY.

SHEET 1 OF 13 SHEETS

THE SP GROUP / GREINER RIVERSIDE, CALIFORNIA NOVEMBER, 1984

17 AND 18 IN BLOCK "B" AND LOTS 11, 15 18, AND PORTION OF LOTS 7 THROUGH 10 AND

OF BURNS AND KARR TRACT, M.B. 15, PAGE 97, ALL RECORDS OF RIVERSIDE

OWNER'S CERTIFICATE

WE HEREBY CERTIFY THAT WE ARE THE OWNERS OF THE LAND INCLUDED WITHIN THE SUBDIVISION SHOWN HEREON; THAT WE ARE THE ONLY PERSONS WHOSE CONSENT IS NECESSARY TO PASS A CLEAR TITLE TO SAID LAND; THAT WE CONSENT TO THE MAKING AND RECORDING OF THIS PARCEL MAP AS SHOWN WITHIN THE DISTINCTIVE BORDER LINE.

WE HEREBY DEDICATE FOR CONSTRUCTION AND MAINTENANCE OF STORM DRAIN FACILI-TIES, THE EASEMENTS DESIGNATED AS "15' WIDE STORM DRAIN EASEMENT". WE FUR-THER HEREBY DEDICATE FOR CONSTRUCTION AND MAINTENANCE OF SEWER FACILITIES, THE EASEMENTS DESIGNATED AS "20' WIDE SEWER EASEMENT". WE FURTHER HEREBY DEDICATE FOR CONSTRUCTION AND MAINTENANCE OF SIDEWALK FACILITIES AND THE PLANTING AND MAINTENANCE OF TREES THE EASEMENTS DESIGNATED AS "SIDEWALK AND STREET TREE EASEMENT, AND "5'SIDEWALK AND STREET TREE EASEMENT, AND "20'SIDEWALK AND STREET TREE EASEMENT "AND "23'SIDEWALK AND STREET TREE EASEMENT"

T.& S., S.L., A JOINT VENTURE COMPRISED OF THE FOLLOWING T.& S. DEVELOPMENT, INC., A CALIFORNIA CORPORATION, JOINT VENTURER

V. SCOTT LOVELY, A JOINT VENTURER

JOAN R. LOVELY, A JOINT VENTURER

MORENO INDUSTRIAL DEVELOPMENT, A CALIFORNIA LIMITED PARTNERSHIP T.& S. DEVELOPMENT, INC., A CALIFORNIA CORPORATION, MANAGING GENERAL PART-NER

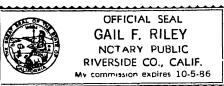
MARK A. THOMPSON, PRESIDENT

STATE OF CALIFORNIA) COUNTY OF RIVERSIDE)

APRIL 18 1985 BEFORE ME, THE UNDERSIGNED, A NOTARY PUBLIC IN AND FOR SAID STATE, PERSONALLY APPEARED MARK A. THOMPSON AND ANDREW A. JUSTER, KNOWN TO ME TO BE THE PRESIDENT AND VICE PRESIDENT, REPECTIVELY OF T.& S. DEVELOPMENT, INC. THE CORPORATION THAT EXECUTED THE WITHIN IN-STRUMENT, SAID PERSONS BEING KNOWN TO ME TO BE THE PERSONS WHO EXECUTED THE WITHIN INSTRUMENT ON BEHALF OF SAID CORPORATION, SAID CORPORATION BEING KNOWN TO ME TO BE ONE OF THE JOINT VENTURERS OF T.& S., S.L., JOINT VENTURE THAT EXECUTED THE WITHIN INSTRUMENT AND ACKNOWLEDGED TO ME THAT SUCH CORPORATION EXECUTED THE SAME BOTH INDIVIDUALLY AND AS JOINT VENTURER OF SAID JOINT VENTURE AND THAT SUCH JOINT VENTURE ALSO EXECUTED THE SAME.

MY COMMISSION EXPIRES 10-5-86

WITNESS MY HAND AND OFFICIAL SEAL.



STATE OF CALIFORNIA) COUNTY OF RIVERSIDE)

ON APRIL 18,1985 BEFORE ME, THE UNDERSIGNED, A NOTARY PUBLIC IN AND FOR SAID STATE, PERSONALLY APPEARED JAY C. SELF. KNOWN TO ME TO BE ONE OF THE JOINT VENTURERS OF THE JOINT VENTURE THAT EXECUTED THE WITHIN INSTRU-MENT AND ACKNOWLEDGED TO ME THAT HE EXECUTED THE SAME BOTH INDIVIDUALLY AND AS JOINT VENTURERS OF SAID JOINT VENTURE AND THAT SUCH JOINT VENTURE ALSO EXECUTED THE SAME.

WITNESS MY HAND AND OFFICIAL SEAL.

MY COMMISSION EXPIRES \0-5-86




STATE OF CALIFORNIA) COUNTY OF RIVERSIDE)

ON HOR' 18, 1985 BEFORE ME, THE UNDERSIGNED, A NOTARY PUBLIC IN AND FOR SAID STATE, PERSONALLY APPEARED V. SCOTT LOVELY AND JOAN R. LOVELY KNOWN TO ME TO BE TWO OF THE JOINT VENTURERS OF THE JOINT VENTURE THAT EXECUTED THE WITHIN INSTRUMENT AND ACKNOWLEDGED TO ME THAT THEY EXECUTED THE SAME BOTH INDIVIDUALLY AND AS JOINT VENTURERS OF SAID JOINT VENTURE AND THAT SUCH JOINT VENTURE ALSO EXECUTED THE SAME.

WITNESS MY HAND AND OFFICIAL SEAL.

MY COMMISSION EXPIRES \0-5-86

F7 .3



TAX COLLECTORS CERTIFICATE

I HEREBY CERTIFY THAT ACCORDING TO THE RECORDS OF THIS OFFICE, AS OF THIS DATE, THERE ARE NO LIENS AGAINST THE PROPERTY SHOWN ON THE WITHIN MAP FOR UNPAID STATE, COUNTY, MUNICIPAL OR LOCAL TAXES OR SPECIAL ASSESSMENTS COLLECTED AS TAXES.

EXCEPT TAXES OR SPECIAL ASSESSMENTS COLLECTED AS TAXES NOW A LIEN BUT NOT YET PAYABLE, WHICH ARE ESTIMATED TO BE \$ 65,500.

DATED april 25 , 1985

R. WAYNE WATTS, COUNTY TAX COLLECTOR

BY: Mana R. Torks

STATE OF CALIFORNIA) COUNTY OF RIVERSIDE)

ON THIS 1874 DAY OF HORI , 1985, BEFORE ME, GAIL F.
Riley , A NOTARY PUBLIC IN AND FOR SAID COUNTY AND STATE, PERSONALLY APPEARED MARK A. THOMPSON, KNOWN TO ME TO BE THE PRESIDENT AND ANDREW A. JUSTER, KNOWN TO ME TO BE THE VICE PRESIDENT OF T.& S. DEVELOPMENT, INC., A CALIFORNIA CORPORATION, THE CORPORATION THAT EXECUTED THE WITHIN INSTRUMENT AND KNOWN TO ME TO BE THE PERSONS WHO EXECUTED THE WITHIN INSTRUMENT ON BEHALF OF SAID CORPORATION, SAID CORPORATION BEING KNOWN TO ME TO BE THE GENERAL PARTNER OF MORENO INDUSTRIAL DEVELOPMENT, THE LIMITED PARTNERSHIP THAT EXECUTED THE WITHIN INSTRUMENT AND ACKNOWLEDGED TO ME THAT SUCH COR-PORATION EXECUTED THE SAME AS SUCH GENERAL PARTNER AND THAT SUCH LIMITED PARTNERSHIP EXECUTED THE SAME.

MY COMMISSION EXPIRES 10-5-86

OFFICIAL SEAL GAIL F. RILEY NCTARY PUBLIC RIVERSIDE CO., CALIF. My commission expires 10-5-96 WITNESS MY HAND AND OFFICIAL

ENGINEER'S CERTIFICATE

THIS MAP WAS PREPARED BY ME OR UNDER MY DIRECTION AND IS BASED UPON A FIELD SURVEY IN CONFORMANCE WITH THE REQUIREMENTS OF THE SUBDIVISION MAP ACT AND LOCAL ORDINANCES AT THE REQUEST OF T.& S. DEVELOPMENT, INC. IN AUGUST 1984. I HEREBY STATE THAT ALL MONUMENTS ARE OF THE CHARACTER AND OCCUPY THE POSI-TIONS INDICATED OR THAT THEY WILL BE SET IN SUCH POSITIONS WITHIN ONE YEAR FROM THE RECORDING DATE OF THIS MAP AND THAT THE MONUMENTS ARE OR WILL BE SUFFICIENT TO ENABLE THE SURVEY TO BE RETRACED. I HEREBY STATE THAT THIS PARCEL MAP SUBSTANTIALLY CONFORMS TO THE APPROVED OR CONDITIONALLY APPROVED TENTATIVE MAP, IF ANY.

MARK S! ANDERSON R.C.E. NO. 26281

CITY CLERK'S CERTIFICATE

RESOLVED: THAT THIS MAP, CONSISTING OF THIRTEEN (13) SHEETS BE, AND SAME IS HEREBY ACCEPTED AS THE FINAL MAP OF PARCEL MAP 19617 AND EASEMENTS ARE HEREBY ACCEPTED AS PUBLIC EASEMENTS, AND THE CITY CLERK IS HEREBY AUTHORIZED AND DIRECTED TO ATTEST SAID MAP BY SIGNING HER NAME THERETO AS CITY CLERK OF THE CITY OF RIVERSIDE, STATE OF CALIFORNIA, AND AFFIX THE OFFICIAL SEAL OF SAID CITY THERETO.

I HEREBY CERTIFY THAT THE FOREGOING RESOLUTION WAS ACCEPTED BY THE MAYOR 19_85_.

ALICE A. HARE CITY CLERK OF THE CITY O RIVERSIDE, CALIFORNIA CITY ENGINEER'S CERTIFICATE SIDE

THIS MAP HAS BEEN EXAMINED THIS THE day of MAY CONFORMANCE WITH THE REQUIREMENTS OF THE SUBDIVISION MAP ACT AND TITLE 18 OF THE RIVERSIDE MUNICIPAL CODE. AS OF THE DATE OF RECORDATION OF THIS MAP, SEWER SERVICE BY THE CITY OF RIVERSIDE TO THE PARCELS CREATED HEREBY IS NOT GUARANTEED.

> ROBERT C. WALES R.C.E. 18793 CITY ENGINEER

DEPUTY R.C.E. 11405

TENTATIVE MAP APPROVED OCTOBER 23, 1984

STATE OF CALIFORNIA) COUNTY OF RIVERSIDE)

BEFORE ME, THE UNDERSIGNED, A NOTARY PUBLIC IN AND FOR SAID STATE, PERSONALLY APPEARED MARK A. THOMPSON KNOWN TO ME TO BE ONE OF THE JOINT VENTURERS OF THE JOINT VENTURE THAT EXECUTED THE WITHIN IN-STRUMENT AND ACKNOWLEDGED TO ME THAT HE EXECUTED THE SAME BOTH INDIVIDUALLY AND AS JOINT VENTURERS OF SAID JOINT VENTURE AND THAT SUCH JOINT VENTURE ALSO EXECUTED THE SAME.

WITNESS MY HAND AND OFFICIAL SEAL.

10-5-86 MY COMMISSION EXPIRES



IN THE CITY OF RIVERSIDE, RIVERSIDE COUNTY, CALIFORNIA

SHEET 2 OF 13 SHEETS

PARCEL MAP

19617

BEING A DIVISION OF LOTS 10, 24, 25, 30 AND PORTION OF LOTS 6, 11, 13, 14, 20 23, 26 THROUGH 28, AND 31 THROUGH 33 AND CLARK ST. AND UNNAMED ROAD OF TRACT NO. TWELVE, M.B. 10, PAGES 7 AND 8, BETWEEN LOTS 23 & 33 TOGETHER WITH LOTS 8, 9, 11, 15. AND 16 AND PORTION OF LOTS 6, 7, 10, 13, 14, 17 AND 18 IN BLOCK "B" AND LOTS 11, 15 18, AND PORTION OF LOTS 7 THROUGH 10 AND , CLARK ST. 14 IN BLOCK "C" AND EDGEMONT ST. AND GREVILLEA AVE. OF BURNS AND KARR TRACT, M.B. 15, PAGE 97, ALL RECORDS OF RIVERSIDE COUNTY, CA., LOCATED IN SEC. 3, T. 3 S., R. 4 W., S.B.M.

THE S P GROUP / GREINER

RIVERSIDE, CALIFORNIA

NOVEMBER, 1984

UTILITIES CERTIFICATE

I HEREBY CERTIFY AS FOLIOWS:

WATER FACILITIES

NO WATER FEES AND CHARGES COLLECTED FOR PARCELS NO. 1 THROUGH 95. WILL BE SERVED BY EASTERN, MUNICIPAL WATER DISTRICT.

THE SUBDIVIDER NAMED ON THIS MAP HAS MADE THE REQUIRED ARRANGEMENTS AND PROVISIONS FOR THE INSTALLATION OF ONLY PART OF THE ELECTRIC FACILITIES NECESSARY TO PROVIDE SERVICE TO THE PARCELS SHOWN ON THIS MAP THROUGH THE CANYON SPRINGS ASSESSMENT DISTRICT. BUILDING PERMITS SHALL NOT BE ISSUED FOR ANY BUILDING TO BE LOCATED ON LOT 95 OF THIS MAPUNTIL ADDITIONAL ELECTRIC FACILITIES ARE INSTALLED, REQUIRED FEES ARE DEPOSITED WITH THE CITY PUBLIC UTILITIES DEPARTMENT, OR THE REQUIRED ARRANGEMENTS AND PROVISIONS ARE MADE FOR THE INSTALLATION OF THE ELECTRIC FACILITIES NECESSARY TO PROVIDE ELECTRIC SERVICE TO ALL PARCELS SHOWN ON THIS MAP.

EASEMENTS

ALL PUBLIC UTILITY EASEMENTS SHOWN ARE SUFFICIENT FOR ALL REQUIREMENTS OF THE ELECTRIC DIVISION OF THE DEPARTMENT OF PUBLIC UTILITIES OF THE CITY OF RIVERSIDE.

FRED KRAY

DIRECTOR OF PUBLIC UTILITIES

SIGNATURE OMISSION

PURSUANT TO SECTION 66436 OF THE SUBDIVISION MAP ACT OF THE STATE OF CAL-IFORNIA, THE SIGNATURES OF THE FOLLOWING EASEMENT HOLDERS HAVE BEEN OMIT-

- AN EASEMENT FOR THE HEREINAFTER SPECIFIC PURPOSE AND INCIDENTAL PUR-POSES, IN FAVOR OF EASTERN MUNICIPAL WATER DISTRICT, IN INSTRUMENT RECORDED MARCH 3, 1960 AS INSTRUMENT NO. 28326 OF OFFICIAL RECORDS OF RIVERSIDE COUNTY. SAID EASEMENT IS FOR PIPELINES.
- AN EASEMENT FOR THE HEREINAFTER SPECIFIC PURPOSE AND INCIDENTAL PUR-POSES, IN FAVOR OF THE STATE OF CALIFORNIA, IN INSTRUMENT RECORDED MAY 19, 1969 AS INSTRUMENT, NOS- 48931, 48932 AND 48933 ALL OF OFFICIAL RECORDS OF RIVERSIDE COUNTY. SAID EASEMENT IS FOR PIPELINES.
- 3) AN EASEMENT FOR THE HEREINAFTER SPECIFIC PURPOSE AND INCIDENTAL PUR-POSES, IN FAVOR OF THE METROPOLITAN WATER DISTRICT OF SOUTHERN CALIFOR-NIA, IN INSTRUMENT RECORDED FEBRUARY 26, 1975, AS INSTRUMENT NO. 22382, AND IN INSTRUMENT RECORDED JUNE 23, 1975 AS INSTRUMENT NO. 73761 OF OFFICIAL RECORDS OF RIVERSIDE COUNTY. SAID EASEMENT IS FOR PIPELINES.
- 4) AN EASEMENT FOR EITHER OR BOTH POLE LINES, CONDUITS OR UNDERGROUND FACILITIES AND INCIDENTAL PURPOSES, IN FAVOR OF SOUTHERN CALIFORNIA EDISON COMPANY, IN INSTRUMENT RECORDED JANUARY 30, 1978, AS INSTRUMENT NO. 18384 OF OFFICIAL RECORDS OF RIVERSIDE COUNTY.
- 5) AN EASEMENT FOR EITHER OR BOTH POLE LINES, CONDUITS OR UNDERGROUND FACILITIES AND INCIDENTAL PURPOSES, IN FAVOR OF CALIFORNIA ELECTRIC POWER COMPANY, IN INSTRUMENT RECORDED NOVEMBER 22, 1955 IN BOOK 1823 PAGE 519 OF OFFICIAL RECORDS OF RIVERSIDE COUNTY. SAID EASEMENT NOW IN FAVOR OF SOUTHERN CALIFORNIA EDISON COMPANY.
- AN EASEMENT FOR THE HEREINAFTER SPECIFIC PURPOSE AND INCIDENTAL PUR-POSES, IN FAVOR OF CALIFORNIA WATER AND TELEPHONE COMPANY, IN INSTRU-MENT RECORDED APRIL 9, 1957 IN BOOK 2068 PAGE 509 OF OFFICIAL RECORDS OF RIVERSIDE COUNTY. - SAID EASEMENT IS NOW IN FAVOR OF GENERAL TELE-PHONE OF CALIFORNIA.
- 7) AN EASEMENT FOR EITHER OR BOTH POLE LINES, CONDUITS OR UNDERGROUND FACILITIES AND INCIDENTAL PURPOSES, IN FAVOR OF CALIFORNIA ELECTRIC POWER COMPANY, IN INSTRUMENT RECORDED APRIL 22, 1960 AS INSTRUMENT NO. 36191 OF OFFICIAL RECORDS OF RIVERSIDE COUNTY. SAID EASEMENT CANNOT BE LOCATED FROM THE RECORDS. SAID EASEMENT IS NOW IN FAVOR OF SOUTHERN CALIFORNIA EDISON COMPANY.

SEPARATE INSTRUMENT NOTIFICATION

PURSUANT TO SECTION 66445(h) OF THE SUBDIVISION MAP ACT OF THE STATE OF CALIFORNIA. THE FOLLOWING REFERENCE TO AN INSTRUMENT RECORDED CONCURRENTLY WITH PARCEL MAP 19617 IS PROVIDED:

- 1. LOT B THROUGH LOT J CONVEYED TO THE CITY OF RIVERSIDE BY GRANT DEED UNDER SEPARATE INSTRUMENT RECORDED MAY 8 1985 AS INSTRUMENT NO. 97759 , OFFICIAL RECORDS OF RIVERSIDE COUNTY, CALIFORNIA.
- 2. LOT A CONVEYED TO THE CITY OF RIVERSIDE BY GRANT DEED UNDER SEPARATE INSTRUMENT RECORDED May 8 1085 AS INSTRUMENT NO. 27758, OFFICIAL RECORDS OF RIVERSIDE COUNTY, CALIFORNIA.

FIRST AMERICAN TITLE INSURANCE COMPANY, A CALIFORNIA CORPORATION AS TRUSTEE UNDER DEED OF TRUST RECORDED MAY 4, 1982 AS INSTRUMENT NO. 76004 O.R. RI-VERSIDE COUNTY, CALIFORNIA.

STATE OF CALIFORNIA) COUNTY OF RIVERSIDE)

ON THIS 29 DAY OF April, 1985, BEFORE ME VICKIE THORP, A NOTARY PUBLIC IN AND FOR SAID COUNTY AND STATE, PERSONALLY APPEARED ROSELICK W. Johnston, KNOWN TO ME TO BE THE Ast. VICE PESS., AND Hal Thomas, KNOWN TO ME TO BE THE Ast. Secretary, OF FIRST AMERICAN TITLE INSURANCE COMPANY, A CORPORATION, THE CORPORATION THAT EXECUTED THE WITHIN INSTRUMENT AND KNOWN TO ME THE PERSONS WHO EXECUTED THE WITHIN INSTRUMENT ON BEHALF OF SAID CORPORATION AND ACKNOWLEDGED TO ME THAT SUCH CORPORATION EXECUTED THE SAME.

MY COMMISSION EXPIRES 9-6-88

WITNESS MY HAND AND OFFICIAL SEAL

NOTARY PUBLIC IN AND FOR SAID COUNTY AND STATE

WELLS FARGO BANK, N.A., A NATIONAL BANKING ASSOCIATION, BENEFICIARY UNDER INSTRUMENT NO. 47789 O.R. RIVERSIDE COUNTY, RECORDED MARCH 8, 1984.

STATE OF CALIFORNIA COUNTY OF LOS ANGELES)


___, 198<u>5</u> before me <u>M. SEIWELL</u> ON THIS 18 th DAY OF APRIL NOTARY PUBLIC IN AND FOR SAID COUNTY AND STATE PERSONALLY APPEARED JAMES C. POFF KNOWN TO ME TO BE THE VICE PRESIDENT, AND

KNOWN TO ME TO BE THE BANK, N.A., A NATIONAL BANKING ASSOCIATION, AS BENEFICIARY, THE ASSOCIATION THAT EXECUTED THE WITHIN INSTRUMENT AND KNOWN TO ME TO BE THE PERSONS WHO EXECUTED THE WITHIN INSTRUMENT ON BEHALF OF THE ASSOCIATION THEREIN NAMED AND ACKNOWLEDGED TO ME THAT SUCH ASSOCIATION EXECUTED THE WITHIN INSTRUMENT PURSUANT TO ITS BYLAWS OR A RESOLUTION OF ITS BOARD OF DIRECTORS.

MY COMMISSION EXPIRES 9-14-85

WITNESS MY HAND AND OFFICIAL SEAL

NOTARY PUBLIC IN AND FOR SAID COUNTY AND STATE



CITY TREASURER'S CERTIFICATE

I HEREBY CERTIFY THAT ACCORDING TO THE RECORDS OF THIS OFFICE AS OF THIS DATE, THE REAL PROPERTY SHOWN ON THIS MAP IS NOT SUBJECT TO ANY SPECIAL ASSESSMENTS, BONDS, AND/OR LIENS WHICH HAVE NOT BEEN PAID IN FULL.

THIS CERTIFICATE DOES NOT INCLUDE ANY SPECIAL ASSESSMENTS, THE BONDS OF WHICH HAVE NOT BECOME A LIEN UPON SAID PROPERTY.

DATE April 25, 1981

H.E. BREWER CITY TREASURER

BY HE. Bremen

TAX BOND CERTIFICATE

I HEREBY CERTIFY THAT A BOND IN THE SUM OF \$ 65 500.00 HAS BEEN EXECUTED AND FILED WITH THE BOARD OF SUPERVISORS OF THE COUNTY OF RIVERSIDE, CALIFORNIA, CONDITIONED UPON THE PAYMENT OF ALL TAXES, STATE, COUNTY, MUNICIPAL OR LOCAL, AND ALL SPECIAL ASSESSMENTS COLLECTED AS TAXES WHICH AT THE TIME OF FILING OF THIS MAP WITH THE COUNTY RECORDED ARE A LIEN AGAINST SAID PROPERTY BUT NOT YET PAYABLE AND SAID BOND HAS BEEN DULY APPROVED BY SAID BOARD OF SUPERVISORS.

DATED MA48, 1985

GERALD MALONEY, CLERK OF THE BOARD OF SUPERVISORS

BY: R. D. Olwan

IN THE CITY OF RIVERSIDE, RIVERSIDE COUNTY, CALIFORNIA

SHEET 3 OF 13 SHEETS

PARCEL MAP

19617

BEING A DIVISION OF LOTS 10. 24, 25, 30 AND PORTION OF LOTS 6, 11, 13, 14, 20 23, 26 THROUGH 28, AND 31 THROUGH 33 AND CLARK ST. AND UNNAMED ROAD BETWEEN LOTS 23 & 33 OF TRACT NO. TWELVE, M.B. 10, PAGES 7 AND 8, TOGETHER WITH LOTS 8, 9, 11, 15, AND 16 AND PORTION OF LOTS 6, 7, 10, 13, 14, 17 AND 18 IN BLOCK "B" AND LOTS 11, 15 18, AND PORTION OF LOTS 7 THROUGH 10 AND 14 IN BLOCK "C" AND EDGEMONT ST., CLARK ST. AND GREVILLEA AVE. OF BURNS AND KARR TRACT, M.B. 15, PAGE 97, ALL RECORDS OF RIVERSIDE COUNTY, CA., LOCATED IN SEC. 3, T. 3 S., R. 4 W., S.B.M.

THE S P GROUP / GREINER

RIVERSIDE, CALIFORNIA

NOVEMBER, 1984

ENGINEER'S NOTES:

- INDICATES FOUND MONUMENTS AS NOTED.
- O INDICATES SET 1" I.P. WITH PLASTIC PLUG STAMPED RCE 26821, FLUSH UNLESS OTHERWISE NOTED.

1" I.P. WITH PLASTIC PLUG STAMPED RCE 26821 SET AT ALL PARCELS AND LOT CORNERS, BC'S and EC'S.

SEE SHEET 13 FOR DESCRIPTION OF FOUND/SET MONUMENTS ALONG PARCEL MAP BOUNDARY AND STREETS.

ALL DISTANCES ARE MEASURED IN FEET AND DECIMAL PARTS THEREOF.

THE BASIS OF BEARINGS IS THE CENTERLINE OF EUCALYPTUS AVENUE BEARING S 89° 50', 09" E PER R/S 62/53-56, RIVERSIDE COUNTY RECORDS.

STATE

LOT

EUCALYPTUS

HIGHWAY 60 85 88 89 CANYON SXX 93 82 . | SHT._/ 95 SEE SHT. 12 91 SEE SHT. 9 PARKWAY LOT G *30* 60 SEE SHT. SEE SHT. 3/ SEE GATEWAY LOT F -DRIVE -9 *5*3 INTERST 37 SEE SHT. 48 45 SEE 7 SHT. SCALE: 1 =400' 30

50

19

AVENUE

19617

BEING A DIVISION OF LOTS 10, 24, 25, 30 AND PORTION OF LOTS 6, 11, 13, 14, 2023, 26 THROUGH 28, AND 31 THROUGH 33 AND CLARK ST. AND UNNAMED ROAD BETWEEN LOTS 23 & 33 OF TRACT NO. TWELVE, M.B. 10, PAGES 7 AND 8, TOGETHER WITH LOTS 8, 9, 11, 15, AND 16 AND PORTION OF LOTS 6, 7, 10, 13, 14, 17 AND 18 IN BLOCK "B" AND LOTS 11, 15 18, AND PORTION OF LOTS 7 THROUGH 10 AND 14 IN BLOCK "C" AND EDGEMONT ST., CLARK ST. AND GREVILLEA AVE. OF BURNS AND KARR TRACT, M.B. 15, PAGE 97. ALL RECORDS OF RIVERSIDE COUNTY, CA., LOCATED IN SEC. 3, T. 3 S., R. 4 W., S.B.M.

IN THE CITY OF RIVERSIDE, RIVERSIDE COUNTY, CALIFORNIA

THE SP GROUP RIVERSIDE, CALIFORNIA NOVEMBER, 1984

NUMBERED COURSES DISTANCE REF. NO. BEARING N 0° 9'51 E N 0° 8'54 E N75°23'22 W 123.11 170.07 163.53 N89°50' 9 W N45° 9'51 E 139, 64 CURVE DATA 20.00 CURVE NO. RADIUS DELTA LENGTH TAN N45°49'56"H N45°49'56"13"E N89°50"13"H N44° 9"51"E N45°50' 9"H N 0° 3' 9"H N32°23' 4"H 26°26'39" 45°50' 0" 10°41'45" 60.00 130.00 118, 57 130.00 90.00 1010.00 38.05 94.55 71.99 188.54 732.07 8.00 155.99 37.00 33.57 T 12 T 13 T 14 40°16'45" 2°29'46" 3°27'58" 3°10'49" 106.35 64.92 90.17 290.00 2980.00 2980.00 T 15 T 16 2980.00 2°55'17" 0°41'28" 22°19'49" Ť 17 N10°41 '59 W 2980, 00 2945.00 290.00 35.53 113.02 Ť 18 N45°49'56 W N89°50° 9°M N89°51° 6°M N45°49'56°M N29°34'51°E N45°50' 19°M N 0° 8'54°E C 11 C 12 C 13 17°56'56" 3°34'20" 7° 7'25" 90. 85 62. 97 125. 58 290.00 1010.00 38.18 1010.00 T 22 T 23 11°21'15" 0° 7'45" C 14 C 15 45.00 8.92 4.47 _15.05 2945.00 3.32

ENGINEER'S NOTES:

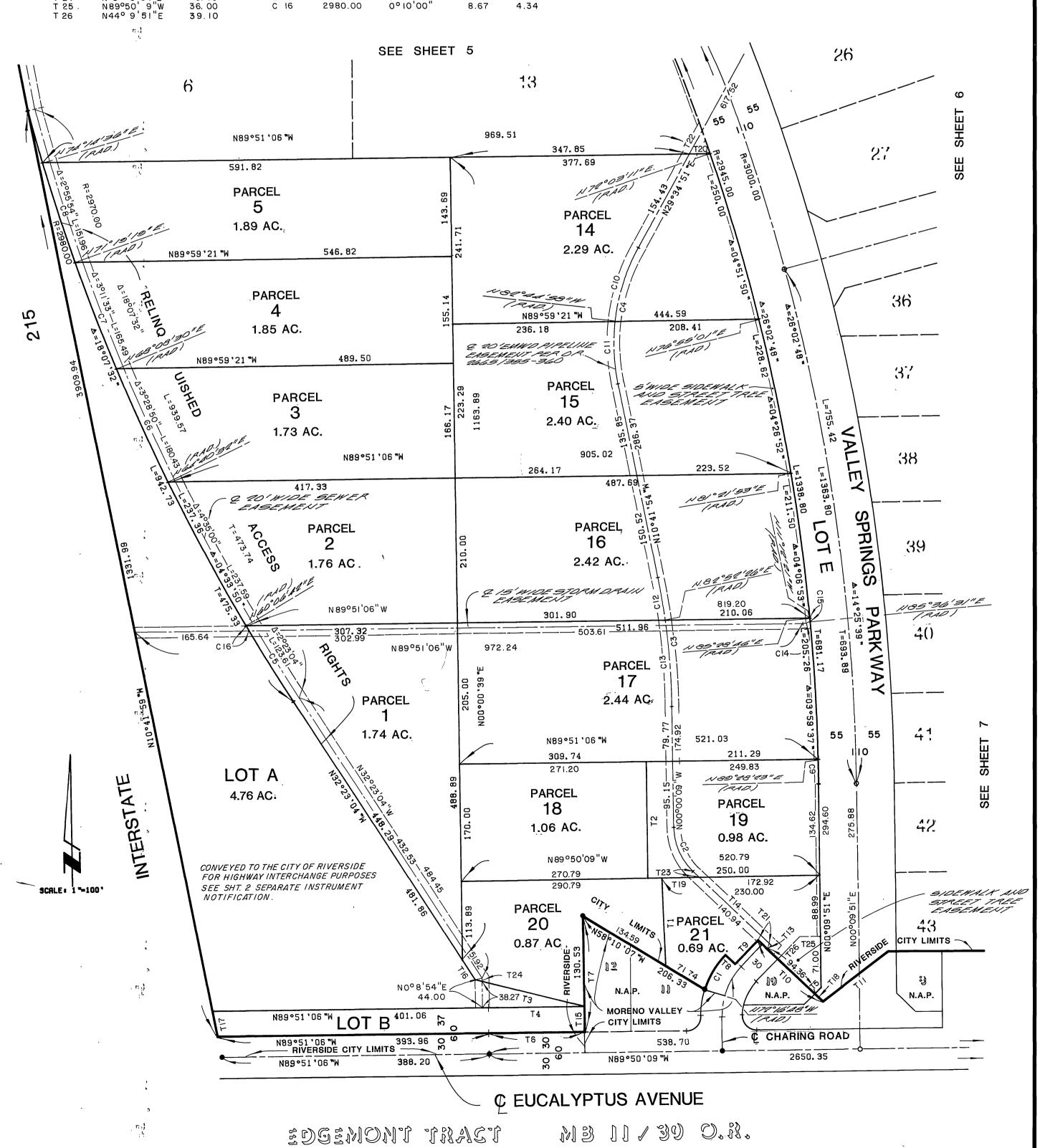
- INDICATES FOUND MONUMENTS AS NOTED.
- O INDICATES SET 1" I.P. WITH PLASTIC PLUG STAMPED RCE 26821, FLUSH UNLESS OTHERWISE NOTED.

1" I.P. WITH PLASTIC PLUG STAMPED RCE 26821 SET AT ALL PARCELS AND LOT CORNERS, BC'S and EC'S.

SEE SHEET 13 FOR DESCRIPTION OF FOUND/SET MONUMENTS ALONG PARCEL MAP BOUNDARY AND STREETS.

ALL DISTANCES ARE MEASURED IN FEET AND DECIMAL PARTS THEREOF.

THE BASIS OF BEARINGS IS THE CENTERLINE OF EUCALYPTUS AVENUE BEARING S 89° 50' 09" E PER R/S 62/53-56, RIVERSIDE COUNTY RECORDS.



F; (3

IN THE CITY OF RIVERSIDE, RIVERSIDE COUNTY, CALIFORNIA

SHEET 5 OF 13 SHEETS

PARCEL MAP 19617

BEING A DIVISION OF LOTS 10, 24, 25, 30 AND PORTION OF LOTS 6, 11, 13, 14, 20 23, 26 THROUGH 28, AND 31 THROUGH 33 AND CLARK ST. AND UNNAMED ROAD BETWEEN LOTS 23 & 33 OF TRACT NO. TWELVE, M.B. 10, PAGES 7 AND 8, TOGETHER WITH LOTS 8, 9, 11, 15, AND 16 AND PORTION OF LOTS 6, 7, 10, 13, 14, 17 AND 18 IN BLOCK "B" AND LOTS 11, 15 18, AND PORTION OF LOTS 7 THROUGH 10 AND 14 IN BLOCK "C" AND EDGEMONT ST., CLARK ST. AND GREVILLEA AVE. OF BURNS AND KARR TRACT, M.B. 15, PAGE 97, ALL RECORDS OF RIVERSIDE COUNTY, CA., LOCATED IN SEC. 3, T. 3 S., R. 4 W., S.B.M.

NOVEMBER, 1984

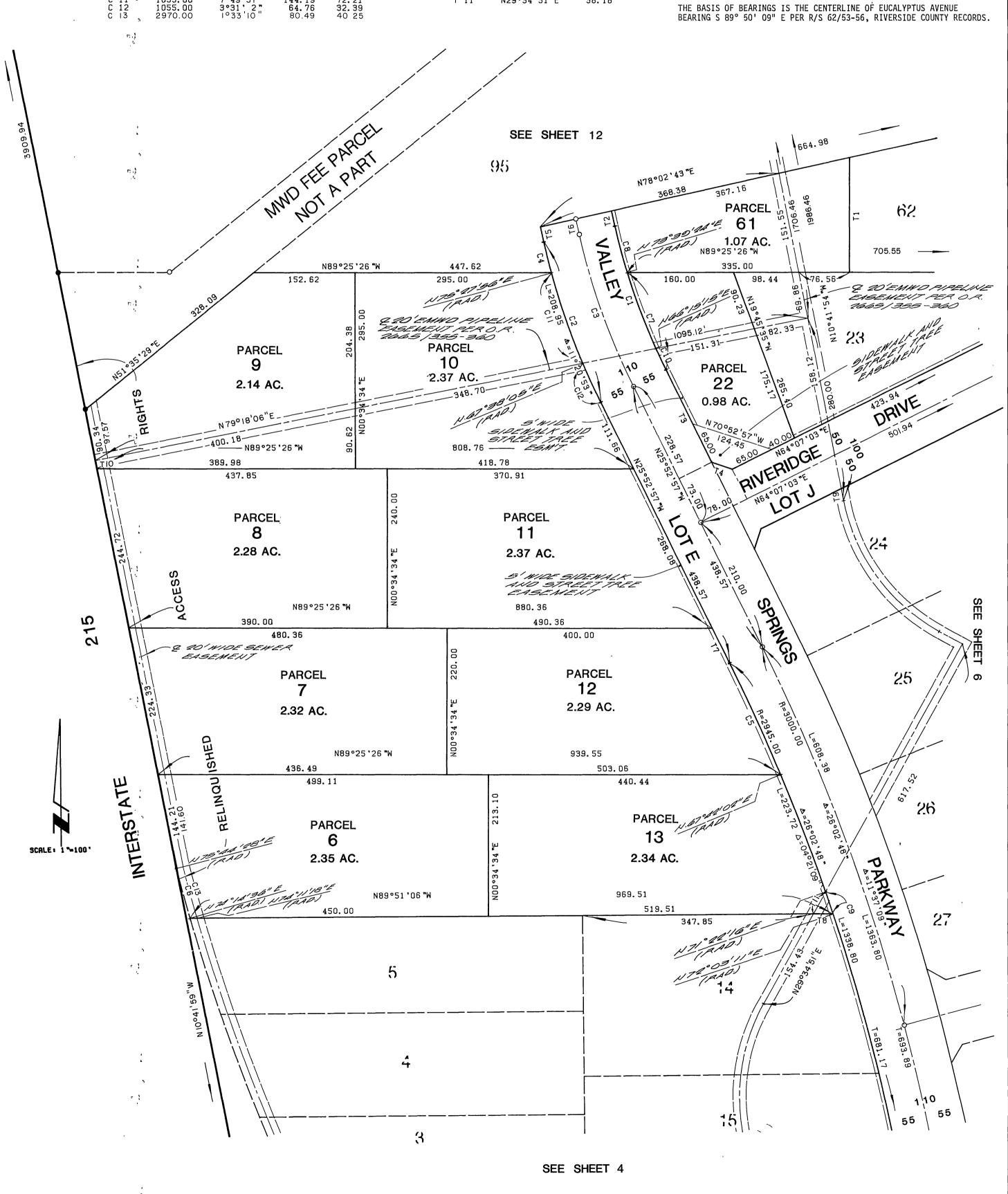
THE S P GROUP / GREINER

ER RIVERSIDE, CALIFORNIA

CURVE DATA				NUMBERED COURSES		
CURVE NO.	RADIUS	DELTA	LENGTH	TAN	REF. NO. BEARING DISTANCE	
123456789	945.00 1055.00 1000.00 1055.00 2945.00 2980.00 945.00 2945.00	13°55'40" 13°55'40" 13°55'40" 2°34'48" 3°34'59" 1°29'52" 9°32'21" 4°23'20" 0°40'55"	229. 72 256. 46 243. 09 47. 50 184. 17 77. 93 72. 39 35. 05	115. 43 128. 86 122. 15 23. 76 92. 11 38. 95 78. 85 36. 21 17. 52	T 1 N 0°34'34"E 172.23 T 2 N11°57'17"W 23.13 T 3 N25°52'57"W 155.57 T 4 N70°52'57"W 32.53 T 5 N11°57'17"W 23.13 T 6 N11°57'17"W 23.13 T 7 N25°52'57"W 58.83 T 8 N89°51'6"W 29.84	
C 10 ,	945.00 1055.00	2° 8'12" 7°49'51"	35.24 144.19	17.62 72.21	T 10 N10°41'59"W 12.63	

ENGINEER'S NOTES:

- INDICATES FOUND MONUMENTS AS NOTED.
- O INDICATES SET 1" I.P. WITH PLASTIC PLUG STAMPED RCE 26821, FLUSH UNLESS OTHERWISE NOTED.
- 1" I.P. WITH PLASTIC PLUG STAMPED RCE 26821 SET AT ALL PARCELS AND LOT CORNERS, BC'S and EC'S.
- SEE SHEET 13 FOR DESCRIPTION OF FOUND/SET MONUMENTS ALONG PARCEL MAP BOUNDARY AND STREETS.
- ALL DISTANCES ARE MEASURED IN FEET AND DECIMAL PARTS THEREOF.



8/0

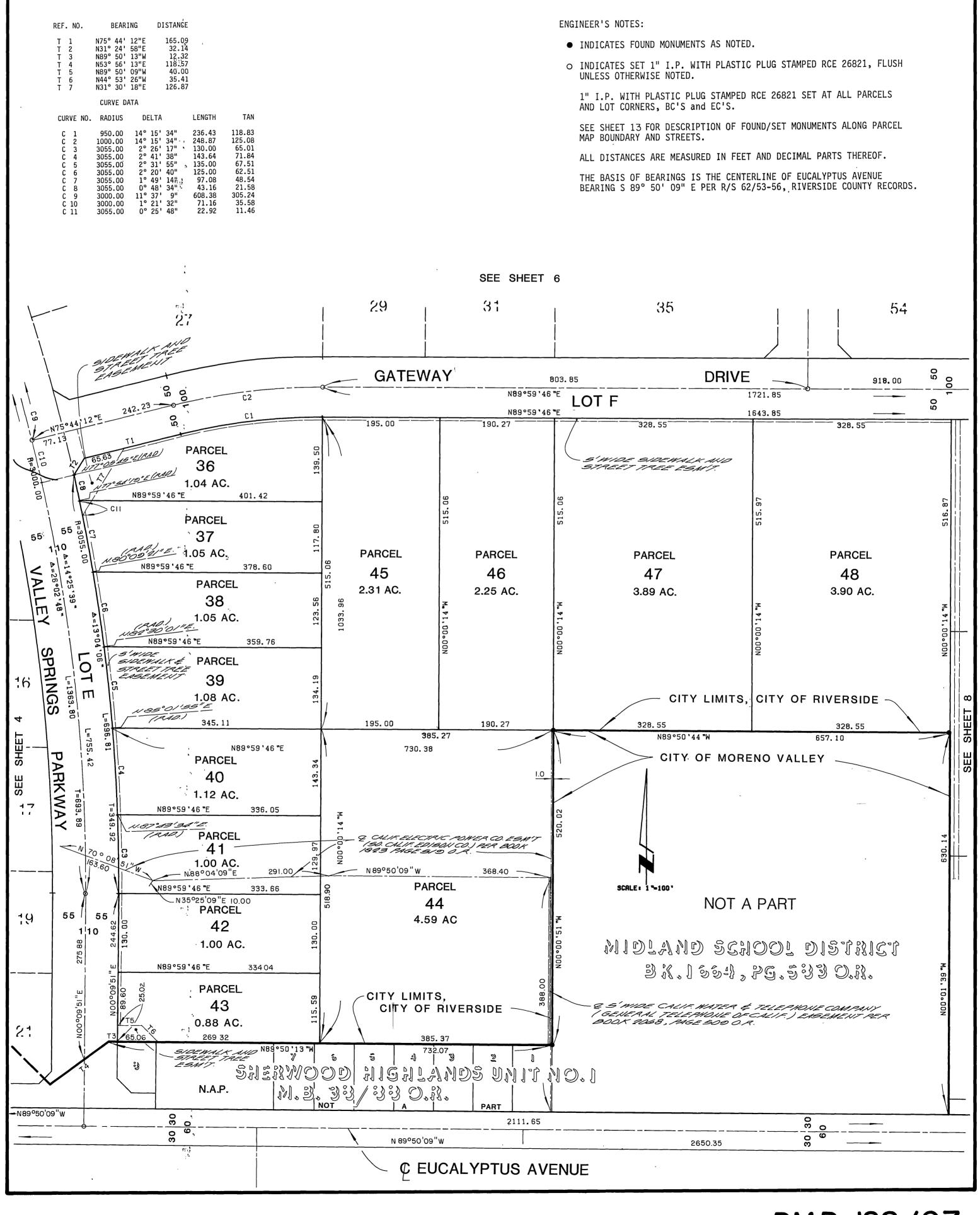
IN THE CITY OF RIVERSIDE, RIVERSIDE COUNTY, CALIFORNIA

SHEET 7 OF 13 SHEETS

PARCEL MAP 19617

BEING A DIVISION OF LOTS 10, 24, 25, 30 AND PORTION OF LOTS 6, 11, 13, 14, 20 23, 26 THROUGH 28, AND 31 THROUGH 33 AND CLARK ST. AND UNNAMED ROAD BETWEEN LOTS 23 & 33 OF TRACT NO. TWELVE, M.B. 10. PAGES 7 AND 8, TOGETHER WITH LOTS 8, 9, 11, 15, AND 16 AND PORTION OF LOTS 6, 7, 10. 13, 14, 17 AND 18 IN BLOCK "B" AND LOTS 11, 15 18, AND PORTION OF LOTS 7 THROUGH 10 AND 14 IN BLOCK "C" AND EDGEMONT ST., CLARK ST. AND GREVILLEA AVE. OF BURNS AND KARR TRACT, M.B. 15, PAGE 97, ALL RECORDS OF RIVERSIDE COUNTY, CA., LOCATED IN SEC. 3, T. 3 S., R. 4 W., S.B.M.

THE SP GROUP RIVERSIDE, CALIFORNIA
NOVEMBER, 1984



50

1|00

PARCEL

54

2.02 AC.

- G'WIDE GIDEWALK É STREET TREE EAGEMENT

N89°59'46"E

N89°59'46 "E

GATEWAY

315.73

N89°59'46 **"**E

ENGINEER'S NOTES:

CURVE NO.

C 1 C 2

RADIUS

22. 50

DELTA

1°16'24' 45°01'25

LENGTH

17.68

TAN

9.33

INDICATES FOUND MONUMENTS AS NOTED.

MAP BOUNDARY AND STREETS.

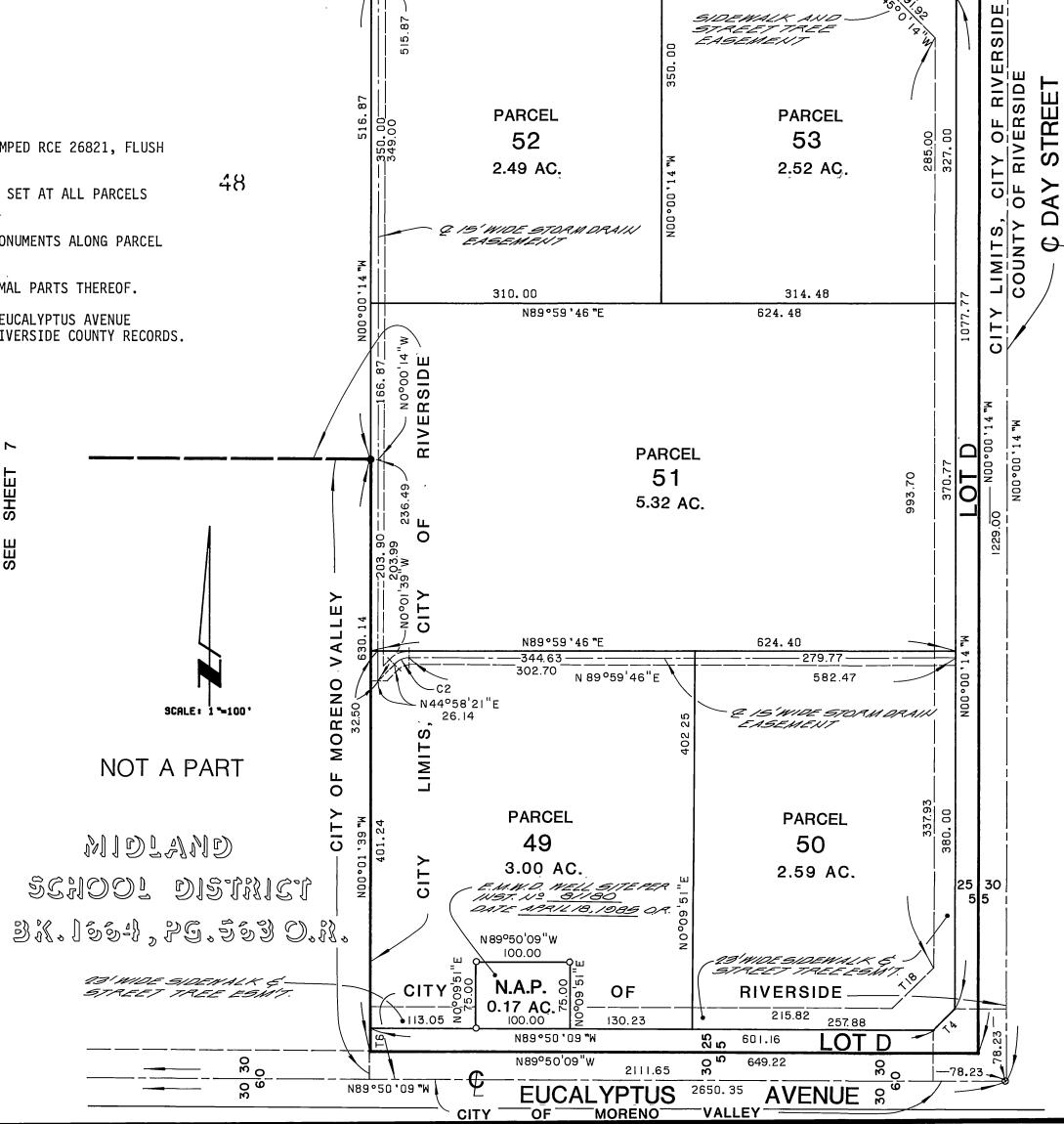
INDICATES SET 1" I.P. WITH PLASTIC PLUG STAMPED RCE 26821, FLUSH UNLESS OTHERWISE NOTED.

1" I.P. WITH PLASTIC PLUG STAMPED RCE 26821 SET AT ALL PARCELS AND LOT CORNERS, BC'S and EC'S.

SEE SHEET 13 FOR DESCRIPTION OF FOUND/SET MONUMENTS ALONG PARCEL

ALL DISTANCES ARE MEASURED IN FEET AND DECIMAL PARTS THEREOF.

THE BASIS OF BEARINGS IS THE CENTERLINE OF EUCALYPTUS AVENUE BEARING S 89° 50' 09" E PER R/S 62/53-56, RIVERSIDE COUNTY RECORDS.



30

73.00

65.00

5 5

PARCEL

57

2.26 AC.

EASEMENT

226.48

767.00

1721.85

DRIVE

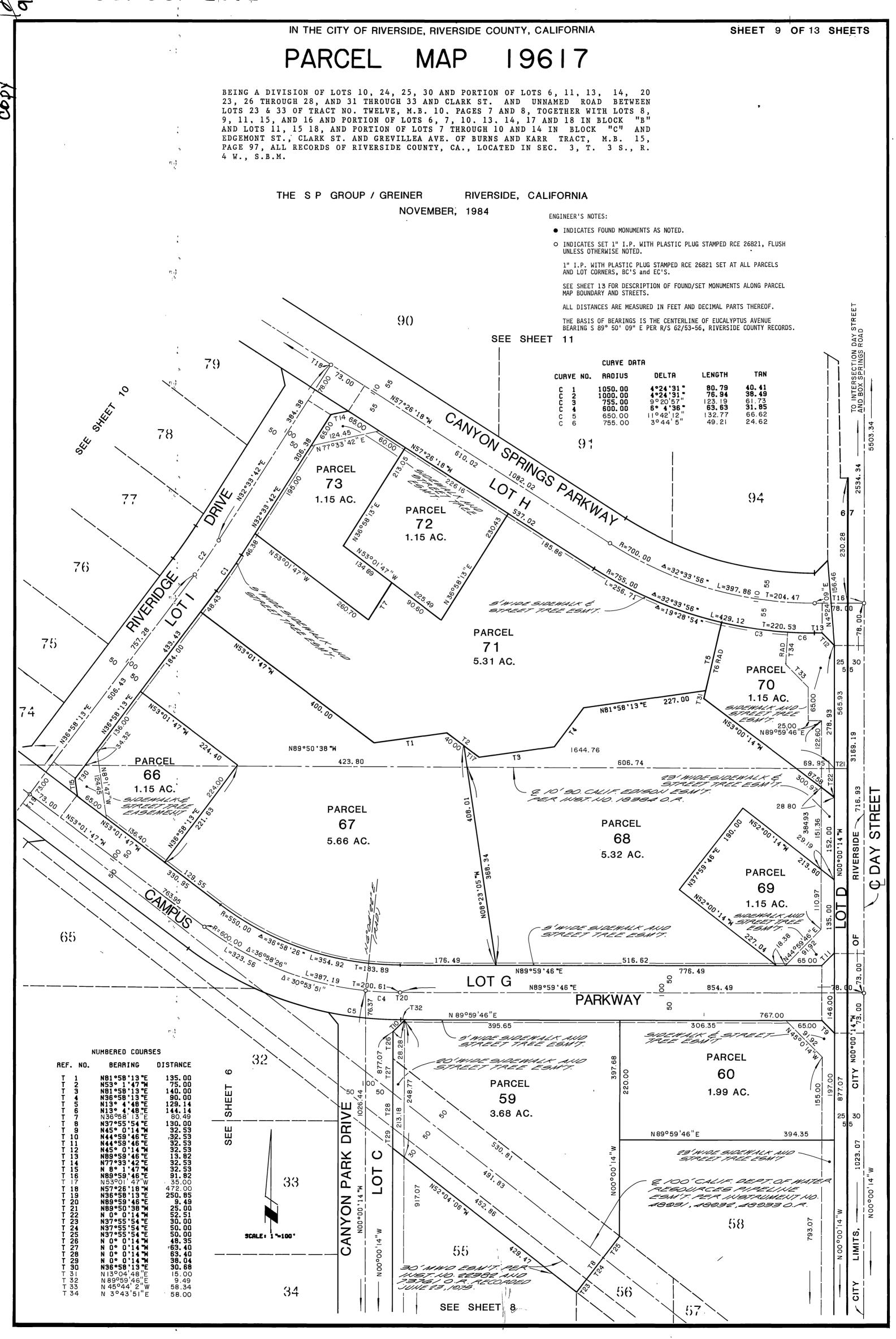
1643.85

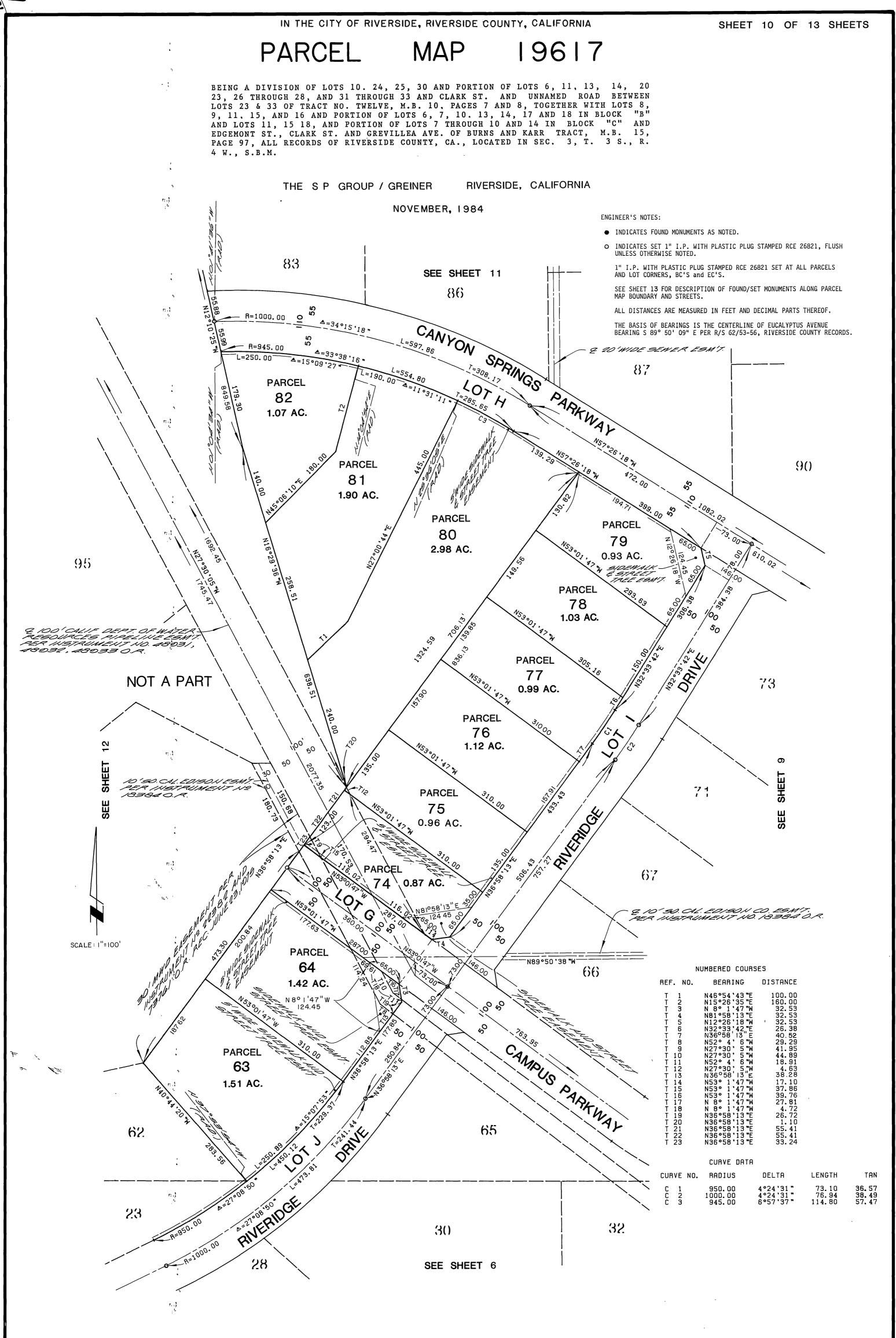
_178.51

918.00

LOT F

310.00





19617

PARCEL MAP

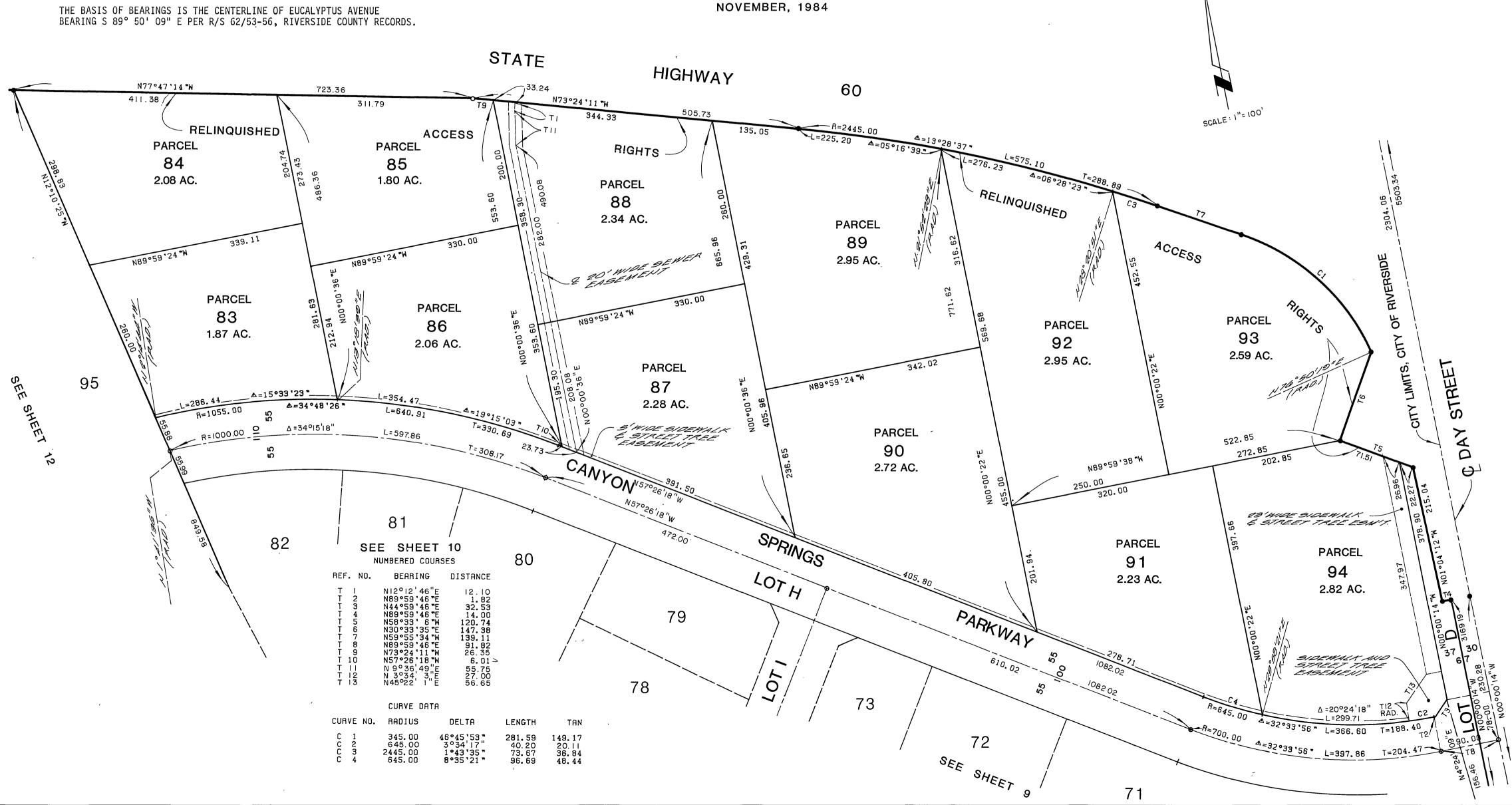
P.M.B.

ENGINEER'S NOTES:

- INDICATES FOUND MONUMENTS AS NOTED.
- O INDICATES SET 1" I.P. WITH PLASTIC PLUG STAMPED RCE 26821, FLUSH UNLESS OTHERWISE NOTED.
 - 1" I.P. WITH PLASTIC PLUG STAMPED RCE 26821 SET AT ALL PARCELS AND LOT CORNERS, BC'S and EC'S.
- SEE SHEET 13 FOR DESCRIPTION OF FOUND/SET MONUMENTS ALONG PARCEL MAP BOUNDARY AND STREETS.
 - ALL DISTANCES ARE MEASURED IN FEET AND DECIMAL PARTS THEREOF.
 - THE BASIS OF BEARINGS IS THE CENTERLINE OF EUCALYPTUS AVENUE

BEING A DIVISION OF LOTS 10, 24, 25, 30 AND PORTION OF LOTS 6, 11, 13, 14, 20 23, 26 THROUGH 28, AND 31 THROUGH 33 AND CLARK ST. AND UNNAMED ROAD BETWEEN LOTS 23 & 33 OF TRACT NO. TWELVE, M.B. 10. PAGES 7 AND 8, TOGETHER WITH LOTS 8, 9, 11, 15, AND 16 AND PORTION OF LOTS 6, 7, 10, 13, 14, 17 AND 18 IN BLOCK "B" AND LOTS 11, 15 18, AND PORTION OF LOTS 7 THROUGH 10 AND 14 IN BLOCK "C" AND EDGEMONT ST., CLARK ST. AND GREVILLEA AVE. OF BURNS AND KARR TRACT, M.B. 15, PAGE 97, ALL RECORDS OF RIVERSIDE COUNTY, CA., LOCATED IN SEC. 3, T. 3 S., R. 4 W., S.B.M.

THE SP GROUP / GREINER RIVERSIDE, CALIFORNIA



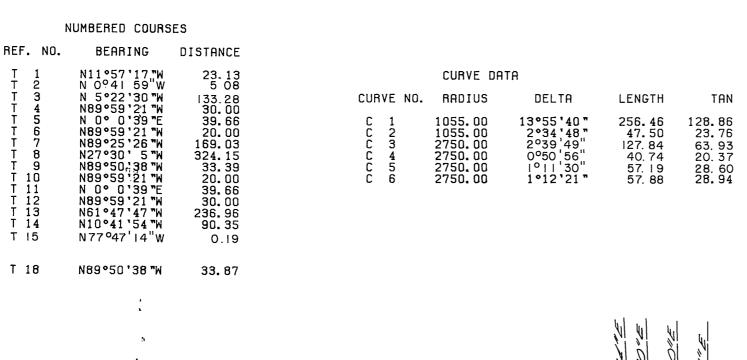
و ا دا

SCALE: 1 =200

PARCEL MAP 19617

BEING A DIVISION OF LOTS 10, 24, 25, 30 AND PORTION OF LOTS 6, 11, 13, 14, 20 23, 26 THROUGH 28, AND 31 THROUGH 33 AND CLARK ST. AND UNNAMED ROAD BETWEEN LOTS 23 & 33 OF TRACT NO. TWELVE, M.B. 10. PAGES 7 AND 8, TOGETHER WITH LOTS 8, 9, 11, 15, AND 16 AND PORTION OF LOTS 6, 7, 10. 13, 14, 17 AND 18 IN BLOCK "B" AND LOTS 11, 15 18, AND PORTION OF LOTS 7 THROUGH 10 AND 14 IN BLOCK "C" AND EDGEMONT ST., CLARK ST. AND GREVILLEA AVE. OF BURNS AND KARR TRACT, M.B. 15, PAGE 97, ALL RECORDS OF RIVERSIDE COUNTY, CA., LOCATED IN SEC. 3, T. 3 S., R. 4 W., S.B.M.

THE S P GROUP / GREINER RIVERSIDE, CALIFORNIA NOVEMBER, 1984

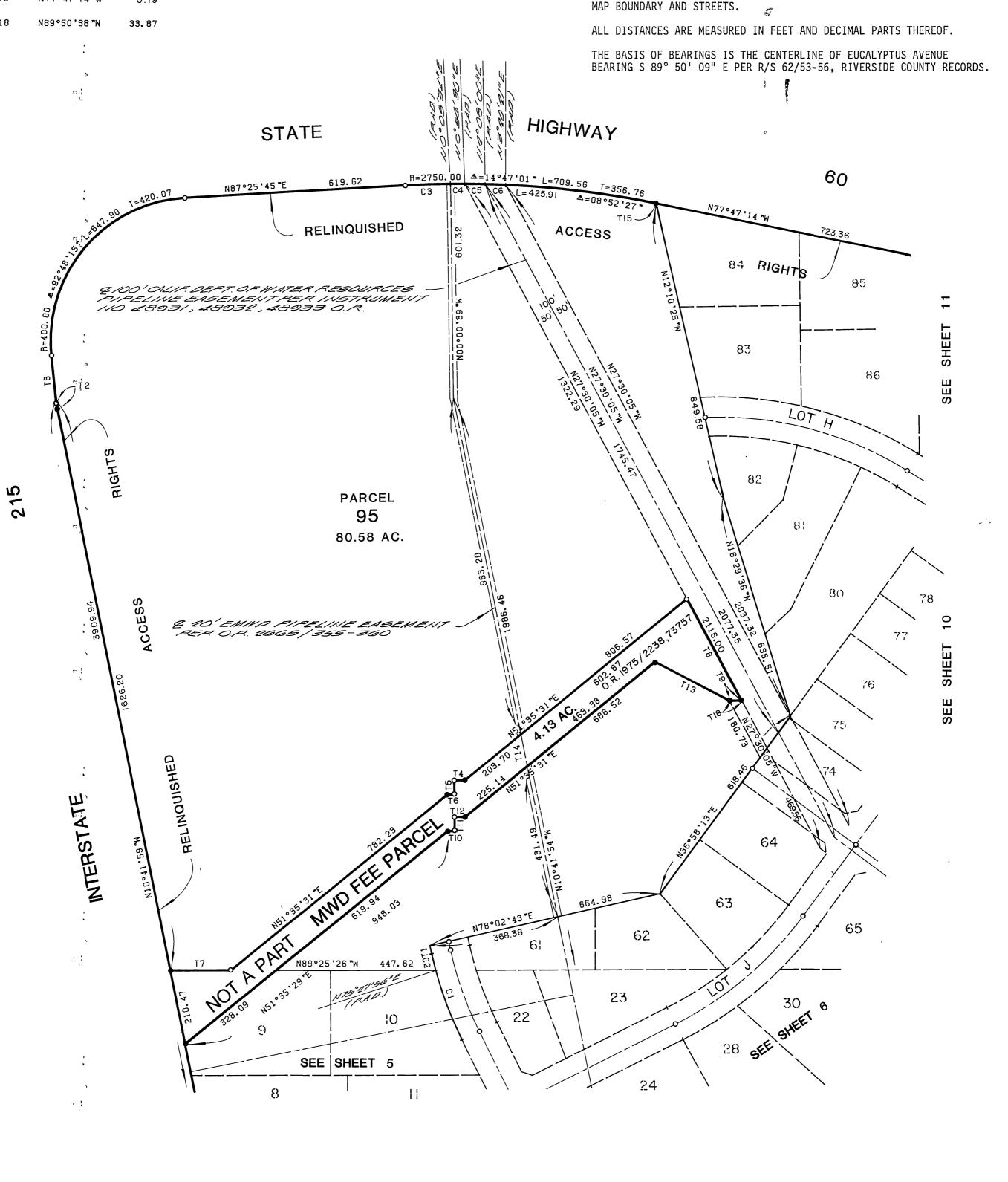


ENGINEER'S NOTES:

- INDICATES FOUND MONUMENTS AS NOTED.
- INDICATES SET 1" I.P. WITH PLASTIC PLUG STAMPED RCE 26821, FLUSH UNLESS OTHERWISE NOTED.

1" I.P. WITH PLASTIC PLUG STAMPED RCE 26821 SET AT ALL PARCELS AND LOT CORNERS, BC'S and EC'S.

SEE SHEET 13 FOR DESCRIPTION OF FOUND/SET MONUMENTS ALONG PARCEL MAP ROUNDARY AND STREETS



IN THE CITY OF RIVERSIDE, RIVERSIDE COUNTY, CALIFORNIA SHEET 13 OF 13 SHEETS PARCEL MAP 19617 BEING A DIVISION OF LOTS 10. 24, 25, 30 AND PORTION OF LOTS 6, 11, 13, 14, 20 23, 26 THROUGH 28, AND 31 THROUGH 33 AND CLARK ST. AND UNNAMED ROAD BETWEEN LOTS 23 & 33 OF TRACT NO. TWELVE, M.B. 10. PAGES 7 AND 8, TOGETHER WITH LOTS 8, 9, 11, 15, AND 16 AND PORTION OF LOTS 6, 7, 10, 13, 14, 17 AND 18 IN BLOCK "B" AND LOTS 11, 15 18, AND PORTION OF LOTS 7 THROUGH 10 AND 14 IN BLOCK "C" AND EDGEMONT ST., CLARK ST. AND GREVILLEA AVE. OF BURNS AND KARR TRACT, M.B. 15, PAGE 97, ALL RECORDS OF RIVERSIDE COUNTY, CA., LOCATED IN SEC. 3, T. 3 S., R. 4 W., S.B.M. THE S P GROUP / GREINER RIVERSIDE, CALIFORNIA NOVEMBER, 1984 CURVE DATA NUMBERED COURSES ENGINEER'S NOTES: r FD. 2"II.P W/BRAGG CAP STAMPED LG 3708 PER CURVE NO. RADIUS DISTANCE DELTA LENGTH INDICATES FOUND MONUMENTS AS NOTED. R/5 62/53-56 46°45'53" 281.59 13°28'37" 14°47' 1" 92°48'15" 575.11 N 1° 4' 12" W 2445.00 288.89 215.04 N 58° 33' 6" W 120.74 709.56 2750.00 356.76 INDICATES SET 1" I.P. WITH PLASTIC PLUG STAMPED RCE 26821, FLUSH N 30° 33' 35" E 647.90 420.07 147.38 400.00 UNLESS OTHERWISE NOTED. 139.11 130.00 26°26'39" 60.00 30.54 N 73° 24' 11" W 50**5.73** 133.28 1" I.P. WITH PLASTIC PLUG STAMPED RCE 26821 SET AT ALL PARCELS AND LOT CORNERS, BC'S and EC'S. ALL DISTANCES ARE MEASURED IN FEET AND DECIMAL PARTS THEREOF. THE BASIS OF BEARINGS IS THE CENTERLINE OF EUCALYPTUS AVENUE 118.57 BEARING S 89° 50' 09" E PER R/S 62/53-56, RIVERSIDE COUNTY RECORDS. N 89° 59' 21" W N 27° 30' 5" W IFO. WELL MON. W. 2/4" BRASS CAP FD 3/11"| PTAG RCE 9876, IN 14"CLAY PIPE DOWN 05" DOWN O.S' STAMPED CALIFORNIA DIVISION N 89° 50' STATE NO REF. N20°40'31"W 0.23' N 61° 47' 47" W 30.00 HIGHWAY 39.66 T 26 N 89° 59' 21" W 20.00 N 10° 41' 59" W N 89°51' 06" W 60 N87°25'45"E 619.62 N77°47'14 W N86°56'12"E 0.27' N73°18'24"E 0.23" FD. 3/4 /.P. TAG RCE 9876 PIN BRASS CAP DONN O.O STAMPED -FO. "C'ENAIL & THG RCE 9876 IN FOOTING. NO REF. 510°41'59"E 5.08' 586°00'00"E 0.24 CALIFORNIA DIVISIONI OF HIGHWAYS CANYON ÐÐ N87°31'40"E N87°37'20"E 0.16' N85°02'27"E3 ACE 0876 INA" CLAY DONNOS NO REF. 3 FO. Q'T, R. TAG 19 3708 PER RS 62/53-56 DONN O. 1 10 10 PARKWAY FO. 241. P. THG 3708-PER RS 62/53-56 DONNOS' FO WELL MONUMENT 21/2"BRASS CAP DOWN 0.9"STAMPED Fd. 6"X6" Concrete Postwith Copper Wire, Flush with Surface. Held for E. CALIFORNIA DIVISION FD, 2¹¹/P, TAG 153708 PER RSG2/53-56 DOWN 0.5' D_©, Line R/W, Sta. 580+00, per California Division of Hwys. Field Books 253815
Pg. 13 & 252190 Pg. 26 & Hwy. Map 240-D-11, Riv. 7560/53-56 NO TAG DOWN 0.11 SET TAGRCE 26821 00 Co. Survey Files. FO 2"1.P PER RS 60/93-50 SET TAG PCE 26821 CAMPUS SE COR BURNS EKARR TRACT. FOVILP WIRW CO. SURVEYORS PLUG É NAIL PER RS 62/53 O.S. BELOW SURFACE FO. 01 | P. PER PS 64 | 53-56 NO THG DOWN 0.3! SET THG PCE 26821 30 FD. QUIP. TAG 15 3708 7.8 PER RS 62/53-56 22 N 89°25'26 S 3468.24 **T17** PARKWAY 887 RIVERIDGE mFO. 2"1.P PER RS 62/53-56 0 NO TAG, SET TAG RCE 16181 ℀⅀ 8 7AT. 25 S S $\boldsymbol{\sigma}$ M Z روپا 9 S GATEWAY DRIVE 390) 27 333 RKWA SCALE: 1 -300' - FD. 3/d") P. PER MB 38/88 TAG 15 1825 DOWN!O" FD. PER MB 10/7-8 3/4"/.P TAG 15/825 DONN 0.2" NOO°00'14"W NOO°00'14' N89°50'44"W 23 FO 3/11"]. P. PER MD 38/88 NO TAG DOWN 0.1" SET TAG P.C.E. 26821 FD. 3/4"/.)P. TAI RCE 862 PER ئي. 17 يا -FO 3/4"1.P. PER MB 38/88 NO TAG NAIL IN WOOD RUIG DOWN O.T'. SET THE RCE 26821 -FD. 3/11" | P. TAG 862 PER 38/88 UPD. 5 **~**(3) T27 . FD 3/11 / P 20 DEEP PER MD 39/88 FD. 3/111/P TAG RCE 9876 FLUGH, PER RS 62/53-56 N89°50'13"W N.A.P. O.16' NORTH OF LINE 47.74 649. 22 <u>N89°50'09"W</u> AVENUE 657.26 FO. 2"1.P W/BRAGS CAP TAG! 45 3708 PER R/S 62/53-56 **EUCALYPTUS** 679.21 D 2"X 2"STAKE N89°50'09"W FD.3/4"/P.TAG P.CE 862 2650.35 ---PER RS 62/53-56 TAG LS 4343 FLUSH FLUGH PERMOJ8/88 OPO NORTH OF LINE FD. 3/4" I PTAG RCE 9876 FLUGH, OL' SOUTH OF LINE NO REF FO. I''! PW/PLUG RIV CO SURVEYOR DOWN 08' O.OG NORTH OFLINE PER 410 38/88