OWNERS CERTIFICATE

We hereby certify that we are all of and the only parties having any record title interest in the land subdivided as shown on the annexed map and we consent to the preparation and recordation of this Parcel Map.

Rohr Industries Inc., A Delaware Corporation who acquired title as Rohr Aircraft Corporation, a California Corporation

VICE PRESIDENT

By Recretany

NOTARY ACKNOWLEDGEMENT


STATE OF CALIFORNIA 5.5.

On HUGUST 13 1976, before me, the undersigned, a Notary Public in and for said county and state, personally appeared P. E. BRUNTON Known to me to be the

VICE PRESIDENT and R.W. MADSEN known to me to be the ASST. SECRETARY of Rohr Industries Inc., the Corporation that executed the within Instrument, known to me to be the persons who executed the within Instrument on behalf of the corporation therein named, and acknowledged to me that such corporation executed the within Instrument pursuant to its by-laws or a resolution of its board of directors.

WITNESS my hand and official seal My commission expires /1-/7-79

Notary Public in and for said County and State



UTILITIES EASEMENT

The City of Riverside, being the owner of the following described easement, hereby consents to the preparation and recordation of the annexed map: the City of Riverside for a 10' water easement conveyed by quitclaim deed recorded April 2, 1962, as Instrument No. 30056 of Official Records of Riverside County, California.

EVERETT C. ROSS Director of Public Utilities

Dated 8/25/76 By Frene Co. Ross

PARCEL MAP 8091

IN THE CITY OF RIVERSIDE
RIVERSIDE COUNTY, CALIFORNIA
OF A PORTION OF LOT 285 CAMPANZA
SUBDIVISION NO. 1 M.B. 22/81, 82 REC.
OF RIVERSIDE COUNTY, CA.

J. F. DAVIDSON ASSOCIATES

RIVERSIDE, CALIFORNIA

SIGNATURE OMISSIONS

Under the provisions of Section 66436(b)(1) of the Subdivision Map Act, the following signatures have been omitted.

An easement in favor of Southern California Edison Co. for public utility purposes per deed recorded September 7, 1949 in Book 1107 Page 31, Official Records of Riverside County, California.

An easement in favor of Southern California Edison Co. for road purposes per deed recorded September 8, 1949 in Book 1107 Page 203, Official Records of Riverside County California.

An easement in favor of Anza Realty Company for waterlines, sewerlines, drainage ditches per deed recorded June 17, 1952 as Instrument No. 25434, Official Records of Riverside County California.

The City of Riverside for a 10' Sewer Easement conveyed by quitclaim deed recorded April 2, 1962 as Instrument No. 30054 of Official Records of Riverside County, California.

UTILITIES CERTIFICATE

I hereby certify as follows: WATER FACILITIES

All frontage fees and acreage fees have been paid for Parcels No. 1 and Remainder Parcel.

ELECTRIC FACILITIES

No fees or facilities required.

EASEMENTS

All Public Utility easements shown are sufficient for all requirements of Water and Electric Divisions of the Public Utilities Department of the City of Riverside.

EVERETT C. ROSS Director of Public Utilities

Dated: 8/25/74 By Frerett C. Ross

SHEET I OF 3 SHEETS

RECORDER'S CERTIFICATE

Filed this _____ day of _September 19.76, at 3:40 P.M. in Book __ 2.7 of Parcel Maps at Page's 10-12 at the request of the City Engineer W. D. Balogh, County Recorder

- No. 13/093 Fee #9.00

Subdivision Guarantee Safe Co.

CITY ENGINEER'S CERTIFICATE

This map has been examined this 31.51 day of Aux., 1976, for conformance with the requirements of the Subdivision Map Act and Title 18 of the Riverside Municipal Code.

JAMES F. MARTINEK, R.C.E. 8/34
City Engineer

By William P. Gardner, RCE 11405

Tentative Map Approved: July 8, 1976

SURVEYOR'S CERTIFICATE

This map was prepared by me or under my direction and is based upon a field survey in conformance with the requirements of the Subdivision Map Act at the request of Rohr Industries Inc. on May 17 19 76, I hereby certify that it conforms to the approved Tentative Mag and the conditions of approval thereof; that all provisions of applicable state law and local ordinances have been complied with.

James F. Davidson Jr. 4.5. 3018

PARCEL MAP 8091

IN THE CITY OF RIVERSIDE
RIVERSIDE COUNTY, CALIFORNIA
OF A PORTION OF LOT 285 CAMP ANZA
SUBDIVISION NO. 1 M.B. 22/81,82 REC.
OF RIVERSIDE COUNTY, CA.

AUGUST 1976

SCALE: /"= 200"

J. F. DAVIDSON ASSOCIATES

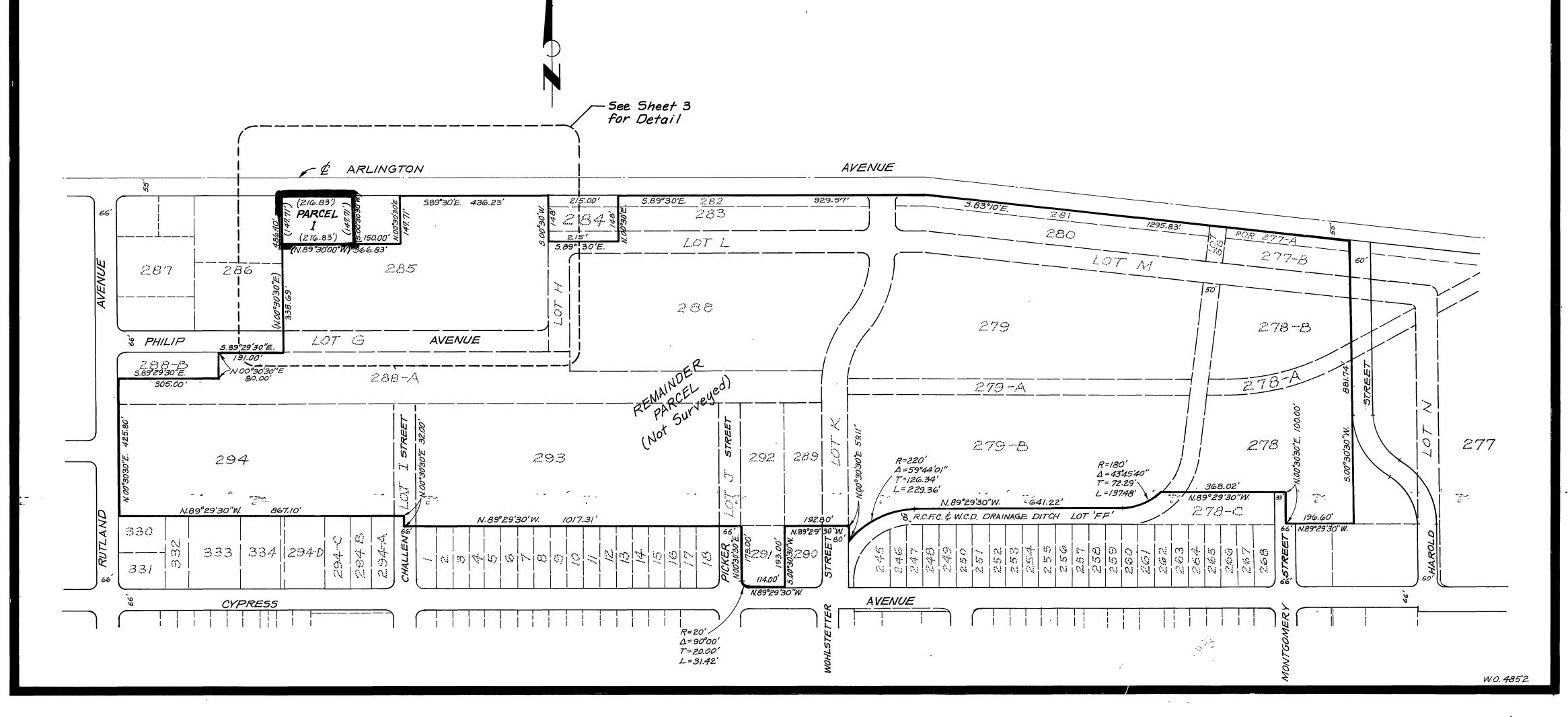
RIVERSIDE, CALIFORNIA

SURVEYORS NOTES:

- I. Bearings are based on the £ of Arlington Ave. as being 5.89°30'E. per Camp Anza Subdivision.

 No. 1 , M.B. 22/81 & 82 , Records of Riverside , Ca.
- 2. Indicates found 34" Iron Pipe Tagged R.C.E.

 862 for property corners per J.F. Davidson
 Associates F.B. 668/2 unless otherwise
 noted.
- 3. ——O Indicates set 3/4" Iron Pipe and plastic plug stamped R.C.E. 862, Flush.
- 4. Dimensions for Remainder Parcel taken or calculated per deed to Rohr Aircraft Corporation dated June 17,1952 recorded in Book 1377 at Page 50 thereof, Instrument No. 25434, O.R., Riv. Co.
- 5. (____) Indicates surveyed dimensions.



SHEET 3 OF 3 SHEETS

IN THE CITY OF RIVERSIDE RIVERSIDE COUNTY, CALIFORNIA

OF A PORTION OF LOT 285 CAMP ANZA SUBDIVISION NO. 1 M.B. 22/81,82 REC. OF RIVERSIDE COUNTY, CA.

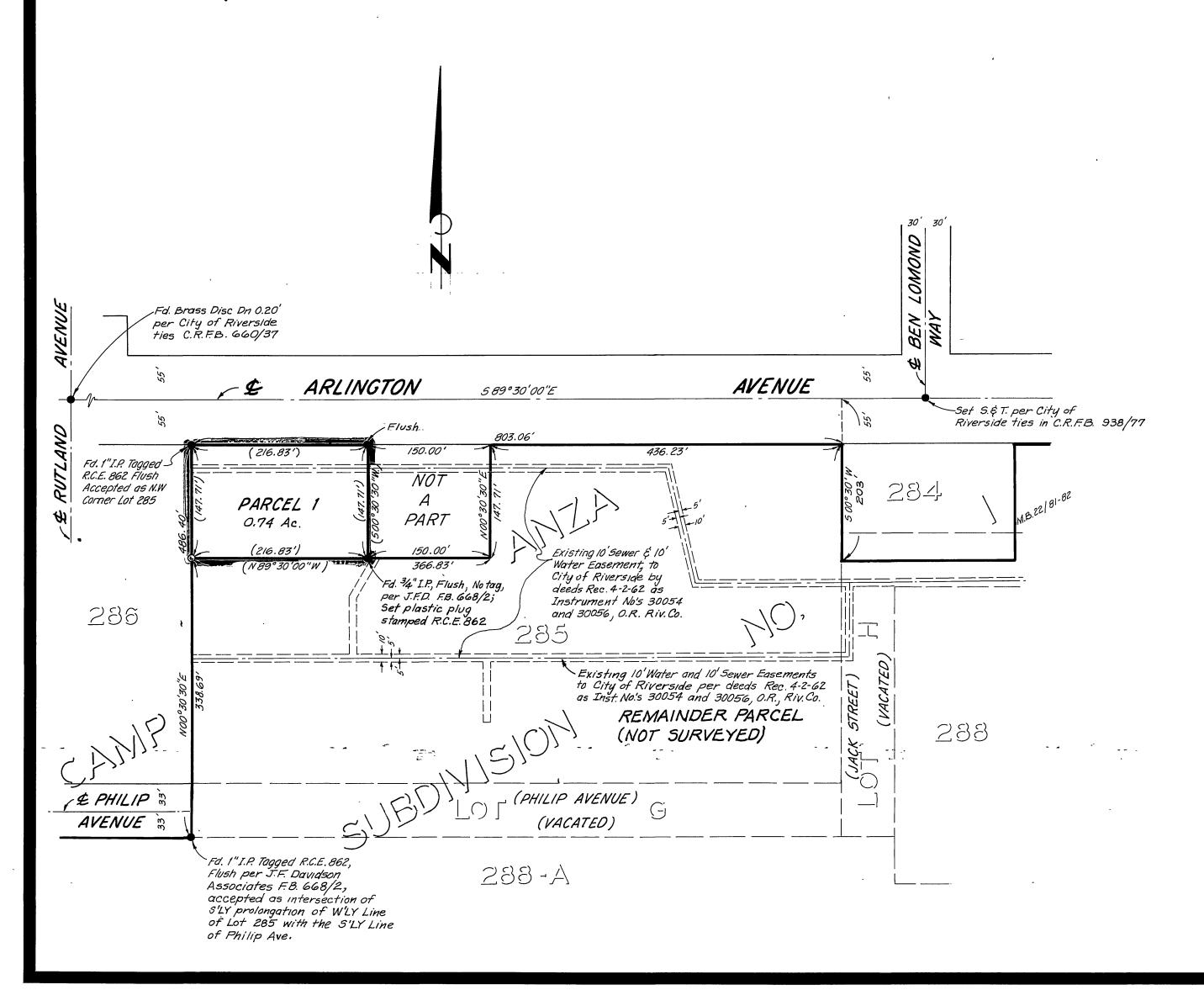
JUNE 1976

J. F. DAVIDSON ASSOCIATES

RIVERSIDE, CALIFORNIA

SURVEYORS NOTES:

- 1. Bearings are based on the & of Arlington Ave. as being 6 89°30'E. per Camp Anza Subdivision No. 1, M.B. 22/81 & 82, Records of Riverside County, Ca
- 2. Indicates found 3/4" Iron Pipe Tagged R.C.E. 862 for property corners per J.F. David-son Associates F.B. 668/2 unless otherwise noted.
- 3. • Indicates set 3/4" Iron Pipe and Plastic plug stamped R.C.E.862, flush.
- SCALE: 1"=100' 4. Dimensions for Remainder Parcel taken or calculated per deed to Rohr Aircraft Corporation dated June 17, 1952 recorded in Book 1377 at Page 50 thereof, Instrument No. 25434. O.R., Riv. Co.
 - 5. (____) Indicates surveyed dimensions.



W.O. 4852

J. Z N