TOTAL NO. PARCELS = 4 TOTAL AREA GROSS = 9.728 ACRES TOTAL AREA NET = 7.404 ACRES

OWNER'S STATEMENT

WE HEREBY STATE THAT WE ARE THE OWNERS OF, OR HAVE SOME RIGHT, TITLE, OR INTEREST IN THE LAND INCLUDED WITHIN THE SUBDIVISION AS SHOWN ON THE ANNEXED MAP; THAT WE ARE THE ONLY PERSONS WHOSE CONSENT IS NECESSARY TO PASS A CLEAR TITLE TO SAID LAND; THAT WE CONSENT TO THE PREPARATION AND RECORDATION OF THIS SUBDIVISION MAP AS SHOWN WITHIN THE DISTINCTIVE BORDER LINE.

WE HEREBY RESERVE LOTS "A" AND "B", INCLUSIVE, EACH INDICATED AS "PRIVATE STREET", FOR PRIVATE USE, FOR THE SOLE BENEFIT OF OURSELVES, OUR SUCCESSORS, ASSIGNEES, PARTIES HOLDING A LEASEHOLD INTEREST IN PROPERTY WITHIN THIS PARCEL MAP AND SUCH LEASEHOLD PARTIES' SUCCESSORS, AGENTS, LICENSEES, INVITEES AND TENANTS.

WE HEREBY DEDICATE TO THE CITY OF RIVERSIDE AS AN EASEMENT FOR PUBLIC USE AND FOR THE CONSTRUCTION AND MAINTENANCE OF PUBLIC SIDEWALK FACILITIES, THE EASEMENT DESIGNATED HEREON AS "PUBLIC SIDEWALK EASEMENT".

WE HEREBY DEDICATE TO THE CITY OF RIVERSIDE AS AN EASEMENT FOR THE CONSTRUCTION AND MAINTENANCE OF ELECTRIC ENERGY DISTRIBUTION AND TELECOMMUNICATION FACILITIES, THE EASEMENTS DESIGNATED HEREON AS "BLANKET P.U.E."

WE HEREBY DEDICATE TO THE CITY OF RIVERSIDE AS AN EASEMENT FOR THE CONSTRUCTION AND MAINTENANCE OF SANITARY SEWER FACILITIES THE EASEMENTS DESIGNATED AS "SEWER EASEMENT"

> COUNTY OF RIVERSIDE, A POLITICAL SUBDIVISION OF THE STATE OF CALIFORNIA

-rad

NAME: ROBERT FIELD TITLE: ASSISTANT COUNTY EXECUTIVE OFFICER/EDA

APPROVED AS TO FORM:

BENEFICIARIES

JPMORGAN CHASE BANK, N.A., A NATIONAL BANKING ASSOCIATION AS BENEFICIARY UNDER A DEED OF TRUST RECORDED MARCH 26, 2013 AS INSTRUMENT NO. 2013-0144081 OF OFFICIAL RECORDS, OF RIVERSIDE COUNTY.

NAME: Authorized Officer TITLE:

CALIFORNIA HOUSING FINANCE AGENCY, A PUBLIC INSTRUMENTALITY AND POLITICAL SUBDIVISION OF THE STATE OF CALIFORNIA AS BENEFICIARY UNDER A DEED OF TRUST RECORDED MARCH 26, 2013 AS INSTRUMENT NO. 2013-0144084 OF OFFICIAL RECORDS, OF RIVERSIDE COUNTY.

May Tronothyl-Su NAME TITLE: Director of Finnacing

NAME: TITLE:

NAME

TITLE:

COUNTY OF RIVERSIDE, A POLITICAL SUBDIVISION OF THE STATE OF CALIFORNIA AS BENEFICIARY UNDER A DEED OF TRUST RECORDED MARCH 26, 2013 AS INSTRUMENT NO. 2013-0144088 OF OFFICIAL RECORDS, OF RIVERSIDE COUNTY.

NAME: ROBERT FIELD

AS TO FORM: APPROVE . County (MAS) TITLE: ASSISTANT COUNTY EXECUTIVE OFFICER /EDA

LEASE HOLDER

S.

 \mathbf{D}

N

w

0

40

RIVERSIDE CEDAR GLEN PARTNERS LP, A CALIFORNIA LIMITED PARTNERSHIP, UNDER GROUND LEASE AGREEMENTS RECORDED MARCH 7, 2013 AS INSTRUMENT NO. 2013-0113054 AND MARCH 11, 2013 AS INSTRUMENT NO. 2013-0117099 BOTH OF OFFICIAL RECORDS, OF RIVERSIDE COUNTY.

> BY: PC RIVERSIDE DEVELOPERS LLC, A CALIFORNIA LIMITED LIABILITY COMPANY, ITS ADMINISTRATIVE GENERAL PARTNER

> > BY: PALM COMMUNITIES, A CALIFORNIA CORPORATION, ITS SOLE MEMBER/MANAGER

lodd A. Deutscher

resident

CHRISTOPHER ALBERTS, P.L.S. 8508 PALM DESERT, CA

SURVEYOR'S STATEMENT

CONFORMANCE WITH THE REQUIREMENTS OF THE SUBDIVISION MAP ACT AND LOCAL ORDINANCE AT THE REQUEST OF SOUTHERN CALIFORNIA DESIGN, LLC., ON SEPTEMBER 2012. I HEREBY STATE THAT THIS PARCEL MAP SUBSTANTIALLY CONFORMS TO THE CONDITIONALLY APPROVED TENTATIVE MAP, IF ANY. I THAT THEY WILL BE SET IN THOSE POSITIONS BEFORE OCTOBER 31, 2014, AND THAT THE MONUMENTS ARE, OR WILL BE, SUFFICIENT TO ENABLE THE SURVEY TO BE RETRACED. THE SURVEY IS TRUE AND COMPLETE AS SHOWN.

CHRISTOPHER L. ALBERTS, L.S. 8508 LIC. EXPIRES 12-31-2014

CITY ENGINEER'S STATEMENT

HEREBY STATE THAT I HAVE EXAMINED THIS MAP, THAT THE SUBDIVISION AS SHOWN HEREON IS BY THE CITY COUNCIL OF THE CITY OF RIVERSIDE ON JUNE 5, 2012 AND ANY APPROVED ALTERATIONS THEREOF; AND ALL PROVISIONS OF THE SUBDIVISION MAP ACT (DIVISION 2 OF TITLE 7 OF THE CALIFORNIA GOVERNMENT CODE) AND TITLE 18 OF THE RIVERSIDE MUNICIPAL CODE APPLICABLE AT THE TIME OF THE APPROVAL HAVE BEEN COMPLIED WITH.

11/1/2013

CITY SURVEYOR'S STATEMENT

HEREBY STATE THAT I HAVE EXAMINED THIS MAP, AND THAT I AM SATISFIED THAT THE MAP IS TECHNICALLY CORRECT, AND THAT ALL MONUMENTS HAVE BEEN SET OR A CASH DEPOSIT SUFFICIENT TO COVER THEIR PLACEMENT HAS BEEN DEPOSITED WITH THE CITY OF RIVERSIDE.

DATE: 11/01/13

CURTIS C. STEPHENS L.S. 7519 CITY SURVEYOR

(un CSt

CITY TREASURER'S CERTIFICATE

I HEREBY CERTIFY THAT ACCORDING TO THE RECORDS OF THIS OFFICE AS OF THIS DATE, THE REAL PROPERTY SHOWN ON THIS MAP IS NOT SUBJECT TO ANY SPECIAL ASSESSMENTS, BONDS, AND/OR LIENS WHICH HAVE NOT BEEN PAID IN FULL EXCEPT FOR THOSE NOTED BELOW. None

THIS CERTIFICATE DOES NOT INCLUDE ANY SPECIAL ASSESSMENTS, THE BONDS OF WHICH HAVE NOT BECOME A LIEN UPON SAID PROPERTY.

DATE: 10/31/2013 BRENT A. MASON

IN THE CITY OF RIVERSIDE, COUNTY OF RIVERSIDE, SHEET 1 OF 5 SHEETS RECORDER'S STATEMENT STATE OF CALIFORNIA FILED THIS 27th DAY OF NOVEMBER 2013. AT 12: SLAM. IN BOOK 236 OF PARCEL MAPS AT PAGES 49-53, AT THE REQUEST BEING A DIVISION OF A PORTION OF LOTS 1 AND 6 OF AMENDED MAP OF F.M. DUNBAR'S SUBDIVISION PER M.B. 5/185 OF THE CITY CLERK OF THE CITY OF RIVERSIDE. RECORDS OF RIVERSIDE COUNTY, CALIFORNIA, HARRISON STREET (VACATED) AND A PORTION OF LOT 39 OF VILLAGE OF ARLINGTON PER M.B. 1/62, RECORDS OF SAN BERNARDINO, ALSO BEING PARCEL 2 AS DESCRIBED ON GRANT DEED RECORDED NO. 2013-0558345 ON MAY 02, 2002 AS INSTRUMENT NO. 2002-232884 OF OFFICIAL RECORDS OF RIVERSIDE COUNTY, CALIFORNIA. IN SECTION 12, T. 3 S., R. 6 W., & IN SECTION 7, T. 3 S., R. 5 W., BOTH S.B.M. LARRY W. WARD. ASSESSOR-COUNTY CLERK-RECORDER DATE OF SURVEY: SEPTEMBER 2012 RBF Usbrer _, DEPUTY SUBDIVISION GUARANTEE BY: . . . CONSULTIN FIRST AMERICAN TITLE COMPANY TAX COLLECTOR'S CERTIFICATE THIS MAP WAS PREPARED BY ME OR UNDER MY DIRECTION AND IS BASED UPON A FIELD SURVEY IN I HEREBY CERTIFY THAT ACCORDING TO THE RECORDS OF THIS OFFICE, AS OF THIS DATE, THERE ARE NO LIENS AGAINST THE PROPERTY SHOWN ON THE WITHIN MAP FOR UNPAID STATE, COUNTY, MUNICIPAL OR LOCAL TAXES OR SPECIAL ASSESSMENTS COLLECTED AS TAXES-NOW A LIEN HEREBY STATE THAT ALL MONUMENTS ARE OF THE CHARACTER AND OCCUPY THE POSITIONS INDICATED, OR OT MOT HET PATROLET, MERCH AND ECHIMATED TO DE DATED: 11-25, 2013. DON KENT, COUNTY TAX COLLECTOR BY: Atal h Rom DEPUTY TAX BOND CERTIFICATE HAS BEEN EXECUTED AND FILED WITH HEREBY CERTIFY THAT A BOND IN THE SUM OF \$_ THE BOARD OF SUPERVISORS OF THE COUNTY OF RIVERSIDE, CALIFORNIA, CONDITIONED UPON THE PAYMENT OF ALL TAXES, STATE, COUNTY, MUNICIPAL, OR LOCAL, AND ALL SPECIAL ASSESSMENTS COLLECTED AS TAXES, WHICH AT THE TIME OF THE FILING OF THIS MAP WITH THE COUNTY RECORDER ARE A LISN AGAINST SAID PROPERTY BUT NOT YET PAYABLE AND SAID BOND HAS BEEN DULY APPROVED BY SAND BOARD OF SUPERVISORS CASH OR SURETY BOND DON KENT COUNTY TAX COLLECTOR SUBSTANTIALLY THE SAME AS IT APPEARS ON THE TENTATIVE MAP OF PARCEL 36442 WHICH WAS APPROVED DEPUTY 2013 THOMAS J. BOYD RCE 36170 CITY ENGINEER CITY CLERK CERTIFICATE im RESOLVED: THAT THIS PARCEL MAP CONSISTING OF 5 SHEETS BE, AND THE SAME IS HEREBY ACCEPTED AS THE FINAL MAP OF PARCEL MAP 36442. THE EASEMENT DESIGNATED AS "PUBLIC SIDEWALK EASEMENT" IS HEREBY ACCEPTED AS AN EASEMENT FOR PUBLIC USE AND FOR THE CONSTRUCTION AND MAINTENANCE OF THE PUBLIC

SIDEWALK FACILITIES.

THE EASEMENTS DESIGNATED AS "BLANKET P.U.E." ARE HEREBY ACCEPTED AS EASEMENTS FOR THE CONSTRUCTION AND MAINTENANCE OF ELECTRIC ENERGY DISTRIBUTION, AND TELECOMMUNICATION FACILITIES.

THE EASEMENTS DESIGNATED AS "SEWER EASEMENT" ARE HEREBY ACCEPTED AS EASEMENTS FOR THE CONSTRUCTION AND MAINTENANCE OF SANITARY SEWER FACILITIES.

THE CITY CLERK IS HEREBY AUTHORIZED AND DIRECTED TO ATTEST SAID MAP BY SIGNING HER NAME THERETO AS CITY CLERK OF THE CITY OF RIVERSIDE, STATE OF CALIFORNIA.

I HEREBY CERTIFY THAT THE FORGOING RESOLUTION WAS ACCEPTED BY THE MAYOR AND COUNCIL OF THE CITY OF RIVERSIDE THIS 197 DAY OF NOVEMber, 2013.

COLLEEN J. NICOL CITY CLERK OF THE CITY OF RIVERSIDE, CALIFORNIA

Exp. 12/31/13 L8. 7519

FINANCE DIRECTOR / TREASURER





OF A PORTION OF LOTS 1 AND 6 OF AMENDED MAP OF F.M. DUNBAR'S SUBDIVISION PER M.B. 5/185. RECORDS OF RIVERSIDE COUNTY, CALIFORNIA, HARRISON STREET (VACATED) AND A PORTION OF LOT 39 OF VILLAGE OF ARLINGTON PER M.B. 1/62, RECORDS OF SAN BERNARDINO, ALSO BEING PARCEL 2 AS DESCRIBED ON GRANT DEED RECORDED ON MAY 02, 2002 AS INSTRUMENT NO. 2002-232884 OF OFFICIAL RECORDS OF RIVERSIDE COUNTY, CALIFORNIA. IN SECTION 12, T. 3 S., R. 6 W., & IN SECTION 7, T. 3 S., R. 5 W., BOTH S.B.M.

IN THE CITY OF RIVERSIDE, COUNTY OF RIVERSIDE,

STATE OF CALIFORNIA

CONSULTIN

CHRISTOPHER ALBERTS, P.L.S. 8508 PALM DESERT, CA

UTILITIES EASEMENT STATEMENT

THE CITY OF RIVERSIDE BEING THE RECORD OWNER OF THE FOLLOWING DESCRIBED EASEMENTS HEREBY CONSENTS TO THE MAKING AND FILING OF THE ANNEXED MAP.

CITY OF RIVERSIDE, SUCCESSOR IN INTEREST TO SOUTHERN SIERRAS POWER COMPANY, HOLDER OF AN EASEMENT OF UNDISCLOSED WIDTH FOR PUBLIC UTILITY PURPOSES RECORDED MARCH 16, 1928 IN BOOK 756 OF DEEDS PAGE 207 ET SEQ., RECORDS OF RIVERSIDE COUNTY.

CITY OF RIVERSIDE, HOLDER OF AN EASEMENT FOR PUBLIC UTILITIES RECORDED DECEMBER 5, 1969 AS INSTRUMENT NO. 125012 OF OFFICIAL RECORDS OF RIVERSIDE COUNTY.

CITY OF RIVERSIDE, HOLDER OF AN EASEMENT FOR ELECTRICAL DISTRIBUTION AND WATERLINE FACILITIES RECORDED AUGUST 06, 1974 AS INSTRUMENT NO. 100405, AND RE-RECORDED SEPTEMBER 20, 1974 AS INSTRUMENT NO. 122132 BOTH OF OFFICIAL RECORDS OF RIVERSIDE COUNTY.

CITY OF RIVERSIDE, HOLDER OF AN EASEMENT FOR WATERLINE FACILITIES AND UNDERGROUND ELECTRIC DISTRIBUTION FACILITIES RECORDED SEPTEMBER 11, 1978 AS INSTRUMENT NO. 191384, AND RE-RECORDED SEPTEMBER 15, 1978 AS INSTRUMENT NO. 195598 BOTH OF OFFICIAL RECORDS OF RIVERSIDE COUNTY.

> STEPHEN H. BADGETT INTERIM PUBLIC UTILITIES GENERAL MANAGER

DATE: 10/28/13

PUBLIC UTILITIES CERTIFICATE

I HEREBY CERTIFY THAT THE SUBDIVIDER NAMED ON THIS MAP HAS DEPOSITED WITH THE CITY OF RIVERSIDE PUBLIC UTILITIES DEPARTMENT SUFFICIENT FUNDS OR MADE THE REQUIRED ARRANGEMENTS AND PROVISIONS FOR THE INSTALLATION OF ELECTRIC FACILITIES NECESSARY TO PROVIDE SERVICE TO ALL PARCELS AS SHOWN ON THIS MAP; PROVISIONS FOR THE INSTALLATION OF WATER FACILITIES HAVE BEEN PROVIDED TO PARCEL 1 ONLY. PARCEL 2 IS CAPABLE OF FURTHER SUBDIVISION AND IS TO REMAIN UNDEVELOPED. ALL PUBLIC UTILITY EASEMENTS SHOWN ARE SUFFICIENT FOR ALL REQUIREMENTS OF THE WATER AND ELECTRIC DIVISIONS OF THE PUBLIC UTILITIES DEPARTMENT OF THE CITY OF RIVERSIDE.

> STEPHEN H. BADGETT INTERIM PUBLIC UTILITIES GENERAL MANAGER

DATE: (0/28/

SIGNATURE CHISSIONS:

PURSUANT TO SECTION 66436 OF THE SUBDIVISION MAP ACT, THE SIGNATURES OF THE FOLLOWING EASEMENT HOLDERS HAVE BEEN OMITTED SINCE THEIR INTEREST CANNOT RIPEN INTO A FEE:

PACIFIC TELEPHONE AND TELEGRAPH COMPANY, HOLDER OF AN EASEMENT FOR UNDERGROUND TELEPHONE. TELEGRAPH, AND COMMUNICATION SYSTEMS, RECORDED AUGUST 21, 1978 AS INSTRUMENT NO. 176255 AND 176256 OF OFFICIAL RECORDS OF RIVERSIDE COUNTY.

CITY OF RIVERSIDE, HOLDER OF AN EASEMENT FOR TELEPHONE AND TELEGRAPH COMMUNICATION FACILTIES RECORDED AUGUST 6, 1974 AS INSTRUMENT NO. 100405, AND RE-RECORDED SEPTEMBER 20, 1974 AS INSTRUMENT NO. 122132, BOTH OF OFFICIAL RECORDS OF RIVERSIDE COUNTY.

RIVERSIDE CEDAR GLEN PARTNERS LP, HOLDER OF EASEMENTS FOR TEMPORARY RIGHT OF ENTRY AND LANDSCAPE PURPOSES, RECORDED MARCH 7, 2013 AS INSTRUMENT NO. 2013-0113054 OF OFFICIAL RECORDS OF RIVERSIDE COUNTY.

RIVERSIDE CEDAR GLEN PARTNERS LP, HOLDER OF EASEMENTS FOR EMERGENCY ACCESS, FIRE TURNAROUND EMERGENCY ACCESS, WATER BASIN AND DRAINAGE, LANDSCAPE PURPOSES, TEMPORARY RIGHT OF ENTRY AS DISCLOSED BY A GROUND LEASE AGREEMENT AND GRANT OF EASEMENTS, RECORDED MARCH 11, 2013 AS INSTRUMENT NO. 2013-0117099 OF OFFICIAL RECORDS OF RIVERSIDE COUNTY.

SOILS REPORT

CALIFORNIA, SECTION 17953.

NOTARY ACKNOWLEDGEMENT STATE OF CALIFORNIA COUNTY OF Orange

WITNESS MY HAND

Suran 6. Color SIGNATURE

NOTARY PUBLIC, STATE MY PRINCIPAL PLACE OF MY COMMISSION EXPIRES

NOTARY ACKNOWLEDGEMENT STATE OF CALIFORNIA)SS. COUNTY OF LOS ANALIS

ON THIS 9th DAY OF September, 2013 BEFORE NE, Shani Searcy, NOTARY PUBLIC, PERSONALLY APPEARED BAYMOND JUNIOP, WHO PROVED TO ME ON THE BASIS OF SATISFACTORY EVIDENCE TO BE THE PERSON(2) WHOSE NAME (2) IS/ARE SUBSCRIBED TO THE WITHIN INSTRUMENT AND ACKNOWLEDGED TO ME THAT HE/SHE/THEY EXECUTED THE SAME IN HIS/HER/THEIR AUTHORIZED CAPACITY (LES) AND THAT BY HIS/HER/THEIR SIGNATURE (8) ON THE INSTRUMENT THE PERSON (8), OR THE ENTITY UPON BEHALF OF WHICH THE PERSON(S' ACTED, EXECUTED THE INSTRUMENT.

I CERTIFY UNDER PENALTY OF PERJURY UNDER THE LAWS OF THE STATE OF CALIFORNIA THAT THE FOREGOING PARAGRAPH IS TRUE AND CORRECT.

WITNESS MY HAND

U PRINT NAME SIGNATURE NOTARY PUBLIC, STATE OF CALIFORNIA, COMMISSION NO.: 1921597 MY COMMISSION EXPIRES 01-16-2015

NOTARY ACKNOWLEDGEMENT STATE OF CALIFORNIA JSS.

ON THIS 13 DAY OF SECTION 2013 BEFORE NE, CHAVATINE L. C. NOTARY PUBLIC, PERSONALLY APPEARED TIME THEY HELL, WHO PROVED TO NE ON THE BASIS OF SATISFACTORY EVIDENCE TO BE THE PERSON(8) WHOSE NAME (8) IS ANE SUBSCRIBED TO THE WITHIN INSTRUMENT AND ACKNOWLEDGED TO ME THAT HE/SHE/THEY EXECUTED THE SAME IN HIS/HER/THETR AUTHORIZED CAPACITY(IES) AND THAT BY HIS/HER/THETR SIGNATURE(S) ON THE INSTRUMENT THE PERSON(S), OR THE ENTITY UPON BEHALF OF WHICH THE PERSON(S) ACTED, EXECUTED THE INSTRUMENT.

I CERTIFY UNDER PENALTY OF PERJURY UNDER THE LAWS OF THE STATE OF CALIFORNIA THAT THE FOREGOING PARAGRAPH IS TRUE AND CORRECT.

WITNESS WY HAND rach. Caldwell PRINT NAME SIGNATURE

Z $\boldsymbol{\omega}$ N S 0 -On O

T

CIT

SHEET 2 OF 5 SHEETS

RBF DATE OF SURVEY: SEPTEMBER 2012

A PRELIMINARY SOILS REPORT WAS PREPARED FOR THIS SUBDIVISION BY SOILS SOUTHWEST, INC ON NOVEMBER 19, 2010 AS REQUIRED BY THE HEALTH AND SAFETY CODE OF THE STATE OF

ON THIS 22 DAY OF Anoust , 2013 BEFORE NE, SUSON E. Delevis, NOTARY PUBLIC, PERSONALLY APPEARED THE A. DEWISCH ST. , WHO PROVED TO ME ON THE BASIS OF SATISFACTORY EVIDENCE TO BE THE PERSON(#) WHOSE NAME (#) IS/ARE SUBSCRIBED TO THE WITHIN INSTRUMENT AND ACKNOWLEDGED TO ME THAT HE/SHE/THEY EXECUTED THE SAME IN HIS/HER/THEIR AUTHORIZED CAPACITY (125) AND THAT BY HIS/HER/THEIR SIGNATURE (27) ON THE INSTRUMENT THE PERSON (27), OR THE ENTITY UPON BEHALF OF WHICH THE PERSON (27) ACTED, EXECUTED THE INSTRUMENT.

I CERTIFY UNDER PENALTY OF PERJURY UNDER THE LAWS OF THE STATE OF CALIFORNIA THAT THE FOREGOING PARAGRAPH IS TRUE AND CORRECT.

the state	Susan F	E. Roberts
OF CALIFORNIA	PRINT NAME	2019488
BUSINESS IS I	COMISSION NO.	COUNTY.



Shani Searc

COUNTY

NOTARY PUBLIC, STATE OF CALIFORNIA, COMMISSION NO.: NY PRINCIPAL PLACE OF BUSINESS IS IN SACRAADERS MY COMMISSION EXPIRES 10/31/15

NOTARY ACKNOWLEDGEMENT STATE OF CALIFORNIA COUNTY OF EWENSIAC

ON THIS 9th DAY OF DETERMINE, 2013 BEFORE ME, CONDICE E. ETTER, NOTARY PUBLIC, PERSONALLY APPEARED POLICY FILL , WHO PROVED TO ME ON THE BASIS OF _, WHO PROVED TO ME ON THE BASIS OF SATISFACTORY EVIDENCE TO BE THE PERSON(8) WHOSE NAME (9) IS/ARE SUBSCRIBED TO THE WITHIN INSTRUMENT AND ACKNOWLEDGED TO ME THAT HE/SHE/THEY EXECUTED THE SAME IN HIS/HER/THEIR AUTHORIZED CAPACITY (165) AND THAT BY HIS/HER/THEIR SIGNATURE (S) ON THE INSTRUMENT THE PERSON(S), OR THE ENTITY UPON BEHALF OF WHICH THE PERSON(S) ACTED, EXECUTED THE INSTRUMENT.

I CERTIFY UNDER PENALTY OF PERJURY UNDER THE LAWS OF THE STATE OF CALIFORNIA THAT THE FOREGOING PARAGRAPH IS TRUE AND CORRECT.

WITNESS MY HAND Candin 1501

Candult Ella	1	Candice	E. Etter
SIGNATURE		PRINT NAME	
NOTARY PUBLIC, STATE	OF CALIFORNIA	COMMISSION NO .:	1930598
NY COMMISSION EXPIRE	5 6-22014		

NOTARY ACKNOWLEDGEMENT STATE OF CALIFORNIA COUNTY OF

_ DAY OF ____ _, 20__ BEFORE ME,__ NOTARY PUBLIC, ON THIS WHO PROVED TO ME ON THE BASIS OF PERSONALLY APPEARED SATISFACTORY EVIDENCE TO BE THE PERSON(S) WHOSE NAME(S) IS/ARE SUBSCRIBED TO THE WITHIN INSTRUMENT AND ACKNOWLEDGED TO ME THAT HE/SHE/THEY EXECUTED THE SAME IN HIS/HER/THEIR AUTHORIZED CAPACITY(IES) AND THAT BY HIS/HER/THEIR SIGNATURE(S) ON THE INSTRUMENT THE PERSON(S), OR THE ENTITY UPON BEHALF OF WHICH THE PERSON(S) ACTED, EXECUTED THE INSTRUMENT.

I CERTIFY UNDER PENALTY OF PERJURY UNDER THE LAWS OF THE STATE OF CALIFORNIA THAT THE FOREGOING PARAGRAPH IS TRUE AND CORRECT. WITNESS MY HAND


PRINT NAME SIGNATURE NOTARY PUBLIC, STATE OF CALIFORNIA, COMMISSION NO .: _______ NY PRINCIPAL PLACE OF BUSINESS IS IN ______ COUNTY. NY COMMISSION EXPIRES .

NOTARY ACKNOWLEDGEMENT STATE OF CALIFORNIA COUNTY OF

_____ BEFORE ME,______ WHO PROVED TO ME ON THE BASIS OF ON THIS ____ DAY OF ____ PERSONALLY APPEARED _____ SATISFACTORY EVIDENCE TO BE THE PERSON(S) WHOSE NAME(S) IS/ARE SUBSCRIBED TO THE WITHIN INSTRUMENT AND ACKNOWLEDGED TO ME THAT HE/SHE/THEY EXECUTED THE SAME IN HIS/HER/THEIR AUTHORIZED CAPACITY(IES) AND THAT BY HIS/HER/THEIR SIGNATURE(S) ON THE INSTRUMENT THE PERSON(S), OR THE ENTITY UPON BEHALF OF WHICH THE PERSON(S) ACTED, EXECUTED THE INSTRUMENT.

I CERTIFY UNDER PENALTY OF PERJURY UNDER THE LAWS OF THE STATE OF CALIFORNIA THAT THE FOREGOING PARAGRAPH IS TRUE AND CORRECT. WITNESS MY HAND

PRINT NAME SIGNATURE NOTARY PUBLIC, STATE OF CALIFORNIA, COMMISSION NO.: NY PRINCIPAL PLACE OF BUSINESS IS IN _____ COUNTY. MY COMMISSION EXPIRES



FOUND MONUMENT DESCRIPTIONS

- INDICATES FOUND CORS CONTROL STATION.
- INDICATES SET 1" IRON PIPE WITH TAG STAMPED "LS 8508", FLUSH, UNLESS OTHERWISE NOTED. 0
- INDICATES FOUND MONUMENT AS DESCRIBED BELOW.
- FD COPPER CLAD ILLEG, FLUSH, ACCEPTED AS CENTERLINE BC ON
- REYNOLDS RD. PER RIVERSIDE COUNTY SURVEYOR MAP 2-F-5.
- FD COPPER CLAD STAMPED "EC", FLUSH, ACCEPTED AS CENTERLINE EC ON REYNOLDS RD. PER RIVERSIDE COUNTY SURVEYOR MAP 2-F-5
- FD 1" IP W/TAG ILLEG, DN 0.6', ACCEPTED AS 3 CENTERLINE INTERSECTION OF GARFIELD ST. & HARRISON ST. PER RSB 21/23.
- FD COPPER CLAD ILLEG, DN 0.3', ACCEPTED AS THE 4 CENTERLINE INTERSECTION OF HARRISON ST. & COUNTY FARM RD. PER RIVERSIDE COUNTY FIELD BOOK 2182/1
- SFN. ESTABLISHED PI FROM CITY OF RIVERSIDE TIES NO. NO. 4264. SET SPIKE AND WASHER STAMPED "LS 8508", FLUSH.
- SFN, ESTABLISHED CENTERLINE INTERSECTION OF 6 HARRISON ST. & MAGNOLIA AVE. FROM CITY OF RIVERSIDE TIES NO. 4263. SET SPIKE AND WASHER STAMPED "LS 8505", FLUSH.
- FD 1" IP W/TAG STAMPED "COUNTY SURVEYOR" UP 0.1', 7 PER R4, ACCEPTED AS THE ANGLE POINT IN THE SOUTH LINE OF LOT 6.
- FD 1" IP OPEN, DOWN 0.2', ACCEPTED AS POINT ON THE SOUTH LINE OF LOT 6 PER PMB R4. SET "LS 8508" TAG.
- FD COPPER CLAD ILLEG, FLUSH, ACCEPTED AS THE CENTERLINE INTERSECTION OF REYNOLDS DR. & COUNTY FARM RD. PER RIVERSIDE COUNTY FIELD BOOK 2182/1.

	DATA TABLE							
NO	BEARING/DELTA	LENGTH	RECORD	RECORD				
$\frac{\sim}{1}$	N75°26'04"E	2.06'	(1.46'R2)					
2	N27°54'51"W	12.47'	(12.64'R2)					
3	N62"07'56"E	49.99'	(50.57'R2)					
4	N37°29'17"W	18.51'	(18.14'R2)					
5	N00°56'07"E	80.00'	(80.00'R2)	(80.04'R6				
6	N89°03'24"W	55.00'						
7	N00°56'07"E	152.36'						
8	N00°56'07"E	40.00'						

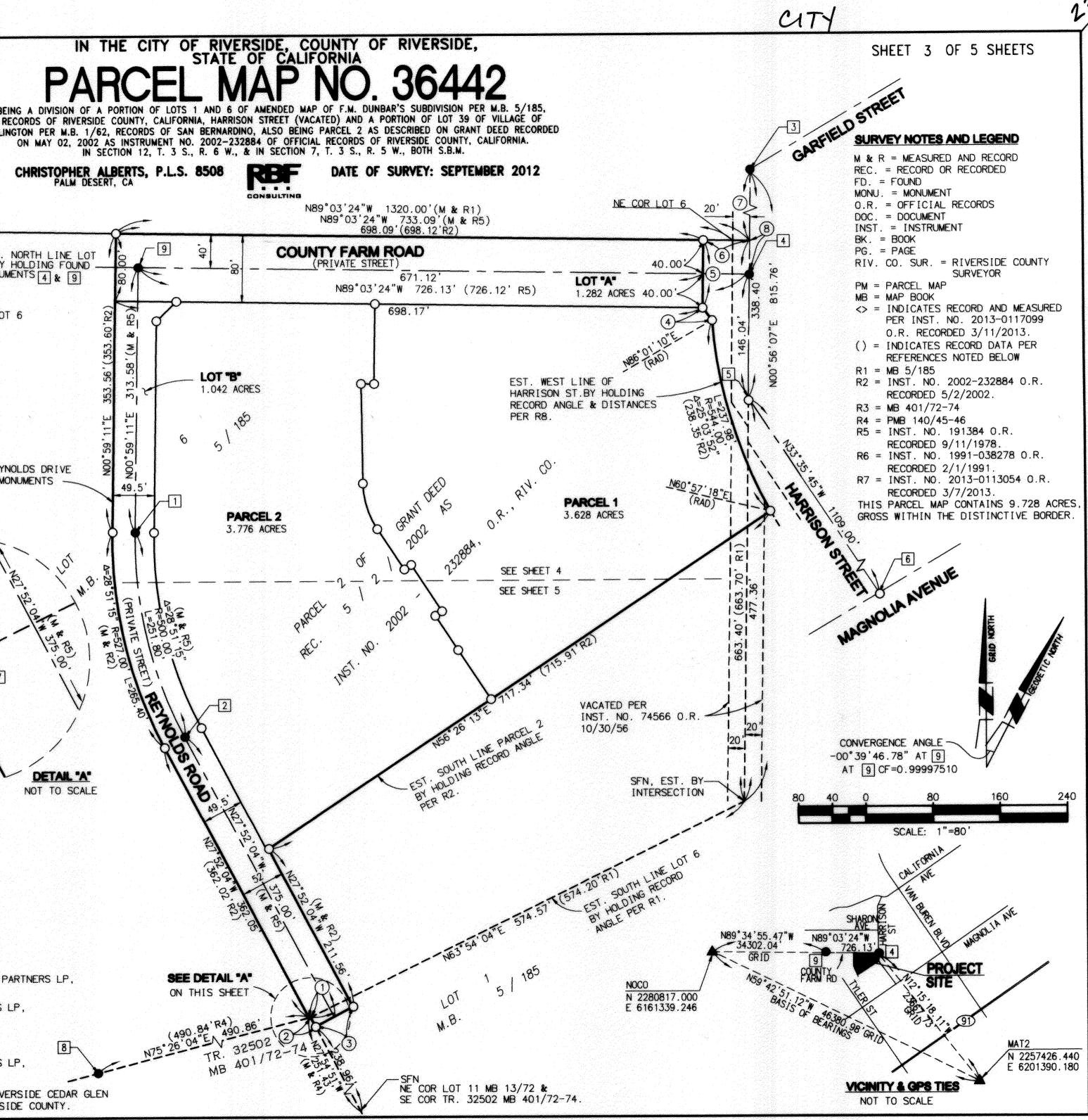
BASIS OF BEARINGS

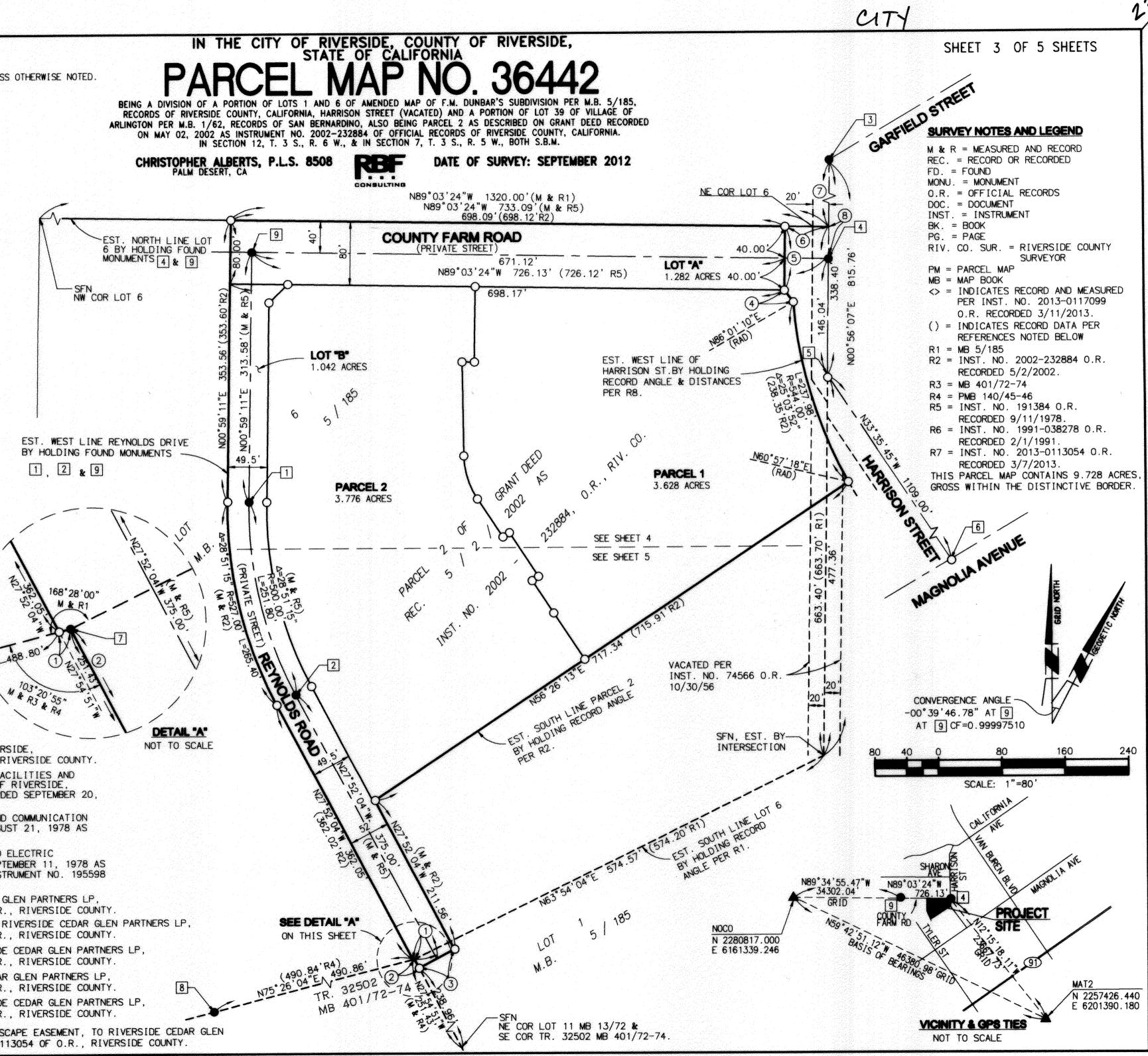
THE BASIS OF BEARINGS FOR THIS SURVEY IS THE CALIFORNIA COORDINATE SYSTEM ZONE 6, NAD83 (EPOCH 2009.00) AS DETERMINED LOCALLY BY A LINE BETWEEN CONTINUOUS OPERATING REFERENCE STATIONS (CORS) NOCO AND MAT2 BEING N59"42'51.12"W AS DERIVED FROM GEODETIC VALUES PUBLISHED BY THE CALIFORNIA SPATIAL REFERENCE CENTER (CSRS).

ALL DISTANCES SHOWN ARE GROUND UNLESS OTHERWISE SPECIFIED. EASEMENT NOTES

SEE SHEETS 4 AND 5 FOR EASEMENT LOCATIONS.

- (I) INDICATES EXISTING EASEMENTS.
- (1) INDICATES THE CENTERLINE OF AN UNDISCLOSED WIDTH EASEMENT FOR PUBLIC UTILITY PURPOSES TO THE CITY OF RIVERSIDE, SUCCESSOR IN INTEREST TO SOUTHERN SIERRAS POWER COMPANY, RECORDED MARCH 16, 1928, IN BOOK 7560F DEEDS, PAGE 207, ET SEQ., RECORDS OF RIVERSIDE COUNTY.
- (2) INDICATES AN EASEMENT FOR PUBLIC UTILITIES TO THE CITY OF RIVERSIDE, RECORDED DECEMBER 05, 1969, AS INSTRUMENT NO. 125012 OF O.R., RIVERSIDE COUNTY.
- (3) INDICATES AN EASEMENT FOR ELECTRICAL DISTRIBUTION, WATERLINE FACILITIES AND TELEPHONE AND TELEGRAPH COMMUNICATION FACILITIES TO THE CITY OF RIVERSIDE, RECORDED AUGUST 6, 1974 AS INSTRUMENT NO. 100405, AND RE-RECORDED SEPTEMBER 20, 1974 AS INSTRUMENT NO. 122132 BOTH OF O.R., RIVERSIDE COUNTY.
- (4) INDICATES AN EASEMENT FOR UNDERGROUND TELEPHONE, TELEGRAPH, AND COMMUNICATION SYSTEMS TO PACIFIC TELEPHONE & TELEGRAPH COMPANY, RECORDED AUGUST 21, 1978 AS INSTRUMENT NOS. 176255/176256 BOTH OF O.R., RIVERSIDE COUNTY.
- (5) INDICATES AN EASEMENT FOR WATERLINE FACILITIES AND UNDERGROUND ELECTRIC DISTRIBUTION FACILITIES TO THE CITY OF RIVERSIDE, RECORDED SEPTEMBER 11, 1978 AS INSTRUMENT NO. 191384 AND RE-RECORDED SEPTEMBER 15, 1978 AS INSTRUMENT NO. 195598 BOTH OF O.R., RIVERSIDE COUNTY.
- (6) INDICATES AN EASEMENT FOR EMERGENCY ACCESS TO RIVERSIDE CEDAR GLEN PARTNERS LP, RECORDED MARCH 11, 2013, AS INSTRUMENT NO. 2013-0117099 OF O.R., RIVERSIDE COUNTY.
- (7) INDICATES AN EASEMENT FOR FIRE TURNAROUND EMERGENCY ACCESS TO RIVERSIDE CEDAR GLEN PARTNERS LP, RECORDED MARCH 11, 2013, AS INSTRUMENT NO. 2013-0117099 OF O.R., RIVERSIDE COUNTY.
- (8) INDICATES AN EASEMENT FOR WATER BASIN AND DRAINAGE TO RIVERSIDE CEDAR GLEN PARTNERS LP, RECORDED MARCH 11, 2013, AS INSTRUMENT NO. 2013-0117099 OF O.R., RIVERSIDE COUNTY.
- (9) INDICATES AN EASEMENT FOR LANDSCAPE PURPOSES TO RIVERSIDE CEDAR GLEN PARTNERS LP, RECORDED MARCH 11, 2013, AS INSTRUMENT NO. 2013-0117099 OF O.R., RIVERSIDE COUNTY.
- (10) INDICATES AN EASEMENT FOR TEMPORARY RIGHT OF ENTRY TO RIVERSIDE CEDAR GLEN PARTNERS LP, RECORDED MARCH 11, 2013, AS INSTRUMENT NO. 2013-0117099 OF O.R., RIVERSIDE COUNTY.
- (1) INDICATES AN EASEMENT FOR TEMPORARY RIGHT OF ENTRY AND A LANDSCAPE EASEMENT, TO RIVERSIDE CEDAR GLEN PARTNERS LP, RECORDED MARCH 7, 2013, AS INSTRUMENT NO. 2013-0113054 OF O.R., RIVERSIDE COUNTY.

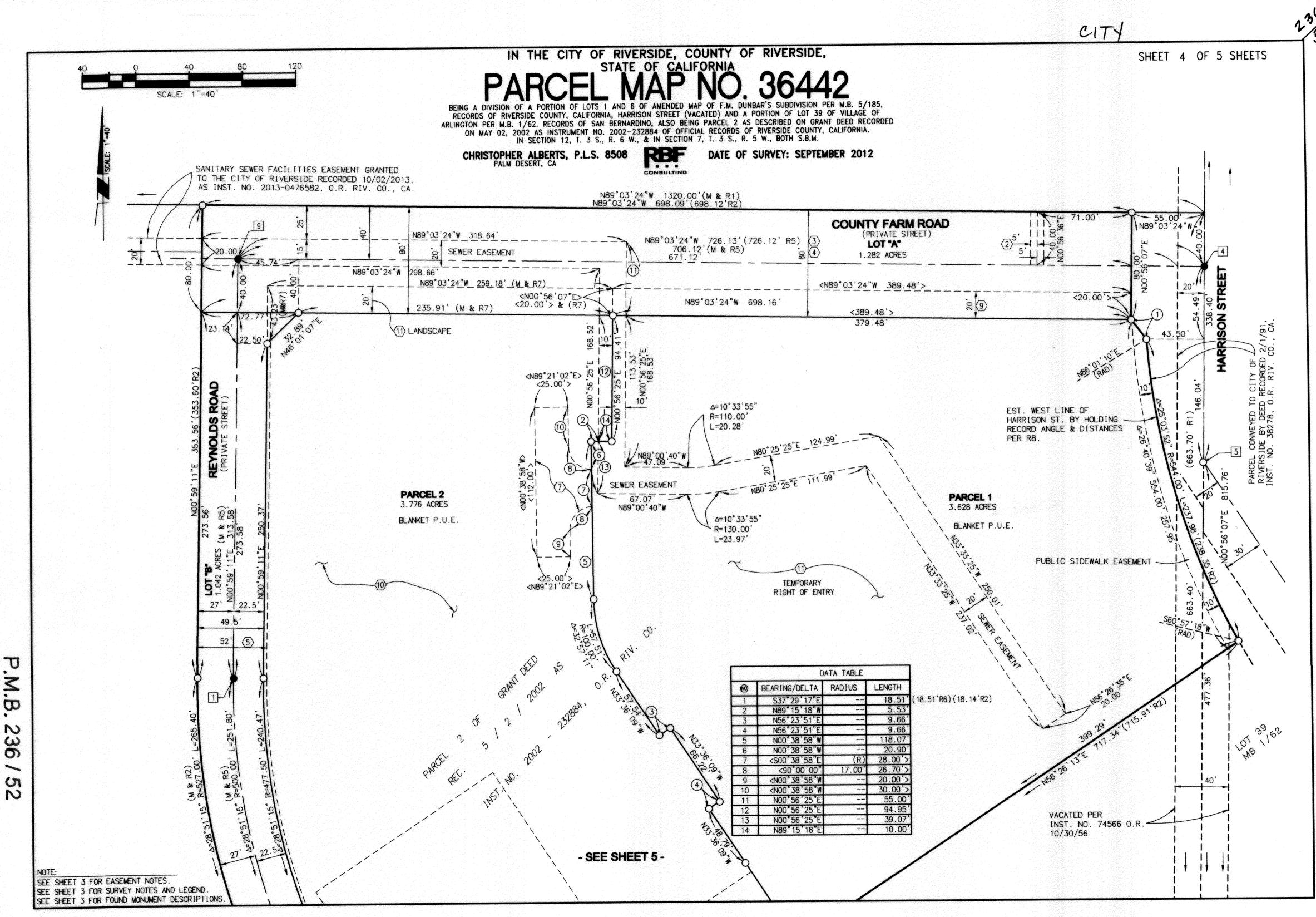




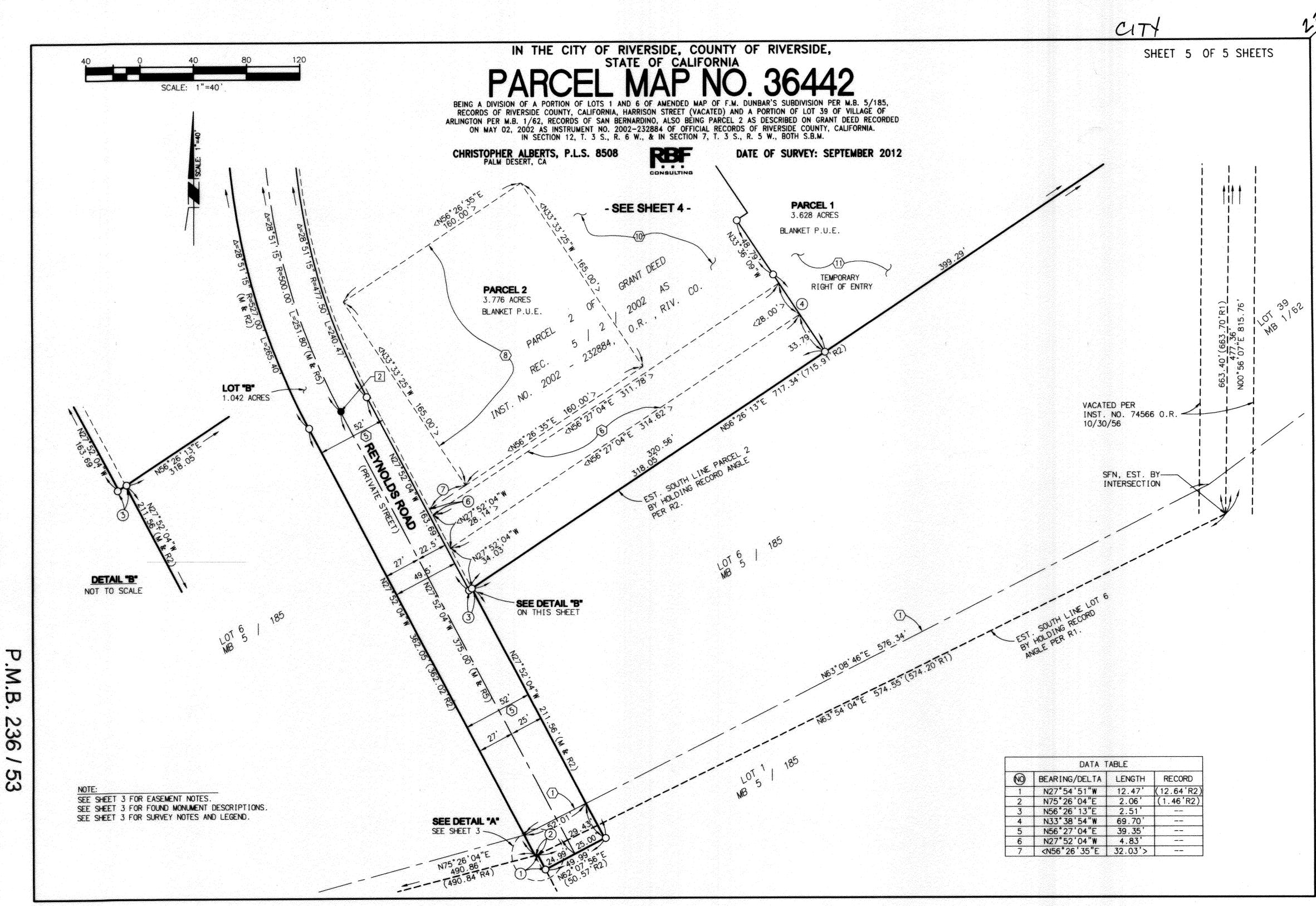
Z \Box N $\boldsymbol{\omega}$ 0 Cn

U





P.M.B. 236 / 52





P.M.B. 236 / 53