

# PARCEL MAP Nº 20000

IN THE CITY OF RIVERSIDE COUNTY OF RIVERSIDE, STATE OF CALIFORNIA

BEING A SUBDIVISION OF PARCEL 2 OF PARCEL MAP Nº 15406 ON FILE IN BOOK 80 OF PARCEL MAPS; PAGES 6 AND 7 RECORDS OF RIVERSIDE COUNTY, STATE OF CALIFORNIA.

> A.J. KOLTAVARY / CIVIL ENGINEER NEWPORT BEACH, CA.

MARCH, 1984

, 1984, AT 3:00 D.M. IN BOOK 122 PARCEL MAPS AT PAGE 73+74 AT THE REQUEST OF THE CITY CLERK. WILLIAM E. CONERLY COUNTY RECORDER FEE 8.00 NO. 15345 SBON GTER: CAL. LAND TITL

FILED FOR RECORD THIS 16th DAY OF

RECORDER'S CERTIFICATE

JULY

SHEET | OF 2 SHEETS

## OWNER'S CERTIFICATE

WE HEREBY CERTIFY THAT WE ARE ALL AND THE ONLY PARTIES HAVING ANY RECORD TITLE INTEREST ON THE LAND SUBDIVIDED AS SHOWN ON THE ANNEXED MAP AND WE CONSENT TO THE PREPARATION AND RECORD-ATION OF THIS PARCEL MAP; AS SHOWN WITHIN THE DISTINCTIVE BOR-DERLINE, AND WE FURTHER DEDICATE FOR CONSTRUCTION AND MAINTEN-ANCE OF ELECTRICAL DISTRIBUTION FACILITIES THE AREA DESIGNATED AS "5.01 X 11./8'"

GEORGE R. SMITH AND FLORENCE SMITH, CO-TRUSTEES OF THE SMITH FAMILY TRUST UNDER DECLARATION OF TRUST DATED FEBRUARY 18, 1982.

P.R. Aneller BY: Florence Smith

NOTARY ACKNOWLEDGEMENTS

STATE OF CALIFORNIA SS COUNTY OF LOS ANGELES

ON THIS June day of June, 1984, BEFORE ME, and C. Dayman, A NOTARY PUBLIC IN AND FOR SAID STATE, PERSONALLY APREARED GEORGE R. SMITH AND FLORENCE SMITH, PERSON-NALLY KNOWN TO ME TO BE THE PERSONS DESCRIBED IN, AND WHOSE NAMES ARE SUBSCRIBED TO THE WITHIN INSTRUMENT AND ACKNOWLEDGED TO ME THAT THEY EXECUTED THE SAME.

MY COMMISSION EXPIRES Dugust 4, 1986.

WITNESS MY HAND AND OFFICIAL SEAL.




## CITY CLERK'S CERTIFICATE

RESOLVED: THAT THIS MAP CONSISTING OF TWO (2) SHEETS BE AND THE SAME IS HEREBY ACCEPTED AS THE FINAL MAP OF PARCEL MAP NO. 20,000

## ENGINEER'S CERTIFICATE

THIS MAP WAS PREPARED BY ME OR UNDER MY DIRECTION AND IS COMPILED FROM RECORD DATA IN CONFORMANCE WITH THE REQUIREMENTS OF THE SUB-DIVISION MAP ACT AND LOCAL ORDINANCE AT THE REQUEST OF GEORGE R. SMITH AND FLORENCE SMITH, MARCH 6, 1984. I HEREBY STATE THAT THIS PARCEL MAP SUBSTANTIALLY CONFORMS TO THE APPROVED OR CONDITIONALLY APPROVED TENTATIVE MAP, IF ANY.

DATED: JUNE 6, 1984



CITY ENGINEER'S CERTIFICATE

THIS MAP CONFORMS WITH THE REQUIREMENTS OF THE SUBDIVISION MAP ACT AND TITLE 18 OF THE RIVERSIDE MUNICIPAL CODE.

ROPERT C. WALES, R.C.E. 18793 CÍTY ENGINEER CITY OF RIVERSIDE

TENTATIVE MAP APPROVED: MARCH 22, 1984


SIGNATURE OMISSIONS

IN ACCORDANCE WITH THE PROVISIONS OF SECTION 66436(C) (1) OF THE SUBDIVISION MAP ACT, THE FOLLOWING SIGNATURES HAVE BEEN OMITTED:

CARL KARCHER ENTERPRISES, INC., HOLDER OF AN EASEMENT FOR 1. INGRESS AND EGRESS AND INCIDENTAL PURPOSES AS PROVIDED IN INSTRUMENT RECORDED MARCH 10. 1977 AS INSTRUMENT NO. 39785, OFFICIAL RECORDS, RIVERSIDE CO., CA.

AND THE EASEMENTS ARE HEREBY ACCEPTED AS PUBLIC EASEMENTS AND THE CITY CLERK IS HEREBY AUTHORIZED AND DIRECTED TO ATTEST SAID MAP BY SIGNING HER NAME THERETO AS CITY CLERK OF THE CITY OF RIVERSIDE, STATE OF CALIFORNIA, AND AFFIX THE OFFICIAL SEAL OF SAID CITY THERE-ΤΟ.

I HEREBY CERTIFY THAT THE FOREGOING RESOLUTION WAS ACCEPTED BY THE MAYOR AND COUNCIL OF THE CITY OF RIVERSIDE THIS 10th DAY OF



ALICE A. HARE CITY CLERK OF THE CITY OF RIVERSIDE

BY: Glice A. Here

## UTILITIES CERTIFICATE

I HEREBY CERTIFY AS FOLLOWS:

#### WATER FACILITIES

NO WATER FEES COLLECTED FOR PARCEL #1. WATER CONNECTION CHARGES AND BACKUP FACILITY CAPACITY CHARGE HAVE BEEN PAID FOR PARCEL #2.

#### ELECTRIC FACILITIES

THE SUBDIVIDER HAS NOT INSTALLED ELECTRIC FACILITIES, HAS NOT DEPOSITED FEES NOR MADE ARRANGEMENTS AND PROVISIONS FOR INSTAL-LATION OF ELECTRIC FACILITIES NECESSARY TO PROVIDE ELECTRIC SER-VICE TO PARCELS #1 AND #2.

#### EASEMENTS

ALL PUBLIC UTILITY EASEMENTS SHOWN ARE SUFFICIENT FOR ALL REQUIRE-MENTS OF WATER AND ELECTRIC DIVISION OF THE DEPARTMENT OF PUBLIC UILITIES OF THE CITY OF RIVERSIDE.

> FRED KRAY DIRECTOR OF PUBLIC UTILITIES

DATED: JULY 1984

BY: Ful Kray

#### UTILITIES EASEMENT CERTIFICATE

THE CITY OF RIVERSIDE, BEING THE OWNER OF THE FOLLOWING DESCRIBED EASEMENTS. DOE'S HEREBY CONSENT TO THE MAKING AND FILING OF THE ANNEXED MAP:

- 1. AN EASEMENT FOR ELECTRICAL DISTRIBUTION FACILITIES AND INCIDENTAL PURPOSES, PER INSTRUMENT RECORDED OCTOBER 14, 1983, INST. NO. 213738, O.R., RIVERSIDE COUNTY, CA.
- 2. 12'X 90' P.U.E. AS DEDICATED ON PARCEL MAP 15406, P.M.B. 80, PAGES 6 AND 7, RIVERSIDE COUNTY RECORDS.
- 3. 15' WATERLINE EASEMENT RECORDED MAY 4, 1973 AS INST.NO. 58113 AND 58114, O.R., RIVERSIDE COUNTY, CA.
- 4. 10' WATERLINE EASEMENT RECORDED AS INST. NO. 142140 DATED \_\_\_\_\_, RIVERSIDE COUNTY, CA., G-20-84 DATED \_\_\_\_\_, 19 84 FRED

FRED KRAY DIRECTOR OF PUBLIC UTILITIES BY Find Kray BS

## TAX COLLECTOR

I HEREBY CERTIFY THAT ACCORDING TO THE RECORDS OF THIS OFFICE AS OF THIS DATE, THERE ARE NO LIENS AGAINST THE REAL PROPERTY SHOWN ON THE AMENDED MAP FOR UNPAID STATE, COUNTY, MUNICIPAL OR LOCAL TAXES OR SPECIAL ASSESSMENTS COLLECTED AS TAXES, EX-CEPT TAXES AND SPECIAL ASSESSMENTS COLLECTED AS TAXES THAT ARE NOW, A LIEN BUT ARE NOT YET PAYABLE, WHICH ARE ESTIMATED TO BE \$ 1,000. 00

DATED Que 28, 19 84 R. WAYNE WATTS

COUNTY TAX COLLECTOR

BY Maria K. Torred

#### TAX BOND

I HEREBY CERTIFY THAT A BOND IN THE SUM OF \$ 1,000.00 HAS BEEN EXECUTED AND FILED WITH THE BOARD OF SUPERVISORS OF THE COUNTY OF RIVERSIDE, CALIFORNIA, CONDITIONED UPON THE PAYMENT OF ALL TAXES, STATE, COUNTY, MUNICIPAL OR LOCAL AND ALL SPECIAL ASSESS-MENTS COLLECTED AS TAXES WHICH AT THE TIME OF FILING OF THIS MAP WITH THE COUNTY RECORDER ARE A LIEN AGAINST SAID PROPERTY BUT NOT YET PAYABLE AND SAID BOND HAS BEEN DULY APPROVED BY SAID BOARD OF SUPERVISORS.



## CITY TREASURER

I HEREBY CERTIFY THAT ACCORDING TO THE RECORDS OF THIS OFFICE AS OF THIS OFFICE AS OF THIS DATE, THE REAL PROPERTY SHOWN ON THIS MAP IS NOT SUBJECT TO ANY SPECIAL ASSESSMENTS, BONDS AND/ OR LIENS WHICH HAVE NOT BEEN PAID IN FULL. THIS CERTIFICATE DOES NOT INCLUDE ANY SPECIAL ASSESSMENTS, THE BONDS OF WHICH HAVE NOT BECOME A LIEN UPON SAID PROPERTY.

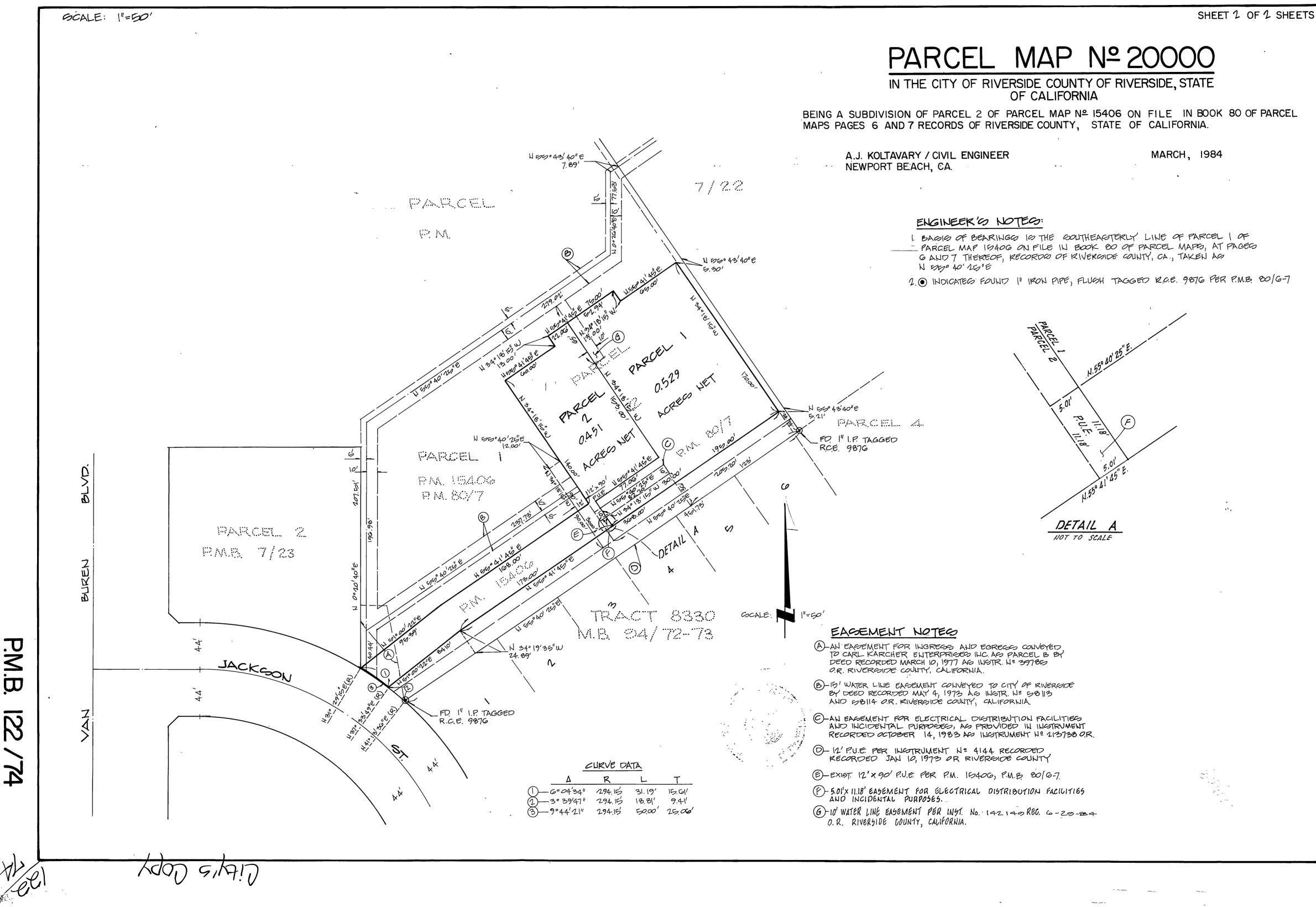
DATED June 28, 19 84 H.E. BREWER CITY TREASURER

## BY H.E. Breme

### POTENTIAL LIQUEFACTION

ALL OR A PORTION OF THE PROPERTY INCLUDED WITHIN THIS MAP HAS BEEN IDENTIFIED BY THE CITY OF RIVERSIDE SEISMIC SAFETY ELEMENT OF THE GENERAL PLAN AS BEING POTENTIALLY SUBJECT TO LIQUEFACTION SHOULD GROUND SHAKING OCCUR. TO LIMIT THE POSSIBILITY OF STRUC-TURAL DAMAGE OR FAILURE IN SUCH AN EVENT A GEOLOGIC INVESTIGATION ACCEPTABLE TO THE CITY BUILDING OFFICIAL MAY BE REQUIRED AS A PREREQUISITE TO ISSUANCE OF BUILDING PERMITS





R

4





